## 1 Chapter 4: Land Degradation

- 2
- 3 Coordinating Lead Authors: Humberto Barbosa (Brazil), Lennart Olsson (Sweden)

4 Lead Authors: Yasmin Abdel Aziz (Egypt), Suruchi Bhadwal (India), Annette Cowie (Australia),

- 5 Kenel Delusca (Haiti), Dulce Flores-Renteria (Mexico), Kathleen Hermans (Germany), Esteban
- 6 Jobbagy (Argentina), Werner Kurz (Canada), Diqiang Li (China), Igor Savin (Russian Federation),
- 7 Denis Sonwa, (Cameroon), Lindsay Stringer (United Kingdom)
- 8 **Contributing Authors**: Timothy Crews (United States of America), Martin Dallimer (United 9 Kingdom), Eamon Haughey (Ireland), Richard Houghton (United States of America), Jan Petzold 10 (Germany), Louis Verchot (Colombia), Katharine Vincent (South Africa), Woo-Kyun Lee (Korea)
- 11 **Review Editors**: Jose Manuel Moreno (Spain), Carolina Vera (Argentina)
- 12 **Chapter Scientist**: Aliyu Salisu Barau (Nigeria)
- 13 **Date of Draft**: 08/06/2018

14

1

## 2 Table of Contents

3	Chapter 4:	Land Degradation	4-1
4	4.1 Ex	cecutive summary	4-4
5	4.2 In	troduction	4-5
6	4.3 La	and degradation in previous IPCC reports	4-6
7	4.3.1	Definitions of land degradation and land management	4-6
8	4.3.2	Sustainable land and forest management:	4-8
9	4.3.3	The human dimension of land and forest degradation	4-10
10	4.4 La	and degradation in the context of climate change	4-11
11	4.4.1	Processes of land degradation	4-11
12	4.4.2	Drivers of land degradation	4-18
13	4.4.3	Attribution in the case of land degradation	4-19
14	4.4.4	Approaches to assessing land degradation	4-22
15	4.5 St	atus and trends of land conditions	4-26
16	4.5.1	Land	4-26
17	4.5.2	Forests	4-28
18	4.6 Pr	ojections of land degradation in a changing climate	4-30
19	4.6.1	Direct impacts on land degradation	4-30
20	4.6.2	Indirect impacts on land degradation	4-32
21	4.7 In	pacts of bioenergy provision on land degradation	4-32
22	4.7.1	Provision of bioenergy and negative emission technologies (NETs)	4-32
23	4.7.2	Reducing deforestation and forest degradation	4-33
24	4.8 In	pacts of land degradation on climate systems	4-33
25	4.8.1	Impacts on net CO <sub>2</sub> emissions	4-33
26	4.8.2	Impacts on non-CO <sub>2</sub> greenhouse gases	4-34
27	4.8.3	Albedo-related impacts	4-34
28	4.8.4	Other biophysical impacts	4-35
29	4.8.5	Integrating multiple global impacts	4-35
30	4.9 In	pacts of climate-related land degradation on people and nature	4-35
31	4.9.1	Poverty, livelihood and vulnerability impacts of climate related land d	egradation4-35
32	4.9.2	Food Security	4-37
33	4.9.3	Impacts of climate related land degradation on migration	4-38
34	4.9.4	Impacts of climate related land degradation on conflict	4-39
35	4.9.5	Impacts of climate related land degradation on cultural practices	4-39
36	4.9.6	Impacts of climate related land degradation on nature	4-40

4.10 Add	dressing/targeting land degradation in the context of climate change	4-41
4.10.1	Actions on the ground to address land degradation	4-41
4.10.2	Higher-level responses to land degradation	4-42
4.10.3	Contributions of land restoration and rehabilitation to mitigation of clima	te change4-42
4.10.4	Resilience and tipping points	4-42
4.10.5	Barriers to implementation and "limits to adaptation"	4-45
4.11 Hot	tspots and case-studies	4-45
4.11.1 and miti	The role of urban green infrastructure in land degradation, climate cha	0 1
0.		l aspects, etc.
4.11.3	Case study showing the patchiness of LD	4-49
4.11.4	Perennial Grains and Soil Organic Carbon	4-49
4.11.5 mitigatio	Reversing LD, examples of large scale restoration of degraded lands (a on) (China, South Korea)	I
4.11.6	Degradation of tropical peat soils	4-53
4.11.7	Increasing frequencies and intensities of woodlands forest fires	4-55
4.11.8	Hurricane induced land degradation	4-56
4.11.9	Saltwater intrusion	4-57
4.11.10	Biochar	4-60
4.11.11 islands	Avoiding coastal degradation induced by maladaptation to sea-level	
4.12 Kno	owledge gaps and key uncertainties	4-63
4.13 Ref	ferences	4-63
	4.10.1 4.10.2 4.10.3 4.10.4 4.10.5 4.11 Ho 4.11.1 and miti 4.11.2 ecology (mitigat 4.11.3 4.11.4 4.11.5 mitigati 4.11.6 4.11.7 4.11.8 4.11.9 4.11.10 4.11.11 islands 4.12 Kn	<ul> <li>4.10.1 Actions on the ground to address land degradation</li> <li>4.10.2 Higher-level responses to land degradation</li> <li>4.10.3 Contributions of land restoration and rehabilitation to mitigation of clima</li> <li>4.10.4 Resilience and tipping points</li> <li>4.10.5 Barriers to implementation and "limits to adaptation"</li> <li>4.10.5 Barriers to implementation and "limits to adaptation"</li> <li>4.11 Hotspots and case-studies</li> <li>4.11.1 The role of urban green infrastructure in land degradation, climate cha and mitigation</li> <li>4.11.2 Approaches to agricultural intensification (Sustainable/ecological intens ecology) and the implications for LD, food security, livelihoods, socio-cultura (mitigation and adaptation)</li> <li>4.11.3 Case study showing the patchiness of LD.</li> <li>4.11.4 Perennial Grains and Soil Organic Carbon</li> <li>4.11.5 Reversing LD, examples of large scale restoration of degraded lands (mitigation) (China, South Korea).</li> <li>4.11.6 Degradation of tropical peat soils</li> <li>4.11.7 Increasing frequencies and intensities of woodlands forest fires</li> <li>4.11.8 Hurricane induced land degradation</li> <li>4.11.10 Biochar</li> <li>4.11.11 Avoiding coastal degradation induced by maladaptation to sea-level islands</li> <li>4.12 Knowledge gaps and key uncertainties</li> </ul>

27

### 1 **4.1 Executive summary**

#### 2 What is the problem?

3 **Climate change exacerbates many land degradation processes** (4.4.1, 4.4.2, Table 4.1) (*high confidence*). In particular, the following climate change induced processes are projected to increase the risk of land degradation (there is much evidence that these changes have already started to take effect):

- Intensification of hydrological cycle leads to more intensive rainfall which increases the risk of
   soil erosion (*high confidence*) PRECIP
- Increasing fire frequency resulting from heatwaves and reduction in rainfall drives land degradation of forest ecosystems (*high confidence*) TEMP & PRECIP
- Shifting vegetation patterns leads to land degradation in rapidly warming regions, such as the
   Arctic and sub-Arctic regions (*medium confidence*) TEMP & PRECIP
- In coastal regions, land degradation increases due to the combination of sea level rise and increasing wave actions. Particularly an increase of the most severe hurricanes will cause much damage (*high confidence*), but highly site specific. SLR & WIND
- Land degradation as a result of permafrost melting (*high confidence*) TEMP

Observed land degradation outcomes, however, are mediated by land use and land management
 which makes projections of future land degradation trends challenging (4.4.3) (high confidence)

18 Unless land management is improved, trends and projections of climate induced land degradation

19 will seriously threaten livelihoods and ecosystem services in some biomes/anthromes (4.5, 4.6)

- (*medium confidence*). But the complex web of causality between climate change and many other local,
   regional and global trends and changes makes attribution difficult.
- Particularly illustrate how land degradation threatens human values and livelihoods in particular geographic settings (the analysis is in progress)
- Land degradation in most biomes/anthromes is highly site specific and varies with differences in
   socio-economic conditions and land management (4.9) (high confidence)
- The following land management practices have been particularly successful in avoiding and preventing climate induced land degradation (still in progress)
- Future approaches with a potential to address both climate change and land degradation
   globally include the deployment of biochar as a soil additive, shifting from annual to perennial
   grain crops (in progress)

#### 31 What are the potential solutions?

Sustainable Land Management (SLM) can reduce the risk of land degradation while simultaneously contributing to mitigation of climate change through carbon sequestration (Section 4.9). Proven methods exist for avoiding, reducing, and reversing land degradation while providing economic and social benefits to land managers (*high confidence*).

- 36 What needs to be done?
- 37 Deployment, adoption, and maintenance of methods for SLM have been slow and needs further
- 38 **attention and resources** (*high confidence*). Particularly the social and economic conditions, including
- 39 gender and other equity concerns, must be addressed in order to make full use of the potential of SLM
- 40 for realising the synergies between improving land productivity and mitigating climate change.
- 41

## 42 A range of legal and regulatory, economic and financial (4.10.1, 4.10.2, 4.10.5), social and cultural

43 measures (4.8.1) can be used to create an enabling environment that equips land users and other

- 1 stakeholders to better manage land degradation and climate change impacts. Several options offer
- 2 the possibility to deliver co-benefits in terms of mitigation and adaptation (4.10.1), and wider co-
- 3 benefits such as biodiversity, health and well-being (4.10.2, 4.10.3) (*high confidence*).
- 4 Particular measures have proven effective in different contexts. (the analysis is in progress)
- 5 What can we do next?
- 6 Avoiding, reducing, and reversing land degradation is urgent for ensuring food security and
- 7 **improving human wellbeing**. Early actions will generate both site specific and immediate benefits to
- 8 affected communities as well as global benefits in terms of climate change adaptation and mitigation in
- 9 the medium and long term (*high confidence*).
- 10 Note: we plan to use a 7x6 matrix of biomes (i.e. biophysical categories) and anthromes (i.e. land use
- 11 intensity categories) as an implicit representation of spatial distribution. We intend to use the Land
- 12 Degradation Neutrality (LDN) concepts as an organising principle (where applicable): avoid, reduce,
- 13 *and reverse land degradation.*
- 14

## 15 **4.2 Introduction**

16 Land degradation has accompanied humanity since time immemorial but has accelerated since the 17 transition from hunters and gatherers to farmers some 10,000 years ago. This change of livelihoods, the 18 Neolithic revolution, has even been proposed as the onset of Anthropocene (Lewis and Maslin 2015). 19 There is evidence that the levels of greenhouse gases (carbon dioxide and methane) of the atmosphere 20 started to increase already 8000 to 5000 years ago as a result of expanding agriculture and clearing of 21 forests (Garcin et al. 2018; Ruddiman 2003). While the development of agriculture (cropping and 22 animal husbandry) underpinned the development of civilisations, political institutions, and prosperity, 23 farming practices led to conversion of forests and grasslands to farmland, and the heavy reliance on 24 domesticated annual grasses for our food production meant that soils started to deteriorate through 25 seasonal mechanical disturbances (Crews 2017). In a long historical perspective, say millennia, most 26 scientists would agree that our planet has been subject to extensive and severe land degradation, mainly 27 as a result of agriculture and forestry, even if detailed evidence are scattered (Dupouey et al. 2002; Xinying et al. 2012; Kates et al. 1990). In a shorter time perspective, say decades, science has been able 28 29 to more accurately detect and describe significant changes of the face of the Earth. In terms of climate 30 change, since 1850, about 35% of the human caused emissions of  $CO_2$  to the atmosphere comes from 31 land use change (Foley et al. 2005) and nearly 40% of Earth's land area has been converted to 32 agriculture (Foley et al. 2011).

Not all human impacts on land are considered degradation, according to the definition of land degradation used in this report; some impacts are positive, although degradation and its management are the focus of this chapter. We also acknowledge that human use of land and ecosystems provides essential goods and services for society (Foley et al. 2005). Land use is a socio-economic process which moves land from a natural to a used state, but how the land is used determines whether the land use is

- 38 sustainable or will lead to degradation over time.
- 39 Land degradation was long subject to a polarised scientific debate between disciplines and perspectives
- 40 in which social scientists often perceived that natural scientists exaggerated land degradation as a global
- 41 problem (Blaikie and Brookfield 1987; Forsyth 1996; Lukas 2014; Zimmerer 1993). The elusiveness
- 42 of the concept in combination with the difficulties of measuring and monitoring land degradation at
- 43 global and regional scales by extrapolation and aggregation of empirical studies at local scales, such as
- the Global Assessment of Soil Degradation database (GLASOD) (Sonneveld and Dent 2009)
   contributed to conflicting views. The conflicting views were not confined to science only but also

1 caused tension between the scientific understanding of land degradation and policy (Andersson et al. 2 2011; Behnke and Mortimore 2016; Grainger 2009; Toulmin and Brock 2016). Another weakness of 3 many land degradation studies is the exclusion of the views and experiences of the land users, whether 4 farmers or forest dependent communities (Blaikie and Brookfield 1987; Fairhead and Scoones 2005; 5 Warren 2002; Andersson et al. 2011). There are three important reasons for including the land users' 6 views and experiences in assessing land degradation: because of the complexity of land degradation 7 processes, measurements become more realistic; the assessment becomes more integrated and hence 8 relevant for the land users, this also includes the perception of potential links to climate change;

- 9 assessments that include the users' views increases the chances of implementing any measures 10 (Stocking and Murnaghan 2001).
- 11
- 12
- Calls for integrating policies of land degradation with those of climate change and biodiversity were 13 made in 2005 (Gisladottir and Stocking 2005), but realised more than 10 years later.
- 14

#### 15 **4.3** Land degradation in previous IPCC reports

16 Several previous IPCC assessment reports include brief discussion of land degradation. In AR5 WGIII 17 land degradation is one factor contributing to uncertainties of the mitigation potential of land-based 18 ecosystems, particularly in terms of fluxes of soil carbon (Smith et al., 2014, p. 817). In AR5 WGI, soil 19 carbon is discussed comprehensively but not in the context of land degradation, except forest 20 degradation (Ciais et al. 2013) and permafrost degradation (Vaughan et al. 2013). Climate change 21 impacts are discussed comprehensively in AR5 WGII, but land degradation is not prominent. Land use 22 and land cover changes are treated comprehensively in terms of effects on the terrestrial carbon stocks 23 and flows (Settele et al. 2015) but links to land degradation are to a large extent missing. Land 24 degradation was discussed in relation to human security as one factor which in combination with 25 extreme weather events has been proposed to be contributing to human migration (Adger et al. 2014), 26 an issue discussed more comprehensively in this chapter (4.9.3,4.9.4). Neither drivers nor processes of 27 degradation by which land-based carbon is released to the atmosphere and/or the long-term reduction 28 in the capacity of the land to remove atmospheric carbon and to store this in biomass and soil carbon, 29 has been discussed comprehensively in previous IPCC reports.

30 The Special report on land use, land use change and forestry (Watson et al. 2000) focused on the role 31 of the biosphere in the global cycles of greenhouse gases (GHG). Land degradation is not addressed in 32 a comprehensive way. Soil erosion is discussed as a possible mechanism for reducing the loss of 33 terrestrial carbon. The possible impacts of climate change on land productivity and degradation is not 34 discussed comprehensively. Much of the report is about how to account for sources and sinks of 35 terrestrial carbon under the Kyoto Protocol.

36 The SREX report (IPCC 2012) did not provide a definition of land degradation. Nevertheless, it has 37 addressed different aspects related to some types of land degradation in the context of weather and 38 climate extreme events. From this perspective, it provided key information on both observed and 39 projected changes in weather and climate (extremes) events that are relevant to extreme impacts on 40 socio-economic systems and on the physical components of the environment, notably on permafrost in 41 mountainous areas and coastal zones for different geographic regions, but little explicit links to land 42 degradation. The report also presented the concept of sustainable land management as an effective risk 43 reduction tool.

#### 4.3.1 Definitions of land degradation and land management 44

45 In this report, land degradation is defined as a *negative trend* (or persistent decline) in land condition 46 resulting in long term reduction or loss of the biological productivity of land, its ecological complexity,

- and/or its human values, caused by direct and/or indirect human-induced processes, including climate
   change.
- 3 The SRCCL definition is derived from IPCC AR5 definition of desertification:

"Land degradation in arid, semi-arid, and dry sub-humid areas resulting from various factors, including climatic variations and human activities. Land degradation in arid, semi-arid, and dry sub-humid areas is a reduction or loss of the biological or economic productivity and complexity of rainfed cropland, irrigated cropland, or range, pasture, forest, and woodlands resulting from land uses or from a process or combination of processes, including processes arising from human activities and habitation patterns, such as (1) soil erosion caused by wind and/or water; (2) deterioration of the physical, chemical, biological, or economic properties of soil; and (3) long-term loss of natural vegetation" (IPCC WGII 2014; UNCCD 1994, Article 1).

- 2014; UNCCD 1994, Article 1).
  The SRCCL definition is not intended to replace this more detailed definition, but rather to provide an operational definition, that emphasises the relationship between land degradation and climate, for use
- 14 in this report.

4

5

6 7

8

9

10

In the SRCCL definition, changes in land condition resulting solely from natural processes (such as 15 16 earthquakes and volcanic eruptions) are not considered land degradation. Climate variability exacerbated by human induced climate change can contribute to land degradation. The definition 17 18 recognises the reality that land use decisions are likely to result in trade-offs between time, space, 19 ecosystem services, and stakeholder groups. The interpretation of a negative trend in land condition is 20 somewhat subjective, especially where trade-offs between ecological complexity and human values 21 occur. The use of "and/or" specifies that *either* loss of biological productivity, or ecological complexity, 22 or human values can constitute degradation, and any one of these changes need not be considered 23 degradation. Thus, a land transformation that reduces ecological complexity and enhances sustainable 24 food production need not be classed as degradation. Different stakeholder groups with different 25 worldviews are likely to value ecosystem services differently.

26 Land degradation is defined differently in the IPBES Land Degradation and Restoration Assessment 27 (LDRA) as "the many human-caused processes that drive the decline or loss in biodiversity, ecosystem 28 functions or ecosystem services in any terrestrial and associated aquatic ecosystems". The IPBES 29 Thematic Report on Land Degradation (IPBES LDRA) defines degraded land as: "the state of land 30 which results from the persistent decline or loss of biodiversity and ecosystem functions and services 31 that cannot fully recover unaided within decadal time scales" (IPBES 2018). The IPBES LDRA adds 32 further that "Degraded land takes many forms: in some cases, all biodiversity, ecosystem functions and 33 services are adversely affected; in others, only some aspects are negatively affected while others have 34 been increased." Thus, compared to the SRCCL definition, the IPBES LDRA focuses on processes of 35 land degradation, and emphasises biodiversity impacts, while the SRCCL definition focuses on productivity outcomes and implications for human wellbeing. The IPBES LDRA definition (SPM1 and 36 37 SPM10) appears to convey that all land altered by human management, compared with its natural 38 condition, is considered degraded. The SRCCL, in contrast, views land to be degraded only if its 39 productive potential is diminished. Furthermore, the baseline for SRCCL is not the "pristine state" but 40 rather the condition at the start of the assessment, as it refers only to the trend during the period of 41 interest. The LDRA discusses alternative baselines, but generally favours the natural state.

42 To clarify the scope of this chapter it is important to define land itself. The SRCCL defines land as "the 43 terrestrial system that comprises the natural resources (soil, near surface air, vegetation and other biota, 44 and water), the ecological processes, topography, and human settlements and infrastructure that operate

45 within that system (adapted from (FAO 2007; UNCCD 1994). Sustainable land management is defined

- 46 as "the use of land resources, including soils, water, animals and plants, to meet changing human needs,
- 47 while simultaneously ensuring the long-term productive potential of these resources and the

1 maintenance of their environmental functions" (Adapted from WOCAT). Achieving the objective of 2 ensuring long-term productive potential will require implementation of adaptive management and 3 "triple loop learning", that seeks to learn from experience, modifying management and adjusting 4 accordingly, as new knowledge emerges and impacts are monitored.

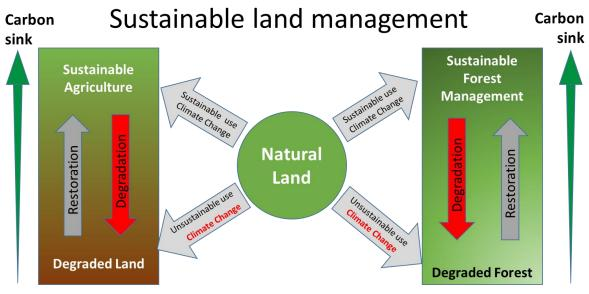
5 **4.3.2** Sustainable land and forest management

6 The SRCCL definitions of land and land degradation are intended to apply equally to forests as well as

7 non-forested land. Nevertheless, explicit definitions for forest degradation and sustainable forest

8 management are provided, to highlight the specific issues relevant to forest management. A conceptual

9 illustration of sustainable land and forest management is shown in Figure 4.1.



# Unsustainable land management

10

11 Figure 4.1 Land-use moves land from a natural to a used state – but how the land is managed determines 12 sustainable or degraded outcomes. The types and intensity of human land use and climate change impacts 13 on natural lands affect their carbon stocks and their ability to operate as carbon sinks. In agricultural 14 lands, degradation typically results in reductions of soil organic carbon stocks, which also adversely affects 15 land productivity and carbon sinks. In forest land, reduction in biomass carbon stocks alone is not an 16 indication of a reduction in carbon sinks. Sustainably managed forest landscapes can have a lower biomass 17 carbon density but can contribute stronger carbon sinks then natural forests. To assess the net impact on 18 the atmosphere, the contributions of products removed from agricultural and forest lands as carbon stores 19 (e.g. long-lived wood products in buildings) and to substitute other emissions-intensive products (e.g. 20 though bioenergy use) also need to be evaluated. Climate change impacts can enhance carbon sinks (e.g. 21 through longer growing seasons or higher atmospheric CO<sub>2</sub> concentrations) or have strong adverse effects

22 on productivity through prolonged droughts, extreme events, fires and other disturbances.

Initial attempts to define forest degradation have taken an approach analogue to those used to define

24 land degradation, that is forest degradation is defined as a reduction in the productive capacity of forests,

25 (e.g., IPCC 2013). However, the difficulties in measuring and operationally implementing this

definition have been recognised (IPCC 2013) and have resulted in attempts to develop alternate

definitions (e.g. (Penman et al. 2003)). More recent definitions focus on reductions in canopy cover or

28 carbon stocks (IPBES 2018), both indicators that remote sensing or other forest inventory methods can

29 measure more easily than reductions in productive capacity. However, the causes of reductions in 30 canopy cover or carbon stocks can be many, including natural disturbances (fires, and insects), direct 1 human activities (harvest, forest management) and indirect human impacts (such as climate change)

and these may not reduce long-term forest productivity. In many boreal and some temperate forests natural disturbances are common, and consequently these disturbance-adapted forest types are comprised of a mosaic of stands of different ages and stages of stand recovery following natural disturbances.

6 Defining forest degradation as a reduction in productivity, carbon stocks or canopy cover also requires 7 that a baseline is established against which this reduction is assessed. In forest types with rare stand-8 replacing disturbances, the concept of "intact" or "primary" forest has been used to define a baseline 9 (Potapov et al. 2008; Bernier et al. 2017). Forest types with frequent stand-replacing disturbances such 10 as wildfires or with natural disturbances that reduce carbon stocks such as some insect outbreaks, 11 experience over time a natural range in variability of carbon stocks or canopy density making it more 12 difficult to define the appropriate baseline carbon density or canopy cover to assess degradation. In 13 these systems, forest degradation cannot be defined at the stand level, but requires a landscape-level assessment that takes into consideration the stand age-class distribution of the landscape, which reflects 14 15 disturbance regimes over past decades (Wagner 1978).

- 16 Stand-level degradation can occur in all forest types when selective logging (high-grading) removes 17 valuable large-diameter trees, leaving behind damaged, diseased or otherwise less productive trees and 18 conditions that reduce not only carbon stocks but also adversely affect subsequent forest recovery 19 (Belair and Ducay 2018: Nuland 1002)
- 19 (Belair and Ducey 2018; Nyland 1992).

20 The term forest degradation is typically used to describe activities with undesirable outcomes, including 21 losses in productive capacity, losses in biodiversity, losses in the ability to provide goods and services, 22 and other losses (Barlow et al. 2007). However, sustainable forest management applied at the landscape 23 scale can reduce average forest carbon stocks, while increasing the rate at which carbon dioxide is 24 removed from the atmosphere, because Net Ecosystem Production of forest stands is highest in 25 intermediate stand ages (Kurz et al. 2013). Thus, the impacts of sustainable forest management on one 26 indicator (C stocks in the forest) can be negative, while those on another indicator (forest productivity 27 and rate of C removal from the atmosphere) can simultaneously be positive. Moreover, increases in 28 forest productivity can be associated with reductions in biodiversity, as increased productivity can be 29 achieved by periodic thinning and removal of trees that would otherwise die due to competition, and

- the dead organic matter of snags and coarse woody debris can contribute to biodiversity (Spence 2001;
- 31 Ehnström 2001).
- 32 Instead of seeking to quantify the rates of forest degradation based on vague definitions and weakly 33 defined baselines, scientific and policy communities would be better supported by information on 34 changes in specific forest characteristics which together can identify forest degradation, as this would 35 allow for the assessment of the trade-offs among the various forest characteristics. For example, carbon 36 stocks per hectare, net ecosystem productivity, net biome productivity, albedo and (to some extent) 37 biodiversity are indicators that can be quantified and reported. Improved understanding of past trends 38 and projections of these indicators will enhance the ability to design and implement land management 39 strategies aimed at achieving desired outcomes, including sustainable forest management and activities 40 aimed at reducing atmospheric GHG concentrations as outlined in the Paris Agreement. As long as any 41 form of human impacts on forests is considered degradation and thus undesirable, the opportunities will 42 remain limited to identify and implement sustainable land-use and land-management strategies that 43 allow for the co-existence of forest ecosystems and humans with their requirements for food, fibre, timber and shelter. 44
- 45 The successful implementation of sustainable forest management (SFM) requires well established and
- 46 functional governance, monitoring, and enforcement mechanisms to eliminate deforestation, illegal
- 47 logging and other activities that are inconsistent with SFM principles. Moreover, following human and
- 48 natural disturbances forest regrowth must be ensured through reforestation, site rehabilitation activities

or natural regeneration. Failure of forests to regrow following disturbances will lead to unstainable
 outcomes and long-term reductions in forest area, carbon density and forest productivity.

3 A definition of SFM was developed by the Ministerial Conference on the Protection of Forests in

4 Europe and has since been adopted by the Food and Agriculture Organization. It defines sustainable

- 5 forest management as:
- 6 The stewardship and use of forests and forest lands in a way, and at a rate, that maintains their 7 biodiversity, productivity, regeneration capacity, vitality and their potential to fulfill, now and in the 8 future, relevant ecological, economic and social functions, at local, national, and global levels, and that
- 9 does not cause damage to other ecosystems (Forest Europe 2016).
- 10 Other terms pertinent to this chapter are:

Land potential: The inherent, long-term potential of the land to sustainably generate ecosystem services, which reflects the capacity and resilience of the land-based natural capital, in the face of ongoing environmental change. (UNEP 2016)

14 Land Restoration: The process of assisting the recovery of an ecosystem that has been degraded.

Restoration seeks to re-establish the pre-existing state, in terms of ecological integrity (adapted from(McDonald et al. 2016))

17 Land Rehabilitation: Actions undertaken with the aim of reinstating ecosystem functionality, where

18 the focus is on provision of goods and services rather than restoration to the pre-existing state (adapted 10 - 0.05 10

19 from (McDonald et al. 2016))

#### 20 **4.3.3** The human dimension of land and forest degradation

21 Studies of land and forest degradation are often biased towards biophysical aspects both in terms of its 22 processes, such as erosion or nutrient depletion, and its observed physical manifestations, such as 23 gullying or low primary productivity. Land users' own perceptions and knowledge about land 24 conditions and land degradation have often been neglected or ignored (Reed et al. 2007; Forsyth 1996; 25 Andersson et al. 2011). The omission of such perspectives has led to policies which are characterised 26 by scientism (Warren and Olsson 2003) and sometimes neo-Malthusian perspectives (Stringer 2009; 27 Stringer and Reed 2007). A growing body of work is nevertheless beginning to focus on land 28 degradation through the lens of local land users (Kessler and Stroosnijder 2006; Stocking and 29 Murnaghan 2001; Fairhead and Scoones 2005; Zimmerer 1993) and the importance of local and 30 indigenous knowledge within land management decision making is starting to be better appreciated 31 (IPBES 2018). In this report we treat both land degradation and people's responses to it as a relational 32 problem in which land users are interacting with the local ecosystem and climate, while embedded in a 33 multi-scalar social reality. Climate change impacts directly and indirectly the social reality, the land 34 users, and the ecosystem and vice versa. In some cases, land degradation can also have an impact on 35 climate change.

36 Important aspects of these relationships will be highlighted throughout the chapter. For example, 37 women have often less formal access to land than men and hence less influence over decisions about 38 land, even if they carry out many of the land management tasks (Jerneck 2018a; Elmhirst 2011; Toulmin 39 2009; Peters 2004; Agarwal 1997; Jerneck 2018b). The use and management of land is therefore highly 40 gendered. Women are also affected differently than men when it comes to climate change, having lower 41 adaptive capacities due to factors such as prevailing land tenure frameworks, lower access to other 42 capital assets and dominant cultural practices (Antwi-Agyei et al. 2015; Gabrielsson et al. 2013). This 43 affects the options available to women to respond to both land degradation and climate change. Indeed, 44 access to land and other assets (e.g. education and training) is key in shaping land use and land 45 management strategies (Liu et al. 2018; Lambin et al. 2001a). Land rights are highly context specific 46 and dependent upon the political-economic and legal context (IPBES 2018). This means there is no 1 universally applicable best arrangement. Agriculture in highly erosion prone regions require site 2 specific investments which may benefit from secure private land rights (Tarfasa et al. 2018) while 3 pasteral modes of production are often dominated by communal land tonurs arrangements which may

3 pastoral modes of production are often dominated by communal land tenure arrangements which may 4 conflict with agricultural modernisation policies implying private property rights (Antwi-Agyei et al.

- 4 conflict with agricultural modernisation policies implying private property rights 5 2015: Benjaminsen and Lund 2003: Itkonen 2016: Owour et al. 2011)
- 5 2015; Benjaminsen and Lund 2003; Itkonen 2016; Owour et al. 2011).

## 6 **4.4 Land degradation in the context of climate change**

7 Several conceptual frameworks have been used in previous scientific assessments. This chapter borrows 8 from frameworks used in other assessments, see (Tomich et al. 2010). The distinction between drivers 9 and processes is clear but the boundary between drivers and pressures is somewhat blurry in the 10 literature. In the DPSIR framework, Drivers are both natural and anthropogenic driving forces (e.g. 11 climate change, population growth), Pressures are human activities affecting the environment, resulting 12 from drivers (deforestation, burning fossil fuels). Processes are the natural phenomena that link 13 pressures to State for example, overgrazing (pressure) leads to erosion (process) which reduces soil 14 fertility (state).

15 In this chapter we use the terms processes and drivers with the following meanings:

Processes of land degradation are those direct mechanisms by which land is degraded and are similar to the notion of "direct drivers" in the Millennium Ecosystem Assessment (MA) framework and "pressure" in the DPSIR framework (Tomich et al. 2010).

19 **Drivers of land degradation** are those indirect conditions which may drive processes of land 20 degradation and are similar to the notion of "indirect drivers" in the MA framework and "drivers" in 21 the DPSIR framework, (Tomich et al. 2010).

22 An exact demarcation between processes and drivers is impossible to make, for example drought and

- fires are described as drivers of land degradation in the next section but they can also be a process: for example, if repeated fires deplete seed sources they can affect regeneration and succession of forest
- 25 ecosystems.

## 26 **4.4.1 Processes of land degradation**

27 A large array of interactive physical, chemical, biological and human processes can lead to what we 28 define in this report as land degradation (Johnson and Lewis 2007). The biological productivity, 29 ecological complexity or the human value of a given territory can be deteriorated as a result of processes 30 triggered at scales that range from a single furrow (e.g. water erosion under cultivation) to the landscape 31 level region (e.g. salinisation through raising groundwater levels under irrigation). While the "entry" 32 point of these land degradation processes can be the soil, water, or plant and animal populations, most 33 land degradation phenomena propagate to the rest of the components, turning into more complex 34 phenomena. Hence, the influence of climate variability and change on land degradation can originate 35 from its direct effects on any of these spatial scales and entry points. or from its indirect effects in the 36 way humans use and treat the land.

## 37 4.4.1.1 Types of land degradation processes

38 Soil degradation has received more attention than other forms of land degradation. The most widespread 39 and studied soil degradation processes are water and wind erosion, which have accompanied cultivation 40 since its onset and are still dominant (Table 4.1). Degradation through erosion processes is not restricted 41 to soil loss in the eroded areas but can also include impacts on transport and deposition areas as well. 42 Larger scale degradation processes related to the whole continuum of soil erosion, transport and 43 deposition include dune field expansion/displacement, development of gully networks and siltation of 44 natural and artificial water bodies (Poesen and Hooke 1997; Ravi et al. 2010). Other physical 45 degradation process in which no material detachment and transport are involved include soil compaction, hardening, sealing and any other mechanism leading to the loss of pore space. Chemical
 soil degradation process ranges from nutrient depletion, resulting from the imbalance of extraction and

- 3 fertilisation, to more complex processes of acidification and increasing metal toxicity. One of the most
- 4 relevant chemical degradation processes of soils in the context of climate change is the depletion of its
- 5 organic matter pool. Favoured by increasing respiration rates (e.g. through cultivation) and reduced
- 6 organic inputs (e.g. diminished plant inputs under agriculture), declining soil organic matter pools have
- 7 cascading effects on the degradation of soil health and the preservation of ecosystem carbon stocks.

8 Not all land degradation processes start in the soil and those starting from alterations in the hydrological 9 system are particularly important in the context of climate change. Salinisation, although perceived and 10 reported in soils, is typically triggered by water table level rises driving salts to the surface under dry to 11 sub-humid climates (Schofield and Kirkby 2003). Recurring flood and waterlogging episodes (Bradshaw et al. 2007; Poff 2002), and the more chronic expansion of wetlands over dryland ecosystems 12 13 (e.g. paludification) are mediated by the hydrological system, on occasions aided by geomorphological 14 shifts as well (Kirwan et al. 2011). This is also the case for the drying of continental water bodies and 15 wetlands, for example terrestrialisation, wetland drainage and salinisation, drying of lakes and inland 16 seas (Anderson et al. 2003; Micklin 2010; Herbert et al. 2015).

17 Land degradation can also be initiated by purely biotic processes. Vegetation alterations in natural or 18 semi-natural ecosystems are a widespread mechanism of land degradation. Woody encroachment and 19 the "thicketization" of open savannahs involve the expansion of woody plant cover and/or density over 20 herbaceous areas and often limits the secondary productivity of rangelands (Asner et al. 2004). These 21 processes have been accelerated since the mid-1800s over most continents (Van Auken 2009). Change 22 in plant composition of natural or semi-natural ecosystems without significant vegetation structural 23 changes is another pathway of degradation affecting rangelands and forests. In rangelands selective 24 grazing and its interaction with climate variability and/or fire can push ecosystems to new stable 25 compositions with lower forage value (Illius et al.; Sasaki et al. 2007) but with higher carbon 26 sequestration potential. In forests, selective logging is a pervasive cause of degradation which can lead 27 to long-term impoverishment and in extreme cases, a full loss of the forest cover through its interaction 28 with other agents such as fires (Foley et al.). Invasive exotic species are another source of biological degradation. Their arrival into cultivated systems is constantly reshaping crop production strategies 29 30 making agriculture unviable on occasions. In rangelands invasive species not only threaten livestock 31 production through diminished forage quality, poisoning and other deleterious effects, but have 32 cascading effects on other processes such as fire regimes and water cycling.

#### 33 4.4.1.2 Land degradation processes and climate change

Many land degradation processes are affected and/or affect climate change. Here we identify the most accepted and well documented links across the broad groups of soil, water and plant mediated degradation processes. Importantly, soil erosion is not only a geomorphological agent, but it can also cause mobilisation of soil contaminants such as heavy metals, persistent organic pollutants, herbicides and pesticides, as well as excess synthetic fertilisers (Li and Fang 2016).

39 The most important land degradation processes are listed in Table 4.1(this table is in progress).

40

41

1

Table 4.1 describes land degradation processes,	how they are impacted by climate change, and h	now they may feedback on the climate system
---	--	---

Process	Focus	Proximate Drivers	Influence OF Climate Change	Influence ON Climate Change	References for CC->LD	References for LD->CC	General Reviews of the process
Compaction / Hardening	Soil	Machinery overuse, intensive grazing, poor tillage/grazing management (e.g. under wet or waterlogged conditions)	Indirect, reduced SOC due to higher temperatures - More frequent wet/waterlogged periods	Complex effects on GHG emissions. Poor aereation has ambiguous effects on N <sub>2</sub> O emissions (Ball 2013).		(Ball 2013)	(Hamza and Anderson 2005)
Wind erosion	Soil	Cultivation with poor cover, overgrazing, deforestation/vegetation clearing, Larger plot sizes, vegetation shifts - Documented reversal with vegetation restoration projects (Guo, et al 2017)	Altered wind/drough patterns. Yet, no strong trends for combined humidity/wind speed/available energy assessments (Sheffield et al. 2012). Land use/cover more important than climate in US plains (Nordstrom & Hotta 2004). No clear long term trend on wind climate driving erosion in Sweden (Barring et al. 2003 - Catena), Climate change induced vegetation change enhance wind erosion (Munson et al. 2011)	Radiative cooling by aerosols (Tegen et al. 1996). Enhanced weathering + Ocean and Land fertilisation + SOC burial (Quinton & Govers 2010)	Sheffield et al. 2012 - Nature, Barring et al. 2003 - Catena), Munson et al. 2011 - PNAS	Tegen et al. 1996 - Nature, Quinton & Govers 2010 - Nature Geosciences	Nordstrom & Hotta 2004 - Geoderma, Sterk 2003 - LDD

#### First Order Draft

#### IPCC SRCCL

Water erosion	Soil/Water	Cultivation with poor cover, overgrazing, deforestation/vegetation clearing, poor tillage practices - More indirect: fires, vegetation shifts	Increasing rainfall intensity, drought and vegetation shifts (i.e. forest to woodland with climate change (Allen & Breshears 1998). Rainfall amount increases are amplified by erosion and run-off (Nearing et al. 2004). Increasing fire activity raises erosion (Shakesby 2011), Permaforst melting causing erosion (Jorgenson & Osterkamp 2005), Climate change effects mediated by biomass production appear more important than those through rainfall in modeling study (Pruski	C emissions may be significant globally (approx 1 PgC yr <sup>-1</sup> ) Lal 2003	Allen & Breshears 1998 - PNAS, Nearing et al. 2004 - J Soil and Water Conservation, Shakesby 2011 - Earth Science Reviews, Jorgenson & Osterkamp 2005 - Can J Forest Research, Pruski and Nearing 2002 - WRR	Lal 2003 - Environment	Pesen et al. 2003 - Catena (Gully erosion),
Nutrient depletion	Soil	Insufficient replenishment of harvested nutrients	and Nearing 2002)	Reduced SOC, C release from soils - NO SYNTHESIS WORK FOUND			
Acidification	Soil	High cation depletion, Fertilisation, Acid rain		Inorganic soil C release?			
Toxicity	Soil	High cation depletion, Fertilisation					
Organic matter decline	Soil	Cultivation, reduced plant input, higher decomposition	Raising temperature accelerating SOC turnover (Knorr et al 2002), warming explaining widespread	Cultivation release of C through global cultivation expansion	Knorr et al 2002 - Nature, Bellamy et al. 2005 - Nature, Bond-	Houghton 2003 - Tellus, Kurganova et al. 2014 -	Conant et al 2011 - Globa Change Biology (response of

#### IPCC SRCCL

Sodification	Soil / Water	Poor water management	SOC decline in UK (Bellamy et al. 2005), Accelerated global soil respiration due to warming (Bond- Lamberty & Thompson 2010) Water balance shifts (precipitation/potential evapotranspiration shifts)	(Houghton 2003). Reversal due to land abandonement in Russia (Kurganova et al. 2014) Effects of high alkalinity on GHG release	Lamberthy & Thompson 2010 - Nature	Global Change Biology	SOC decomposition to raising temperature)
Salinisation	Soil / Water	Irrigation with poor leaching+drainage, Deforestation	Sea level raise, Water balance shifts	Reduced methane emissions with high sulfate			
Waterlogging of dry systems	Water	Deforestation, Irrigation with poor drainage	Water balance shifts, rainfall increase, vegetation changes (forest to cropland- grassland)	Rewetting of dry peatland releases of CH <sub>4</sub> (Fenner et al. 2011), Artificial riparian wetlands release CH <sub>4</sub> (Altor and Mitsch 2006)		Fenner et al. 2011 - Hydrobiologia, Altor and Mitsch 2006 - Ecological Engineering, Hahn-Schofl et al. 2011 - Biogeosciences	
Drying of continental waters/wetland/lowland systems	Water	Upstream or Groundwater water consumption, intentional drainage, trampling/overgrazing, droughts	Extended drought causing vegetation dieback and soil degradation (McKee et al. 2004)	C stock reduction / C release in drying montane meadows (Norton et al. 2011), N <sub>2</sub> O release from dried wetlands (Morse & Bernhardt 2013)	Mc Kee et al. 2004 - Global Ecology and Biogeography	Norton et al. 2011 - Ecosystems, Morse and Bernhardt 2013 - Soil Biol & Bioch	

First Order Draft

Chapter 4:

#### IPCC SRCCL

Flooding	Water	Deforestation, Increasing impervious surface	Sea level raise, Water balance shifts, Increasing flood frequency (Milly et al	CH <sub>4</sub> and CO <sub>2</sub> release from flooded soils. Boreal soils	Milly et al. 2002 - Nature, Pall et al. 2011 (attribution of	Oelbermann & Schiff 2010 - Ecoscience
			2002), Increased rainfall extremes in UK (Pall et al. 2011), Rapid climate change causes more floods now and in paleorecords (Knox 2000)	under reservoirs (Oelbermann & Schiff 2010). Abundant literature on paddy rice and methane.	extremes to CC), Knox 2000 - Quaternary Science Reviews	
Eutrophication of continental waters	Water	Excess fertilisation, Poor management of livestock/human sewage	2000) Only indirectly (e.g. warming favouring N losses in the land) or interactively (warming x eutrophication compensating effects - Audet et al. 2017), Warming and algal blooms (Paerl & Huisman 2008)	methane. Complex interaction between warming and eutrophication modulating GHG release in shallow lakes (Audet et al. 2017). High potential release of GHG with EUTROPH in humic lakes (Fenner & Freeman 2013). Also in reservoirs (Hattunen et al. 2003) - Vast literature on constructed wetlands for nutrient treatment and GHG emissions (e.g. Gui et al. 2007)	Audet et al. 2017, Paerl & Huisman 2008 - Science	Audet et al. 2017 - Freshwater Biology, Fenner and Freeman 2013 - Global Change Biology. Gui et al. 2007 - Water Science and Technology. Hattunen et al. 2003 - Chemosphere

First Order Draft

Chapter 4:

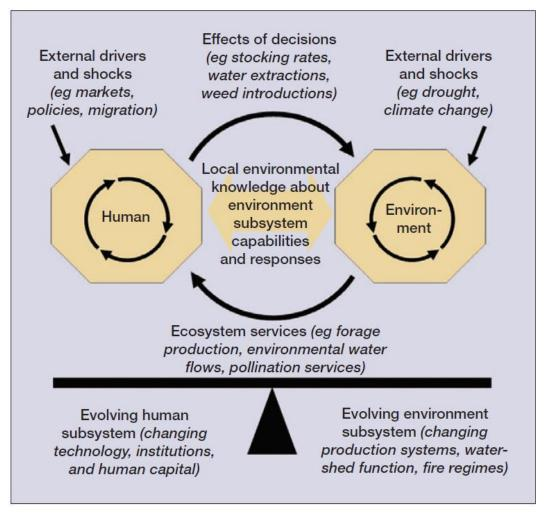
#### IPCC SRCCL

Woody encroachment	Plant	Overgrazing, Altered fire regimes	CO <sub>2</sub> raise, Climate change (moderation?) (Van Auken 2009, Wigley et al. 2010)	C sequestration interactive with climate gradients (Knapp et al 2008, Sala & Maestre 2014)	Van Auken 2009 - J Env Management, Wigley et al. 2010 - Global Change Biology	Knapp et al. 2008 - Global Change Biology, Sala & Maestre 2014 - J Ecology	
Valued species loss	Plant /Animal	Selective grazing and logging	Multiple	Multiple	Diology		
Invasions	Plant /Animal	Intentional and unintentional species introductions	Multiple	Multiple			
Insect outbreaks	Plant /Animal	Poor pest management practices	Multiple	Multiple			
Fire regime shift	Plant /Soil	Biomass accumulation, intentional burning, fire suppression policies	Warming, Intensification of dry/wet alternative spells	massive C release in tropical peat fires (Page et al. 2002)		Page et al. 2002 - Nature	Certini 2005 - Oecologia (effects on soils)

1 2

#### 1 4.4.2 Drivers of land degradation

- 2 Drivers of land degradation and land improvement are many and they interact in multiple ways. In
- 3 Figure 4.2 we illustrate how some of the most important drivers are interacting with the land users. It is
- 4 important to keep in mind that both natural and human drivers can drive both degradation and
- 5 improvement (Kiage 2013).



6 7

8

Figure 4.2 Drivers of land degradation (Verstraete et al. 2009) [we will develop our own version of this figure, but this is a good starting point]

9 Land degradation is sometimes considered to be a creeping phenomenon, controlled by slow variables 10 (Walker et al. 2012; Reynolds et al. 2011). Examples of such slow variables are depletion of nutrients 11 or a gradual reduction of ecosystem services such as water holding capacity. But it is important to realise 12 that land degradation is driven by the entire spectrum of factors, from very short and intensive events 13 such as an individual rain storm of 10 minutes (Coppus and Imeson 2002; Morgan 1995) to century 14 scale slow depletion of nutrients or loss of soil particles (Johnson and Lewis 2007, p. 5-6). But instead of focusing on absolute temporal variations, the drivers of land degradation should more appropriately 15 16 be assessed in relation to the rates of possible recovery. Studies suggest for example, that erosion rates 17 of conventionally tilled agricultural fields exceed the rate at which soil is generated by one to two 18 magnitudes of order (Crews et al. 2018). The landscape effects of gully erosion from one short intensive rainstorm can persist for decades and centuries (Showers 2005). Intensive agriculture under the Roman 19 20 Empire in occupied territories in France is still leaving its marks and can be considered an example of 21 irreversible land degradation (Dupouey et al. 2002).

- 1 The climate change related drivers of land degradation are both gradual changes of temperature and
- 2 precipitation, and changes of the distribution and intensity of extreme events. Importantly, these drivers
- 3 can act in two directions: land improvement and land degradation.
- 4 The gradual and planetary changes that can cause land degradation/improvement have been studied by
- 5 global integrated models. Studies of global land suitability for agriculture suggest that climate change
- 6 will increase the area suitable for agriculture in the Northern high latitudes by 16% (Ramankutty et al.
- 2002) or 5.6 million km<sup>2</sup> (Zabel et al. 2014), while tropical regions will experience a loss (Ramankutty
   et al. 2002; Zabel et al. 2014).
- 9 In the study of recent trends in vegetation dynamics over South America, Barbosa et al. (2015) found
- 10 the vegetation degradation is coupled to decline in amount of rainfall in some areas. Douglas (2006)
- 11 studied local drivers of land degradation in South East Asia and identified long drought and deficit
- 12 rainfall are the major causes.
- 13 It is also worth noting that a rise in air temperature and subsequent increase in potential and actual
- evapotranspiration will have an impact on land degradation through impeding vegetation growth (Li et
- al. 2013; Madhu et al. 2015). Barbosa and Lakshmi Kumar, (Barbosa et al. 2015) used the Sea Surface
   Temperatures of Nino 3.4 region and Atlantic Dipole regions to study the persistent droughts to
- 16 Temperatures of Nino 3.4 region and Atlantic Dipole regions to study the persistent droughts to 17 understand the long term land degradation over Brazil and found a strong linkage between the El Nino
- 18 and droughts between 1979 and 2000.
- 19 Within the tropics, much research has been devoted to understanding how climate change may alter 20 regional suitability of various crops. For example coffee is expected to be highly sensitive to both
- 21 temperature and precipitation changes, both in terms of growth and yield and in terms of increasing
- 22 problems of pests (Ovalle-Rivera et al. 2015). Some studies paint a very bleak picture in which the
- 23 global area of coffee production will decrease by 50% (Bunn et al. 2015). Due to increased heat stress,
- the suitability of Arabica coffee is expected to deteriorate in Mesoamerica while it can improve in high
- 25 altitude areas in South America. The general pattern is that the climatic suitability for Arabica coffee
- will deteriorate at low altitudes of the tropics as well as at the higher latitudes (Ovalle-Rivera et al.
- 27 2015). This means that climate change in and of itself can render previously sustainable land use and
- 28 land management practices unsustainable and vice versa (Laderach et al. 2011).
- Other and more indirect drivers can be a wide range of factors such as demographic changes, technological change, changes of consumption patterns and dietary preferences, political and economic changes, and social changes (Mirzabaev et al. 2016). It is important to stress that there are no simple or
- 32 direct relationships between underlying drivers and land degradation, such as poverty or high population
- density, are necessarily causing land degradation (Lambin et al. 2001b). However, drivers of land
- 34 degradation need to be studied in the context of spatial, temporal, economic, environmental and cultural
- aspects (Warren 2002). Some analyses suggest an overall negative correlation between population
   density and land degradation (Bai et al. 2008) but we find many local examples of both positive and
- negative relationships (Brandt et al. 2018a, 2017). Even if there are correlations in one or the other
- 38 direction, causality is not always the same.
- Land degradation can also be affected indirectly by climate change through changing patterns of
  wildlife habitats and wildlife densities (Ims and Fuglei 2009; Aryal et al. 2014; Beschta et al. 2013).

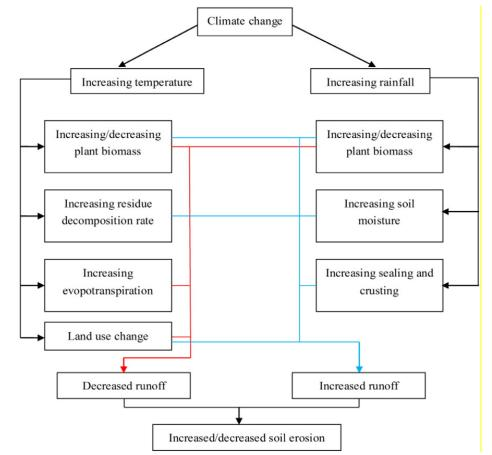
## 41 **4.4.3** Attribution in the case of land degradation

- 42 The question here is whether or not climate change can be attributed to land degradation and vice versa.
- 43 There is not much explicit research that addresses this question (there is more on climate change as a
- 44 threat multiplier for land degradation) but we may be able to infer climate change impacts on land
- 45 degradation. Section 4.4.3.1 will outline the potential direct linkages of climate change on land

degradation based on current theoretical understanding of land degradation processes and drivers.
 Section 4.3.3.2 will investigate possible indirect impacts on land degradation.

#### 3 4.4.3.1 Direct linkages with climate change

- 4 The most important direct impacts of climate change on land degradation are the results of increasing
- 5 temperatures, changing rainfall patterns, and intensification of rainfall. These changes will in various
- 6 combinations cause changes in erosion rates and the processes driving both increases and decreases of
- 7 soil erosion. The conceptual illustration below (Figure 4.3) shows how the climatic factors temperature
- 8 and rainfall, may influence soil erosion rates (Li and Fang 2016). From an attribution point of view, it
- 9 is important to note that projections of precipitation are in general more uncertain than projections of
- 10 temperature changes (Murphy et al. 2004).



#### 11

# Figure 4.3 Conceptual illustration of how climate change interacts with different land degradation processes (Li and Fang 2016).

Theoretically the intensification of the hydrological cycle as a result of human induced climate change is well established (Trenberth 1999) and also empirically observed (IPCC 2014; Burt et al. 2016a; Liu

16 et al. 2009). AR5 concluded that heavy precipitation events have increased in frequency, intensity,

and/or amount since 1950 (*Likely*) and that further changes in this direction are *likely* to *very likely* during the 21<sup>st</sup> century (IPCC, 2014, p. 7). In central India, there has been a threefold increase in widespread extreme rain events during 1950–2015. This has influenced several land degradation

20 processes, not least soil erosion (Burt et al. 2016b).

21 Climate change may alter regional rainfall regimes. The idea that already wet regions get wetter and

already dry regions get drier (Held and Soden 2006; Trenberth 2011) is contested (Knapp et al. 2015;

- Huang et al. 2015; Byrne et al. 2015; Greve et al. 2014). But if rainfall regimes change, it is expected
- to drive changes in vegetation cover and composition, which may be a cause of land degradation in and

1 of itself, as well as impacting other aspects of land degradation. Vegetation cover, for example is a key 2 factor in determining soil loss through both water (Nearing et al. 2005) and wind erosion (Shao 2008).

3 Rainfall intensity is a key determinant of soil erosion. There are reasons to believe that increases in

4 rainfall intensity is a key determinant of son crosson. There are reasons to beneve that increases in 4

5 Trenberth 2011). Early modelling studies and theory suggest that light rainfall events will decrease

6 while heavy rainfall events increase at about 7% per degree of warming (Liu et al. 2009). This will

7 result in increases in the intensity of rainfall which will increase the erosive power of rainfall (erosivity)

8 and hence increase the risk of water erosion. Erosivity is highly correlated to the product of total

9 rainstorm energy and the maximum 30 minute rainfall intensity of the storm (Nearing et al. 2004a) and

increases of erosivity will exacerbate water erosion substantially (Nearing et al. 2004b). However, the effects will not be uniform but highly variable across regions (Almagro et al. 2017; Mondal et al.

12 2016a).

13 The most comprehensive database of direct measurements of water erosion to our knowledge contains 14 4377 entries, even though not all entries are complete. An important finding from that database is that 15 almost any erosion rate is possible under almost any climatic condition (García-Ruiz et al. 2015a), a 16 finding which emphasises how extremely important land management is for controlling erosion. Some 17 important findings for the link between soil erosion and climate change can be noted from erosion 18 measurements: erosion rates tend to increase with increasing mean annual rainfall, with a peak in the 19 interval of 1000 to 1400 mm annual rainfall (low confidence). However, such relationships are 20 overshadowed by the fact that most rainfall events do not cause any erosion, instead erosion is caused 21 by a few annual events. Hence mean annual rainfall is not a good predictor of erosion (Gonzalez-22 Hidalgo et al. 2012, 2009). In the context of climate change, it means the tendency of rainfall patterns 23 to change towards more intensive precipitation events is serious. Such patterns have already been 24 observed widely, even in cases where the total rainfall is decreasing (Trenberth 2011).

In the Mediterranean region, the observed and expected decrease in annual rainfall due to climate change is accompanied by an increase of rainfall intensity and hence erosivity (Capolongo et al. 2008).

27 In tropical and sub-tropical regions, the on-site impacts of soil erosion dominate, and is manifested in

very high rates of soil loss, it can reach over 100 tons ha<sup>-1</sup> yr<sup>-1</sup> (García-Ruiz et al. 2015b; Tadesse 2001).

29 In temperate regions, the off-site effects of soil erosion are often a greater concern, for example siltation

30 of dams and ponds, downslope damage to property, roads and other infrastructure (Boardman 2010).

31 The distribution over time of wet and dry spells is also expected to be affected although uncertainties

still remain depending on for example resolution of climate models used for prediction (Kendon et al.

32 still remain depending on for example resolution of eminate models used for prediction (Rendon et al.
 33 2014). Changes in timing of rainfall events may have significant impacts on processes of soil erosion

34 through changes in wetting and drying of soils (Lado et al. 2004)

Soil moisture content is affected by changes in evaporation (evapotranspiration and evaporation) and
may influence the partitioning of water into surface and subsurface runoff (Li and Fang 2016; Nearing
et al. 2004c). This portioning of can have a decisive effect on erosion (Stocking and Murnaghan 2001,
p. 5-6).

20 Wind engine is a serious maklem in actival

Wind erosion is a serious problem in agricultural regions, but studies in Europe suggest that climate change will not alter wind patterns in a way that can significantly affect the risk of wind erosion (Pryor and Barthelmie 2010).

42 Direct temperature effects on soils are of two kinds. Firstly, permafrost melting leads to soil degradation

43 in boreal and high altitude regions (Yang et al. 2010; Jorgenson and Osterkamp 2005). Secondly,

44 warming alters the cycling of nitrogen (N) and carbon (C) in soils. There are many studies with

45 particularly strong experimental evidence, but a full understanding of cause and effect is contextual and

46 elusive (Conant et al. 2011a,c; Wu et al. 2011).

#### 1 4.4.3.2 Indirect and complex linkages with climate change

- Many important indirect linkages between land degradation and climate change occur via agriculture. More negative impacts have been observed than positive ones. After 2050 the risk of severe yield losses increase as a result of climate change in combination with other drivers (Porter et al. 2014). The reduction (or plateauing) in yields in major production areas (Brisson et al. 2010; Lin and Huybers 2012; Grassini et al. 2013) may trigger intensification of land use elsewhere, either into natural ecosystems, marginal arable lands or intensification on already cultivated lands, with possible consequences for increasing land degradation.
- 9 Precipitation and temperature changes will trigger changes in land- and crop management, such as 10 changes in planting and harvest dates, type of crops, and type of cultivars, which may alter the 11 conditions for soil erosion (Li and Fang 2016)
- 12 Much research has tried to understand how plants are affected by a particular stressor, for example 13 drought, heat, or water logging. But less research has tried to understand how plants are affected by 14 several simultaneous stressors – which of course is more realistic in the context of climate change 15 (Mittler 2006). From an attribution point of view, such a complex web of causality is problematic if 16 attribution is only done through statistical significant correlation. It requires a combination of statistical 17 links and theoretically informed causation, preferably integrated into a model. Some modelling studies 18 have combined several stressors with geomorphologically explicit mechanisms (using the WEPP 19 model) and realistic land use scenarios, and found severe risks of increasing erosion from climate
- 20 change (Mullan et al. 2012; Mullan 2013). Other studies have included various management options,
- such as changing planting and harvest dates (Zhang and Nearing 2005; Parajuli et al. 2016; Routschek
- et al. 2014; Nunes and Nearing 2011), type of cultivars (Garbrecht and Zhang 2015), and price of crops
- 23 (Garbrecht et al. 2007; O'Neal et al. 2005) to investigate the complexity of how the new climate regime
- 24 may alter soil erosion rates.

#### 25 **4.4.4** Approaches to assessing land degradation

- Processes that lead to land degradation and their biophysical, socio-economic, and cultural drivers across multiple temporal (historical dimension important) and spatial scales (both bottom-up and topdown), including concepts of resilience and tipping points.
- 29 In a review of different approaches and attempts to map global land degradation, (Gibbs and Salmon 30 2015) identified three main approaches to map the global extent of degraded lands (for the purpose of 31 estimating the extent and locations for possible expansion of bioenergy): expert opinions (Oldeman and 32 van Lynden 1998; Dregne 1998; Reed 2005; Bot et al. 2000), satellite derived trends of vegetation 33 greenness (NDVI) (Yengoh et al. 2015; Bai et al. 2008c), and biophysical models (Cai et al. 2011). 34 There were large differences between the approaches except that they generally agreed about the extent 35 and location of non-degraded areas. There is, however, a strong consensus that satellite based remote 36 sensing is the only affordable and practical way to assess and monitor land degradation even if there
- are still knowledge gaps to be filled (Wessels et al. 2007, 2004; Prince 2016).

#### 38 4.4.4.1 Assessment by modelling (LO)

- There are now a myriad erosion models available for various scales varying from individual patches, to catchments and landscape levels and even to the globe. See further (Gliński et al. 2011; Morgan and Nearing 2011) and the homepage: <u>http://soilerosion.net/dd\_models.html</u>. Erosion models can be divided into empirical and process-based models.
- 43 At the top-down approach there are several indexes that have been used to assess land conditions and
- 44 monitoring the changes of land condition. The RUSLE (Revised Universal Soil Loss Equation) can be
- 45 used to predict the long-term average annual soil loss by water erosion.

#### 1 4.4.4.2 Assessment by remote sensing

2 Some forms of land degradation can be measured directly at local scales by remote sensing methods, 3 for example extent of gullies, severe forms of rill and sheet erosion, deflation etc. Changes in frequency, 4 intensity, duration and spatial extent of fires as drivers of land degradation can also be monitored 5 directly. Other forms of land degradation, such as nutrient depletion or other forms of changes to soil 6 physical or biological properties cannot be measured directly by remote sensing. In such cases and for 7 monitoring of land degradation over large areas remote sensing offers proxies for land degradation and 8 is the only method for consistent monitoring of large areas over several decades. The presence of open-9 access, quality controlled and continuously updated global databases of remote sensing data is 10 invaluable. Remote sensing can provide meaningful proxies in terms of severity, temporal development, 11 and aral extent, but to understand the processes and drivers at hand require other types of data, or at 12 least remote sensing data of much higher spatial and/or spectral resolution, and ground observations or

13 measurements (Sedano et al. 2016; Brandt et al. 2018b; Turner 2014)

- 14 Inter-annual vegetation dynamics, such as above-ground net primary productivity and vegetation
- 15 phenology, can effectively and accurately be measured by satellite born sensors. Several vegetation
- 16 indices have been described and evaluated which can be used as scales from the global level to sub-
- 17 national level (Yengoh et al. 2015).
- 18 The NDVI (Normalised difference vegetation index) is one of the most commonly used proxies to assess
- 19 land degradation. Moreover, there are major factors confounding the relationship between NDVI (NPP)
- 20 trend and human-induced land degradation. First, the effect of inter-annual rainfall variation that can be
- 21 corrected by different methods, considering this factor. On the other hand, the effect of atmospheric
- 22 fertilisation caused by elevated levels of  $CO_2$  and NOx in the atmosphere (Dentener 2006; Reay et al.
- 23 2008) also complicates the global assessment of land degradation using the NDVI-based approach. The 24 rising level of atmospheric fertilisation of  $CO_2$  stimulates photosynthesis in plants' leaves, thus
- increasing NPP, but the soil fertility may not necessarily be proportional to the above ground biomass
- improvement (Lee et al. 2016). This is also necessary to correct the NDVI data for the current and
- 27 predicted atmospheric fertilisation of CO<sub>2</sub>. Additionally NDVI values can be affected by several site-
- and land cover-specific factors (Smith et al. 2014; Mbow et al. 2013), different locations with the same
- 29 NDVI value are not necessarily have the same biomass productivity. There is ample evidence of
- 30 regionally-differentiated responses to environmental changes growth enhancement in forests due to
- 31 CO<sub>2</sub> fertilisation is strongly controlled by water availability.
- 32 It is important to emphasise that an increase in NPP does not always indicate improvement in land 33 condition/reversal of land degradation. It could for example result from bush encroachment, which 34 many consider to be a form of land degradation (Ward 2005). Also, NPP may be increased by irrigation, 35 which can enhance productivity in the short-medium term but may reduce resilience, by increasing risk
- 36 of soil salinisation (Niedertscheider et al. 2016), hence the importance of corroborating remote sensing
- 37 data with other sources of information.
- Recent progress and expanding time series of canopy characterisations based on passive microwave satellite sensors have offered rapid progress in regional and global descriptions of forest degradation and recovery trends (Tian et al 2016 - Global Change Biology). The most common proxy is VOD (vertical optical depth) and has already been used to describe global forest/savannah carbon stock shifts over two decades highlighting strong continental contrasts (Liu et al. 2015 - Nature Climate Change)
- 43 and demonstrating the value of this approach to monitor forest degradation at large scales.
- 44 Distinction between land degradation/improvement and the effects of climate variation is an important
- 45 and contentious issue. There is no simple and straightforward way to disentangle these two effects. The
- 46 interaction of different determinants of primary production is not well understood and a critical 47 limitation to such disentangling is a lack of understanding of the inherent inter-annual variability of

- vegetation (Huxman et al. 2004; Knapp and Smith 2001; Ruppert et al. 2012; Bai et al. 2008a; Jobbágy
   and Sala 2000).
- 3 In some studies, based on remote sensing, the authors may have misunderstood the relationship between
- 4 rainfall and above-ground net primary production (ANPP). The most commonly quoted source of the
- 5 concept Rain Use Efficiency is Le Houerou who worked extensively on methods and theories for
- 6 estimating range productivity in drylands (Le Houérou 1996; Le Houerou 1984; Houerou and Hoste
- 1977). He noted a strong correlation between mean annual rainfall and plant productivity, on average 4
  kg dry matter per hectare and mm rainfall (Houerou and Hoste 1977; Le Houerou 1984). Similar
- kg dry matter per hectare and mm rainfall (Houerou and Hoste 1977; Le Houerou 1984). Similar
  empirical studies had been conducted earlier with very similar results (Cook and Sims 1975). It is
- 10 important to note that both Le Houerou and Cook & Sims highlighted that the high correlation was
- between mean annual rainfall (or in some cases mean seasonal rainfall) and plant productivity, and they
- 12 stressed that the relationship between annual rainfall and annual plant productivity was much weaker
- 13 (Cook and Sims 1975; Houerou and Hoste 1977), which has been confirmed in later studies (Lauenroth
- and Sala 1992; Gamoun 2016). In a study of LTER sites across the US and Latin America, Huxman et
- al. (2004) found that ANPP was more strongly correlated with the maximum temperature and the ANPP
- 16 the previous year than with annual rainfall for the most productive sites, while ANPP was most strongly
- 17 correlated with annual rainfall for the least productive sites.
- 18 Rainfall influences vegetation dynamics in different ways across biomes and across species. As shown
- by several studies above, ANPP might for some biomes be indirectly driven by rainfall over several
- 20 years (Ponce Campos et al. 2013; Michaletz et al. 2014; Jones et al. 2016) while the direct impacts on

21 ANPP might be negligible (Michaletz et al. 2014). This will cause problems for assessing how rainfall

- and ANPP interact at the landscape level.
- 23 The rainfall ANPP relationship varies across biomes, soil and vegetation types. For example woody /
- herbaceous and annual / perennial, will respond differently to rainfall (Ruppert et al. 2012). Most of the
- 25 studies above are valid for woody vegetation, but also herbaceous vegetation composition seems to be
- responsive to rainfall regimes in a similar way (Jones et al. 2016). In Tunisia, vegetation on loamy soils
- 27 responded much more to drought conditions than other soils.
- 28 The rainfall ANPP relationship varies across eco-climatic zones. Rainfall is a stronger driver of ANPP
- in drylands (Dardel et al. 2014) than in more humid areas (Huxman et al. 2004). But according to
   Huxman, all biomes seem to converge to a common (Gamoun et al. 2011) RUE, corresponding to 3.6
- 31 kg DM ha<sup>-1</sup> yr<sup>-1</sup> mm<sup>-1</sup> annual rainfall, during the driest year for each biomes (Huxman et al. 2004), a
- 32 value which is very similar to what Le Houerou came up with (4 kg ha<sup>-1</sup> yr<sup>-1</sup> mm<sup>-1</sup> rainfall).
- Rain-use efficiency is often assumed to be a conservative measure, that is, it is constant over time for a given biome in the absence of any non-climatic stressor, but there are often substantial time lags between rainfall anomalies and vegetation response (Lauenroth and Sala 1992).

#### 36 4.4.4.3 Assessment by field-based methods

- Direct measurements of soil erosion has been undertaken in many parts of the world since the early 20<sup>th</sup>
   century, but such cases are spatially limited and very unevenly distributed across regions, with most
- 39 studies from the USA, followed by Southwestern Europe (The Mediterranean region), and only scatted
- 40 studies in other parts of the world (García-Ruiz et al. 2015a). Such data are nevertheless crucial as
- reference cases for studies using proxies, either from ground-based methods or from remotely sensed
- 42 methods.
- At the ground (bottom-up) scale there are multiple indicators that reflect functional ecosystem processes
   linked to ecosystem services. These indicators are a composite set of measurable attributes from

- 1 different factors, such as climate, soil, vegetation, management, among others, that can be used together 2 or to develop indexes to better assess land degradation (Allen et al. 2011; Kosmas et al. 2014).
- 3 From these indicators, we can go deep in some with high relevance to assess climate change impacts:
- Changes in the rainfall seasonality and evapotranspiration as an effect of the climate change will alter 4
- 5 the plant and microbial activity and productivity, producing affectations at the landscape scale such as
- 6 water stress, water erosion, forest fires and overgrazing (Table 4.2)(Kosmas et al. 2014).
- 7 Among the indicators that has been proposed in the soil properties, the soil organic matter (SOM)
- 8 directly and indirectly drives the majority of soil functions, decreases in SOM can lead to a decrease in
- 9 fertility and biodiversity, as well as a loss of soil structure, causing reductions on water holding capacity,
- 10 increased risk of erosion and increased bulk density and hence soil compaction (Allen et al. 2011;
- 11 Conant et al. 2011b; Certini 2005). Although there is not a consensus in the response of SOM to elevated 12 temperature (Ågren and Wetterstedt 2007), in general, increases in temperature have been reported to
- 13 enhance decomposition of SOM, but the combined effect of rising temperature and precipitation, CO<sub>2</sub>
- 14 fertilisation and atmospheric N deposition may support high plant productivity and organic matter input
- 15 to soil and consequently increase SOM (Allen et al. 2011).
- 16 Soil microbes are the main drivers for the nutrient cycling and C dynamics (Singh et al. 2010a; McGuire 17 and Treseder 2010). The composition of the microbial community is very likely to be impacted by both 18 the climate change and the land degradation processes (Holden and Treseder 2013; Pérez-Valera et al. 19 2015; Lau and Lennon 2012; Evans and Wallenstein 2014; Wu et al. 2015; Classen et al. 2015). Abiotic 20 disturbances resulting from climate change effects (e.g. alteration of precipitation regimes and 21 temperature increases) may significantly decrease soil microbial abundance, with corresponding 22 consequences for microbial activity (Holden and Treseder 2013). The effects of these reductions on soil 23 microbial abundance will depend on its functional redundancy, but are likely to have a negative impact 24 on the ecosystem functioning of most parts of ecosystems (Holden and Treseder 2013; Pérez-Valera et 25 al. 2015; Lladó et al. 2017; Singh et al. 2010a). On the other hand, the altered soil moisture and 26 temperature regimes in present climatic scenarios directly or indirectly affect soil microbes which can 27 have positive or negative feedback to climate changes. Elevated CO<sub>2</sub> significantly affects 28 photosynthesis, which modifies the rhizodeposition, soil C pools, and nutrient dynamics, and 29 subsequently alters microbial activities (Singh et al. 2010a).
- 30
- Table 4.2 Land degradation: key indicators to process and functions under projected climate change 31 scenarios

Туре	Indicator	Process affected	Landscape scale (direct determination or estimated from functions)
	Rainfall seasonality	Plant productivity, microbial activity	Water erosion, water stress, overgrazing, forest fires
e	Evapotranspiration	Plant productivity, soil water availability	Water erosion, water stress, forest fires
Climate	Water runoff	Relative field capacity, nutrients leaching	Soil salinisation, water stress
Soil	Porosity	Air capacity, plant available water capacity, relative field capacity	Soil crusting, reduced seed germination, aeration, water entry, compaction

	рН	Biological and chemical activity thresholds	Soil acidification, soil salinisation, soil structure
	Soil organic matter	Plant residue decomposition, metabolic activity of soil microorganisms, mineralization and immobilization of nutrients	Loss of organic matter, soil aggregate formation, nutrient supply, tillage erosion, compaction
	Soil respiration	Microbial and root activity	Microbial and root activity
	Microbial biomass C and N	Microbial activity	Soil structure, nutrient supply, pesticide degradation
	Plant cover	Plant productivity, mineralization and immobilization of nutrients	Water erosion, soil structure, microbial and root activity, nutrient supply, overgrazing
	Plant productivity	Mineralization and immobilization of nutrients	Biomass production, nutrient supply, overgrazing, water stress, water erosion
Vegetation	Forest fires (risk and frequency)	Plant productivity, plant residue, metabolic activity of soil microorganisms	Overgrazing, water stress, water erosion
	Land abandonment	Plant productivity, nutrient cycling	Overgrazing, water erosion, water stress
	Land use intensity	Plant productivity, nutrient cycling and availability	Water erosion, tillage erosion, forest fires
Management	Population density	Nutrient cycling	Soil salinization, water erosion, water stress
Mana	Policy implementation	Nutrient cycling	Water erosion, tillage erosion, water stress

Adapted from (Kosmas et al. 2014; Allen et al. 2011; Bünemann et al. 2018)

2

1

## 3 4.5 Status and trends of land conditions

#### 4 4.5.1 Land

5 There are no reliable global maps of the extent and severity of land degradation. The reasons are both 6 conceptual, that is, how is land degradation defined, over what time period, etc. and methodological. 7 Even if there is a strong consensus that land degradation is a reduction in productivity of the land or 8 soil, there are diverging views regarding the spatial and temporal scales at which land degradation 9 occurs, if land degradation is an ongoing process or is an end result, and of course how this can be 10 studied. One widely used global assessment of land degradation used trends in NDVI as a proxy for land degradation and improvement during the period 1983 to 2006 (Bai et al. 2008b,c) with an update 11 12 to 2011 (Bai et al. 2015). These studies indicated that between 22% and 24% of the global land area 13 was subject to a downward trend, while about 16% showed an increasing trend. There was no simple

relationship between downward trends and population density. The study also suggested, contrary to
 earlier assessments (Middleton and Thomas 1997), that drylands were not among the most affected

3 regions.

4 An assessment of the global severity of soil erosion in agriculture, based on a large number of published

- 5 scientific studies around the world, indicated that the global net median rate of soil formation (i.e.
- 6 formation minus erosion) is about 0.004 mm yr<sup>-1</sup> compared with the median net rate of soil loss in
- 7 agricultural fields,  $1.52 \text{ mm yr}^{-1}$  in tilled fields and  $0.065 \text{ mm yr}^{-1}$  in no-till fields (Montgomery 2007a).
- 8 This means that the rate of soil erosion from agricultural fields is between 360 and 16 times the natural
- 9 rate of soil formation. Climate change, mainly through the intensification of rainfall, may further
- 10 increase this rate unless land management is improved.

11 It is known that the land degradation occurs due to inadequate land management practices, often in 12 combination with unfavorable climatic resources. The stressful interaction between land surface and 13 atmosphere changes the surface energy budget. It is also reported that destructive utilisation of wild 14 life, plant production and destructive vegetation which affects the water cycle have profound impacts 15 on human life by contribution to land degradation (Wala et al. 2012; MA (Millennium Ecosystem Assessment) 2005). Recurring droughts coinciding with high temperatures, heat waves, is conducive to 16 17 bush-fires which have tremendous impact on land degradation Watkins (2005) and the recent example 18 from California). The trends of land degradation are alarming and it is essential to understand the 19 contribution of climate effects and human induced (Evans et al, 2004). Barrio et al. (2016) studied the 20 land degradation trends in the northwestern Maghred Drylands during 1998 to 2008 and found the 21 semiarid zones are highly vulnerable to land degradation. Schulz et al, 2011 reported that the controlling 22 factors of vegetation dynamics will be useful in predicting the land degradation trends. It is also reported 23 that the general trends for the native forest loss is mainly emerge from the predominant biophysical 24 conditions such as shifting the areas of cultivation, human density variations (Geist and Lambin 2002). 25 It is also interested to note that the abandoned crop lands in Chile turned to be regenerative for native 26 forests (Díaz et al. 2011). Dimobe et al. (2015) studied the driving factors of land degradation in the 27 wildlife reserve of Bontioli (West Africa) and reported the protected areas are threatened by land 28 degradation and deforestation. They also reported that the agricultural expansion and wood cutting 29 activities are the direct causes of land degradation and deforestation. Safirel and Adeel (2005) and 30 Stafford Smith et al. (2009) studied the dry land dynamics and found the increasing drought frequency, 31 food insecurity, poverty, migration and social disintegration are the driving indicators for the land 32 degradation. The impact on livestock production, irrigation and land cover reduction due to 33 demographic, technical and climate conditions led to the different syndromes of desertification 34 (Petschel-Held, et al. 1999; Reynolds et al. 2007). (Huber-Sannwald et al. 2012) reported the over 35 usage of land for several reasons for so many years changed the landscape of Amapola, Mexico. 36 Drylands are frequently experiencing droughts where in the biomass production and crop yields mainly 37 affect. Anthropogenic activities viz-a-viz over cultivation, overgrazing may also show significant 38 degradation of vegetation, thus land (Keller and Goldstein 1998). Hence, the trends in the land 39 degradation can be detected by the trends in vegetation dynamics (Barbosa et al. 2015), prolonged 40 deficit rainfall conditions (Stroosnijder 2007) and climate change and variability (Barbosa and Kumar 41 2012). (Madhu et al. 2015) used the Standardised Difference Vegetation Index (SDVI) to study the 42 drought conditions in North East Brazil and reported that the rainfall is an important parameter in 43 understanding the dynamics of vegetation. Increased fire weather-risk enhance the hot fires due to 44 accumulated dry highly flammable biomass that become susceptible to land degradation (Dube 2007). 45 Barbosa and Lakshmi Kumar (2012) stressed the importance of improving remote sensing capacities to 46 understand the long-term land degradation in the context of climate change and variability.

A survey on land degradation by (Graham 1992) over New South Wales, Australia reports the rill
 erosion in cropping lands, dry land and irrigation salinity in irrigation and induced soil acidity in pasture

lands, resulted the increased land degradation. As the agricultural production in the present years has been affected by the soil degradation, the Australian National Soil Research Development and Extension Strategy, noticed that the soil security will be of a major concern for future agricultural productivity in Australia. It is reported that the effect of soil acidification is about 50% of the cropping land (<u>Australia State of Environment, 2011</u>), the effect of soil carbon loss is about 40% to 60% over the Australian agricultural soil (Sanderman and Baldock 2010). (Koch et al. 2015) reported that future projections of climate such as high intensity rainfall events, increasing temperatures, prolonged drought

- 8 conditions will accelerate the land degradation in Australia. It is also reported that soil acidification,
- 9 compaction also affected the soil degradation in Australia (Lal 2001).

10 In North America, the soil degradation was mainly due to the catastrophic wind erosion accompanied 11 by the dust bowl during 1930s and it has become the soil-chemical degradation due to industrial processing during the latter half of the 20<sup>th</sup> century. Extracting minerals, coal, oil and gases through 12 13 mining causes the soil degradation and the mining has been drastically increased from 4.4 million ha 14 (Lal 2004) to 27 million ha (Nickerson et al, 2011) by the year 2007. Baumhardt et al. (2015) found 15 that the human induced causes to the soil degradation in North America are mainly viz a viz industrial 16 dislocation through mining and urban sprawl. The study pointed out that the continued expansion of 17 infrastructure such as hi-way development, construction of housing etc. Decomposition of soil organic 18 carbon is another threat to land degradation. The decomposition lead to loss of C from CO<sub>2</sub> and other 19 nutrients which will be insufficient to plant growth. (Baumhardt et al. 2015)found that in North 20 America, the forests were being converted to farm lands and as a result, the soil organic carbon content is only 505 at present. Ausubel et al. (2013) reported that the land capable of producing crops was 21 22 declined by 65% during the period 1961 to 2009 whereas the global population has been doubled during 23 the same period. Romero-sanchez et al. (2016) used the regional trend indicators with satellite data to 24 assess the land degradation in Mexico, They found that the net primary productivity and canopy covers 25 as the two indicators of vegetation status. (Barbosa and Kumar 2012) also used Normalised Difference 26 Vegetation Index (NDVI) to study the temporal dynamics of some portions of Brazil and found a strong

27 linkage with the climate variability.

Santibañez and Santibáñez 2007) found that 45% of the crop lands in South America and 74% in Meso
 America were degraded. For the agricultural practices, some temperate forests in Chile, Argentina and

30 Brazil have reduced to small patches. This stress on the ecosystems are due to the lack of good

agricultural practices and climatic fluctuations such as increase in climate variability, frequent droughts
 and floods. The major threat is on the biomes of Catnaga, Brazil and highlands of Puna and Amazon

- 32 and floods. 733 rain forest.
- It is reported by <u>FAO (2010)</u> that the total deforestation in Brazil is about 55.3 million ha, in Venezula is about 5.8 million ha and in Mexico, it is about 5.5 million ha during the period 1990 to 2010. This deforestation is mainly to convert the natural forests and shrubs in to the pastures. This over usage of forest land might be due to the extensive livestock grazing, illegal crop planting etc. <u>(Williarts et al.</u> 2014). The intensification of soil degradation due to climate change is one of the major concerns <u>(IPCC.</u>
- 39 <u>2014B).</u>

40 Jiang et al. (2014) studied the impact of climate change on land degradation in Mount Elgon region,

- 41 Uganda, and reported that the trends in land degradation are linked to the precipitation changes. They
- have studied the trends of land degradation from 2000 to 2012 and found that the annual mean soil lossshowed the fluctuations during the study period.

#### 44 **4.5.2** Forests

- 45 The lack of a consistent definition of forest degradation also affects the ability to establish estimates of
- 46 the rates or impacts of forest degradation because the drivers of degradation are not clearly defined.
- 47 The contribution of degradation to carbon emissions is thus uncertain, with estimates varying from 10%

1 (Houghton and Nassikas 2018) to nearly 70% of carbon losses (Baccini et al. 2017), although these two 2 estimates are not strictly comparable. The "10%" estimate refers to emissions from land-use change, 3 while the "70%" estimate refers to all changes in biomass (from both losses from land-use change and 4 gains from environmental factors). Asner et al. (Asner et al. 2004) estimated emissions from selective 5 logging in a portion of Amazonia. Baccini et al. (2017) found that degradation within forests accounted for 69% of the losses of forest biomass for the entire tropics. Pearson et al. (Pearson et al. 2017) defined 6 7 degradation as "a direct, human-induced decrease in carbon stocks in forests resulting from a loss of 8 canopy cover that is insufficient to be classed as deforestation" and estimated rates of gross emissions 9 for 74 developing countries from changes in canopy density. They estimated annual gross emissions of 10 2.1 billion tons of carbon dioxide, of which 53% were derived from timber harvest, 30% from wood 11 fuel harvest and 17% from forest fire (Pearson et al. 2017). Estimating gross emissions only, creates a 12 distorted representation of human impacts on forest carbon cycles. While there is no doubt that in most 13 developing countries the impacts of forest harvest for timber and fuel wood and land-use change 14 (deforestation) contribute gross emissions, it is also necessary to quantify net emissions, that is, the 15 balance of gross emissions and gross removals of carbon from the atmosphere through forest regrowth.

16 Current efforts to reduce atmospheric CO<sub>2</sub> concentrations can be supported by reductions in forest-

17 related carbon emissions and increases in sinks, which requires that the net impact of forest management

18 on the atmosphere be evaluated. Forest management and the use of wood products in GHG mitigation

strategies result in the changes in forest ecosystem C stocks, changes in harvested wood product (HWP)
 C stocks, and changes in emissions resulting from the use of wood products and forest biomass that

- C stocks, and changes in emissions resulting from the use of wood products and forest biomass that substitute for other emissions-intensive materials such as concrete, steel and fossil fuels (Nabuurs et al.
- 21 substitute for other emissions-intensive materials such as concrete, steel and rossin fuels (Nabuurs et al. 22 2007; Lemprière et al. 2013; Kurz et al. 2016). The net impact of these changes on GHG emissions and
- removals, relative to a scenario without forest mitigation actions needs to be quantified, (e.g. (Werner
- et al. 2010; Smyth et al. 2014; Xu et al. 2018)). Definitions of forest degradation, which focus only on
- et al. 2010; Smyth et al. 2014; Xu et al. 2018)). Definitions of forest degradation, which focus only on reductions in forest ecosystem C stocks can lead to conclusions about forest management impacts on
- the atmosphere that are incomplete because they do not quantify increases in C stocks in harvested
- 27 wood products or reductions of emissions in other sectors, that result from the use of wood products
- and bioenergy (Nabuurs et al. 2007; Lemprière et al. 2013; Kurz et al. 2016).

29 Assessments of forest degradation based on remote sensing of changes in canopy density or land cover, 30 (e.g. (Hansen et al. 2013; Pearson et al. 2017)) quantify changes in aboveground biomass C stocks and 31 require additional assumptions or model-bases analyses to also quantify the impacts on the other carbon 32 stocks defined by the IPCC, including belowground biomass, litter, woody debris and soil carbon. 33 Depending on the type of disturbance, changes in aboveground biomass may lead to decreases or 34 increases in other carbon pools, for example windthrow may result in losses in aboveground biomass 35 that are (initially) off-set by corresponding increases in dead organic matter carbon pools, while 36 deforestation will reduce all ecosystem carbon pools.

37 Impacts of deforestation and forest degradation, including forest management have resulted in carbon 38 stock reductions in global forests (Erb et al. 2017) relative to the hypothetical natural forest conditions. 39 However, the extent to which human activities have reduced the productive capacity of forest lands is 40 poorly understood. Moreover, as economies evolve, the patterns of land use and carbon stock changes 41 associated with human expansion into forested areas often include a period of rapid decline of forest 42 area and carbon stocks, recognition of the need for forest conservation and rehabilitation, and a 43 transition to more sustainable land management that is often associated with increasing carbon stocks, 44 (e.g.(Birdsey et al. 2006)). Developed and developing countries around the world are in various stages 45 of forest transition (Kauppi et al. 2018). Thus opportunities exist for sustainable forest management to 46 contribute to atmospheric carbon targets through avoidance of deforestation and degradation, forest 47 conservation, and enhancements of carbon stocks.

48

## **4.6** Projections of land degradation in a changing climate

2 Land degradation will be affected by climate change in both direct and indirect ways, and land 3 degradation will to some extent also feed back into the climate. The direct impacts are those in which 4 climate and land interact directly in time and space, for example increasing rainfall intensity may 5 exacerbate soil erosion. The indirect impacts are those where climate change impacts and land degradation are separated in time and/or space, for example if declining agricultural productivity due 6 7 to climate change impacts drive an intensification of agriculture elsewhere, which may cause land 8 degradation. Land degradation if sufficiently widespread may also feed back into the climate system by 9 either reinforce or balance ongoing climate change.

#### 10 **4.6.1 Direct impacts on land degradation**

There are two main levels of uncertainty in assessing the risks of future climate change induced land degradation. The first level, where uncertainties are comparatively low, is the changes of the erosive power of precipitation. The second level of uncertainties, and where the uncertainties are much larger, relates to the vegetation changes as a result of rainfall changes. The protective function of vegetation is crucial for erosion (Mullan et al. 2012; García-Ruiz et al. 2015b).

#### 16 4.6.1.1 Changes in erosion risk due to precipitation changes

17 The hydrological cycle is intensifying with increasing warming of the atmosphere (Trenberth 2011).

18 The intensification means that the number of heavy rainfall events is increasing while the total number

19 of rainfall events tends to decrease.

20 Modelling of changes in land degradation as a result of climate change alone is hard because of the 21 importance of local contextual factors. As shown above, actual erosion rate is extremely dependent on 22 local conditions, primarily vegetation (García-Ruiz et al. 2015b). Nevertheless, modelling of soil 23 erosion risks has advanced substantially in recent decades and such studies are indicative of future 24 changes in the risk of soil erosion while actual erosion rates will still primarily be determined by land 25 management. In a review article, Li & Fang (Li and Fang 2016) summarised 205 representative 26 modelling studies around the world where erosion models had been used in combination with down-27 scaled climate models to assess future (between 2030 to 2100) erosion rates. Almost all of the sites had 28 current soil loss rates above 1t ha<sup>-1</sup> (often assumed to be the upper limit for acceptable soil erosion) and 29 136 out of 205 studies predicted increased soil erosion rates. The percentage increase in erosion rates 30 varied between 1.2% to as much as over 1600%, whereas 49 out of 205 studies projected more than

31 50% increase.

32 Mesoscale convective systems (MCS), typically thunder storms, have increased markedly in recent 3-33 4 decades in the USA and Australia and they are projected to increase substantially (Prein et al. 2017). 34 Using a climate model with the ability to represent MCS Prein and colleagues were able to predict 35 future increases in frequency, intensity, and size of such weather systems. Findings include the 30% decrease in number of MCS of <40 mm h<sup>-1</sup>, but a sharp increase of 380% in the number of extreme 36 37 precipitation events of >90 mm h<sup>-1</sup> over the North American continent. The combined effect of 38 increasing precipitation intensity and increasing size of the weather systems implies that the total 39 amount of precipitation from these weather systems is expected to increase by up to 80% (Prein et al. 40 2017), which will substantially increase the risk of land degradation in terms of landslides, extreme 41 erosion events, flashfloods etc.

42 Using a comparative approach Serpa and colleagues (Serpa et al. 2015) studied two Mediterranean 43 catchments (one dry and one humid) using a spatially explicit hydrological model (SWAT) in 44 combination with land use and climate scenarios for 2071-2100. Climate change projections showed, 45 on the one hand, decreased rainfall and streamflow for both catchments whereas sediment export 46 decreased only for the humid catchment. Projected land use change, from traditional to more profitable,

- 1 on the other hand resulted in increase in streamflow. The combined effect of climate and land use
- 2 change resulted in reduced sediment export for the humid catchment (-29% for A1B; -22% for B1) and
- increased sediment export for the dry catchment (+222% for A1B; +5% for B1). Similar methods have
  been used elsewhere, also showing the dominant effect of land use/land cover for runoff and soil erosion
- 5 (Neupane and Kumar 2015).
- 6 A study of future erosion rates Northern Ireland, using a spatially explicit erosion model in combination 7 with downscaled climate projections (with and without sub-daily rainfall intensity changes), showed 8 that erosion rates without land management changes would decrease by 2020s, 2050s and 2100s 9 irrespective of changes in intensity, mainly as a result of a general decline in rainfall (Mullan et al. 10 2012). When land management scenarios were added to the modelling, the erosion rates started to vary 11 dramatically for all three time periods, ranging from a decrease of 100% for no-till land use, to an 12 increase of 3621% for row crops under annual tillage and sub-days intensity changes (Mullan et al. 13 2012). Again, it shows how crucial land management is for addressing soil erosion, and the important 14 role of rainfall intensity changes.

#### 15 4.6.1.2 Climate induced vegetation changes, implications for land degradation

Forests influence the storage and flow of water in watersheds (Eisenbies et al. 2007) and are therefore important for regulating how climate change will impact landscapes. Hence the ways in which forests are impacted by climate change and other dynamics, such as forest management, are keys to understanding future impacts on land degradation. Generally, removal of trees through harvesting or forest death (Anderegg et al. 2012) will reduce transpiration and hence increase the runoff during the

- 21 growing season. Management induced soil disturbance (such as skid trails and roads) will affect water
- 22 flow routing to rivers and streams (Eisenbies et al. 2007).
- 23 Climate change affects forests in both positive and negative ways. In high latitudes, a warmer climate 24 will increase water use efficiency and extend the growing seasons, while increasing levels of 25 atmospheric CO<sub>2</sub> will potentially increase vigor and growth (Allen et al. 2010). Negative impacts 26 dominate, however, and have already been documented (Bonan et al. 2008) and are predicted to increase 27 (Allen et al. 2010). Several authors have emphasised a concern that tree mortality will increase due to 28 climate induced physiological stress as well as interactions between physiological stress and other 29 stressors, such as insect outbreaks and wildfires (Anderegg et al. 2012; Sturrock et al. 2011; Bentz et 30 al. 2010; McDowell et al. 2011). Extreme events such as extreme heat and drought, storms, and floods 31 also pose increased risks to forests (Lindner et al. 2010).
- 32 Water balance of at least partly forested landscapes is to a large extent controlled by forest ecosystems.
- 33 This includes surface runoff, as determined by evaporation and transpiration and soil conditions, and
- 34 water flow routing (Eisenbies et al. 2007). Water use efficiency (i.e. the ratio of water loss to biomass
- 35 gain) is increasing with increased CO<sub>2</sub> levels (Keenan et al. 2013), hence transpiration is predicted to
- 36 decrease which in turn will increase surface runoff (Schlesinger and Jasechko 2014). Surface runoff is
- 37 an important agent in soil erosion
- 38 Rangelands are projected to change in complex ways due to climate change. Increasing levels of
- 39 atmospheric CO<sub>2</sub> stimulate directly plant growth and can potentially compensate negative effects from
- 40 drying by increasing rain use efficiency. But the positive effect of increasing CO<sub>2</sub> will be mediated by 41 other environmental conditions, primarily water availability but also nutrient cycling, fire regimes and
- 41 other environmental conditions, primarily water availability but also nutrient cycling, the regimes and 42 invasive species. Studies over the North American rangelands suggest for example that warmer and
- 42 dryer climatic conditions will reduce NPP in the southern Great Plains, the Southwest, and northern
- 44 Mexico, but warmer and wetter conditions will increase NPP in the northern Plains and southern Canada
- 45 (Polley et al. 2013).

#### 1 4.6.1.3 Changes of hydrological regimes

- In mountainous regions more precipitation tend to fall as rain instead of snow, and snow melts earlier
  in a warmer climate (Trenberth 2011). This is projected to alter hydrological regimes.
- 4 Changes in river runoff between different climate scenarios can be studied through hydrological models
- 5 in combination with climate scenarios and models. Comparisons of different hydrological models and
- 6 different climate models suggest that the variability in the runoff results is considerably larger between
- 7 climate models than the variability among hydrological models (Gosling et al. 2011; Teng et al. 2012).
- 8 Such studies in Australia predict a drier future for the Southeastern part of the continent and that the
- 9 hydrological response of reduced rainfall is amplified (Teng et al. 2012).

#### 10 4.6.1.4 Coastal erosion

- 11 Despite the uncertainty related to the responses of the large ice sheets of Greenland and west Antarctica,
- 12 climate change-induced sea level rise is largely accepted and represents one of the biggest threats faced
- by coastal communities and ecosystems (Nicholls et al. 2011; Cazenave and Cozannet 2014). With
- significant socio-economic effects, the physical impacts of projected sea-level rise, notably coastal
- 15 erosion, have received considerable scientific attention (Nicholls et al. 2011; Rahmstorf 2010). In
- different regions of the world, it has been found a relation between the rates of relative sea-level rise
- and coastal erosion or recession (Meeder and Parkinson 2018; Shearman et al. 2013; Savard et al. 2009;
   Nature et al. 2012)
- 18 Yates et al. 2013).
- 19 Rates of coastal erosion or recession will increase due to rising sea levels and in some regions also in 20 combination with increasing oceans waves (McInnes et al. 2011; Mori et al. 2010), lack or absence of
- sea-ice (Savard et al. 2009) and changing hurricane paths (Tamarin-Brodsky and Kaspi 2017). The
- respective role of the different climate factors in the coastal erosion process will vary spatially. Some
- studies have shown that the role of sea-level rise on the coastal erosion process can be less important
- that other climate factors, like wave heights, changes in the frequency of the storms, and the cryogenic
- 25 processes (Ruggiero 2013; Savard et al. 2009). Therefore, in order to have a complete picture of the
- 26 potential effects of sea-level rise on rates of coastal erosion, it is crucial to consider the combined effects
- 27 of the aforementioned climate controls and also the lithostratigraphy of the coast under study.

## 28 **4.6.2** Indirect impacts on land degradation

Indirect impacts of climate change on land degradation are difficult to quantify because of the many conflating factors. If global temperature increases beyond 3°C it will have negative yield impacts on all crops (Porter et al. 2014) which in combination with a doubling of demands by 2050 (Tilman et al. 2011), and increasing competition for land from the expansion of bioenergy (Schleussner et al. 2016) will exert strong pressure on agricultural lands.

## 34 4.6.2.1 Changing agricultural practices

35 Placeholder. To be completed

## 36 **4.7 Impacts of bioenergy provision on land degradation**

## 37 **4.7.1** Provision of bioenergy and negative emission technologies (NETs)

The most profound driver of change in land-use and land-cover in the coming decades is the expected provision of bioenergy. Most scenarios compatible with the goal of the Paris Agreement, to stay below 2°C, rely on large-scale deployment of negative emission technologies involving bioenergy (Schleussner et al. 2016; Smith et al. 2016a; Mander et al. 2017). However, many of the assumptions built into such scenarios and modelling results are insensitive to a wide range of real-world constraints related to land use, such as agricultural efficiency gains, land area requirement, crop yields, availability of crop residues, and infrastructure for transporting large quantities of biomass (Mander et al. 2017),

- the economic viability of the technologies (Faran and Olsson 2018), and the social premises for their
   deployment (Dooley and Kartha 2018).
- 3 Published scenarios for meeting the targets of the Paris Agreement include a wide range of requirements
- 4 (accumulated during the  $21^{\text{st}}$  century) for NETs, between 450 and 1000 GtCO<sub>2</sub> for 1.5°C and between
- 5 0 and 900 GtCO<sub>2</sub> for 2°C (Rogelj et al. 2015; Dooley and Kartha 2018). Estimates of the biophysical
- 6 possibilities of such amounts indicate a range of 370-480 GtCO<sub>2</sub>. Even this range must be considered
- 7 optimistic from a social and ethical point of view (Gough and Vaughan 2015).
- 8 [Discussion to be added: risks of increased land degradation through expansion of biomass production;
- 9 if possible, based on information of how much area, and where and. opportunities for biomass
- 10 production through rehabilitation of degraded land.]

### 11 **4.7.2** Reducing deforestation and forest degradation

12 Placeholder. To be completed

## 13 **4.8 Impacts of land degradation on climate systems**

14 (Coordinate with Ch2)

15 Land degradation processes have multiple links with the atmosphere that can translate into an array of

16 local to global effects on climate. These effects include those mediated by the fluxes of greenhouse

gases from the land to the atmosphere (i.e. biogeochemical effects), which are global, but also those affecting radiation fluxes and water cycling (i.e. biophysical effects) through albedo shifts, aerosol

18 affecting radiation fluxes and water cycling (i.e. biophysical effects) through albedo smits, aerosof 19 loading, evapotranspiration changes, or surface roughness modifications, which have both global and

20 local effects.

21 While Chapter 2 has its focus on land cover changes and their impacts on the climate system, this section

22 focuses on the influence of land degradation process (see Table 4.3.1) which may take place in

association or not to land cover changes. The effects of land degradation on  $CO_2$  and other greenhouse

- 24 gases as well as those on surface albedo and other physical controls of the global radiative balance are
- treated.

## 26 **4.8.1 Impacts on net CO<sub>2</sub> emissions**

27 Land degradation process with direct impact on soil and terrestrial vegetation have great relevance in 28 terms of  $CO_2$  exchange with the atmosphere given the magnitude and activity of these reservoirs in the 29 global C cycle. As the most widespread form of soil degradation, erosion detaches the surface soil 30 material which typically hosts the highest organic C stocks, favoring the mineralisation and release as 31 CO<sub>2</sub>. Laboratory experiments suggest that more than 20% of the organic C of transported material can 32 be released (Lal 2003). However, a substantial fraction of the eroded material may preserve its organic 33 C load in field conditions and, in occasions, even favor C sequestration through the burial of both the 34 transported material and the surface soils at the deposition location and or the (Quinton et al. 2010). In 35 this regard the "side-effects" of erosion at the affected sites are more likely to cause net CO2 emissions 36 through their indirect influence on soil fertility and the balance of organic C inputs and outputs,

37 converging with other non-erosive soil degradation processes such as nutrient depletion, compaction

and salinisation, which can lead to the same net C effects (see table 4.3.1)(van de Koppel et al. 1997).

- 39 As natural and human-induced erosion can result in net C storage on very stable buried pools at the
- 40 deposition locations, degradation in those locations has a high C-release potential. Coastal ecosystems
- 41 such as mangrove forests, marshes and seagrasses are a typical deposition location and their degradation
- 42 or replacement with other vegetation is resulting in a substantial C release (Pendleton et al. 2012), what
- 43 highlights the need for a spatially integrated assessment of land degradation impacts on climate that
- 44 considers in-situ but also ex-situ emissions.

1 Cultivation and agricultural management of cultivated land are particularly relevant in terms of global 2 CO<sub>2</sub> emissions. (To be completed after coordination with Chapter 2. This is also mentioned in section 3 4.10.4 on Perennial grains). Besides the initial pulse of  $CO_2$  emissions associated with the onset of 4 cultivation, soil protection and restoration practices such as conservation tillage and nutrient 5 replenishment can have net C benefits as long as they reverse soil degradation and favor its organic 6 matter build-up. The direct C-sequestration benefits of no-till practices (i.e. tillage elimination favoring 7 crop residue retention in the soil surface) appear uncertain after recent assessments (VandenBygaart 8 2016). Among soil fertility restoration practices, lime application for acidity correction can generate a 9 significant net CO<sub>2</sub> source (Bernoux et al. 2003). Land degradation processes in seminatural ecosystems driven by unsustainable uses of their vegetation such as overgrazing often lead to partial denudation 10 11 and reduced biomass stocks, causing net C releases from soils and plant stocks, yet the reverse arises in 12 the case of degradation processes leading to the woody encroachment or thicketization of grass-13 dominated systems Error! Reference source not found. (Maestre et al. 2009). Fire regime shifts in 14 wild and seminatural ecosystems are a degradation process in itself, with high impact on net C emission 15 and with underlaying interactive human and natural drivers such as burning policies (Van Wilgen et al. 2004), biological invasions (Brooks et al. 2009), and plant pest/disease spread (Kulakowski et al. 2003). 16 Some of this interactive processes affecting unmanaged forests have resulted in massive C release, 17 18 highlighting how degradation feedbacks on climate are not restricted to intensively used land but can

19 affect wild ecosystems as well (Kurz et al. 2008).

20 In this section we will attempt to calculate the reduction in C storage as a result of degradation, and also

21 the reduction in NPP or NEP as a result of degradation if the data exist (or if the global models would

22 agree - but we could at least make the point that these numbers are measured in Pg C (i.e. they are

23 meaningful in the context of the global climate system).

#### 24 **4.8.2** Impacts on non-CO<sub>2</sub> greenhouse gases

In agricultural land overfertilisation and poor nitrogen retention is a major source of  $N_2O$  to the atmosphere (Oertel et al. 2016), not only in-situ but also along the pathway of dissolved inorganic N transport by draining waters all the way to the dead-zones in the ocean. Current budgets of anthropogenically fixed nitrogen on the Earth System suggest that  $N_2O$  release from terrestrial soils and wetlands accounts for 10-15% of the inputs yet many gaps on further release along hydrological the hydrological pathway remain, with ocean emissions being a major aspect of concern (Schlesinger 2009).

32 Hydrological degradations processes, which are typically manifested at the landscape scale include both 33 drying (as in drained wetlands or lowlands) and wetting trends (as in waterlogged and flooded plains). 34 Drying of wetland and meadow creates intense pulses of mineralisation linked with high N2O release 35 (Morse and Bernhardt 2013; Norton et al. 2011). In the case of flooding of non-wetland soils, a 36 suppression of CO<sub>2</sub> release is typically out-compensated in terms of net greenhouse impact by enhanced 37 CH4 fluxes, that stem from anaerobiosis but are aided by the direct effect of extreme wetting on the 38 solubilisation and transport of organic substrates (Mcnicol and Silver 2014). Both wetlands 39 rewetting/restoration and artificial creation can produce intense pulses of CH4 release (Altor and Mitsch 40 2006; Fenner et al. 2011).

#### 41 **4.8.3** Albedo-related impacts

Among the physical effects of land degradation, surface albedo changes are those with the most evident impact on the net global radiative balance and net climate warming/cooling. In the case of forest degradation or elimination, the albedo impacts are highly dependent on the latitudinal/climatic belt to which they belong. In boreal forests the removal or degradation of the tree cover raises albedo (net cooling effect) as the reflective snow cover becomes exposed, what can overwhelm the net radiative effect of the associated C release to the atmosphere (Davin et al. 2010). This high compensation appear

- 1 also significant in temperate and subtropical dry forests in which radiation levels are higher and C stocks
- 2 smaller compared to their more humid counterparts (Houspanossian et al. 2013). Reciprocally, woody
- encroachment over highly reflective grasslands can introduce net warming effects though albedo cuts
   and fires on the other hand appear to have a long-lasting effect on albedo raises (Dintwe et al. 2017).
- Degradation processes affecting wild and semi-natural ecosystems such as fire regime changes, woody
- 6 encroachment, selective logging and overgrazing can trigger strong albedo changes before significant
- 7 biogeochemical shifts take place, in some cases these two types of effects have opposite signs in terms
- 8 of net radiative forcing, making their join assessment critical for understanding climate feedbacks
- 9 (Bright et al. 2015). Besides global the net global effects discussed above, albedo shifts can play a
- significant role on local climate, as exemplified by the effect of no-till agriculture reducing local heat
- 11 extremes in European landscapes (Davin et al. 2014).

## 12 **4.8.4 Other biophysical impacts**

Other Biophysical effects of degradation (heat exchange, water exchange, cloudiness shifts, localconvective activity)

## 15 **4.8.5 Integrating multiple global impacts**

- 16 Need for full accounting, difficulty of global/local trade-offs
- 17

## 18 **4.9** Impacts of climate-related land degradation on people and nature

19 Unravelling the impacts of climate-related land degradation on people and nature is highly complex. 20 This complexity is due to the interplay of multiple social, political, cultural, and economic factors which 21 shape the ways in which social-ecological systems respond (Morton 2007). Consequently, attribution 22 of the impacts of *climate-related land degradation* on people and nature is rarely undertaken within the 23 literature, with climate often not distinguished from any other driver of land degradation. Climate is 24 nevertheless frequently noted as a risk multiplier for land degradation and is one of many stressors 25 people live with, respond to and adapt to in their daily lives (Reid and Vogel 2006). Climate change is 26 considered to exacerbate land degradation and potentially accelerate it due to heat stress, drought, 27 changes to evapotranspiration rates and biodiversity, as well as resulting from changes to environmental 28 conditions that allow new pests and diseases to thrive (Reed and Stringer 2016). In general terms the 29 climate (and climate change) can increase human and ecological communities' exposure and sensitivity 30 to land degradation, with land degradation then leaving livelihoods more sensitive to the impacts of 31 climate change and extreme climatic events. If human and ecological communities are exposed and 32 sensitive and cannot adapt, they can be considered vulnerable, while if they are exposed, sensitive and 33 can adapt, they may be considered resilient.

## 34 **4.9.1** Poverty, livelihood and vulnerability impacts of climate related land degradation

Poverty is multidimensional and includes a lack of access to the whole range of capital assets that can be used to pursue a livelihood. Poverty also contributes to vulnerability, while vulnerability to climate change can deliver outcomes that exacerbate poverty (Eriksen, Siri and O'Brien 2007). However, poverty and vulnerability do not always mutually reinforce in the same way. Those who are vulnerable are not necessarily in poverty; and those living in poverty can exhibit heterogeneous patterns of vulnerability, with failure to secure wellbeing and livelihood outcomes taking a variety of different forms.

Livelihoods constitute the capabilities, assets, and activities that are necessary to make a living
(Chambers and Conway 1992; Olsson et al. 2014). The sustainable livelihoods framework (Chambers
and Conway 1992) is commonly employed to understand how specific actions may support livelihood

improvement in an overall attempt to reduce poverty, and to understand how elements of the vulnerability context (the wide range of trends, trajectories, shocks and stresses operating over multiple time frames) can exacerbate poverty. Vulnerability can be assessed in many different ways, at different scales, using different indicators, taking into account specific vulnerability (in relation to identified drivers) or overall vulnerability (Vincent and Cull 2014). Generally, vulnerability is considered to be a function of exposure, sensitivity and adaptive capacity. Spatially and temporally, the impacts of land degradation will vary under a changing climate, leading some communities and ecosystems to be more

8 vulnerable or more resilient than others under different scenarios. Even within communities, some

9 groups such as women and the youth are often more vulnerable than others.

10 Climate and land degradation can both affect poverty and vulnerability through their threat multiplier

- 11 effect. Often the geographical locations experiencing degradation are the same locations that are directly
- 12 affected by poverty and vulnerability and are also affected by extreme events linked to climate change
- and variability. Altieri et al (Altieri and Nicholls 2017) however note that due to the globalised nature

of markets and consumption systems, the impacts of changes in crop yields linked to climate related

15 land degradation (manifest as lower yields) will be far reaching, beyond the sites and livelihoods

16 experiencing degradation. Despite these teleconnections, farmers living in poverty in developing

countries will be especially vulnerable due to their exposure, dependence on the environment for incomeand limited options to engage in other ways to make a living (Rosenzweig and Hillel 1998).

Although livelihood assessments often focus on a single snapshot in time, livelihoods are dynamic and people alter their livelihood activities and strategies depending the on internal and external stressors to

21 which they are responding (O'Brien et al. 2004). When certain livelihood activities and strategies

become no longer tenable as a result of land degradation, it can have further effects on issues such as

- migration (Lee 2009), as people seek to reduce their vulnerability and adapt by moving (see 4.8.5); and
- 24 conflict (see 4.8.6), as different groups within society compete for scarce resources, sometimes through
- 25 non-peaceful actions. Both migration and conflict can lead to land use changes elsewhere that further

26 fuel climate change through increased emissions as a result of for example, land use change.

27 Some authors (Okpara et al. 2016a,b) note that a vulnerability lens can be a useful way to understand 28 the impacts of environmental and social changes taking place, allowing a focus on livelihood systems 29 and the interlinkages between poverty, vulnerability, livelihoods and environmental changes. A large 30 body of literature is focused on understanding the livelihood and poverty impacts of degradation 31 through a focus on subsistence agriculture, where farms are small, under traditional or informal tenure 32 and where exposure to environmental (including climate) risks is high (Morton 2007). In these 33 situations, the poor lack access to assets (financial, social, human, natural and physical) and in the 34 absence of appropriate institutional supports and social protection, this leaves them sensitive and unable 35 to adapt, so a vicious cycle of poverty and degradation can ensue.

Methodologically, timeline approaches can be useful in unpacking the links between climate, land degradation and other livelihood impacts over specific temporal scales. For example, research in Bellona, in the Solomon Islands in the south Pacific (Reenberg et al. 2008) has examined event-driven

impacts on livelihoods, taking into account weather events as one of many drivers of land degradation

40 and links to broader land use and land cover changes that have taken place (Figure 4.4).

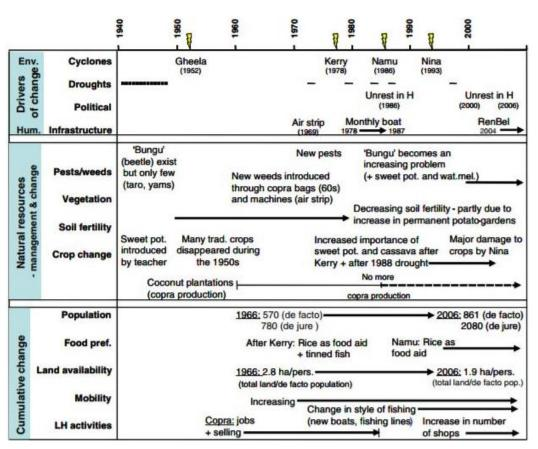


Figure 4.4 Coupled human-environment timelines of Bellona, 1940s to 2006. Source: Group interviews with selected households from the general HH-questionnaire (Reenberg et al. 2008).

3

1 2

5 In identifying ways in which these interlinkages can be addressed, (Scherr 2000) observes that key 6 actions that can jointly address poverty and environmental improvement often seek to increase access 7 to natural resources, enhance the productivity of the natural resource assets of the poor, and to engage 8 stakeholders in addressing public natural resource management issues. In this regard, it is increasingly 9 recognised that those suffering from and vulnerable to land degradation and poverty need to have a 10 voice and play a role in the development of solutions, especially where the natural resources and 11 livelihood activities they depend on are further threatened by climate change.

#### 12 **4.9.2 Food Security**

13 How and where we grow food compared to where and when we need to consume it is at the crux of 14 issues surrounding land degradation, climate change and food security, especially because more than 15 75% of the global land surface (excluding Antarctica) faces rain-fed crop production constraints 16 (Fischer et al. 2009). Taken separately, knowledge on land degradation processes and human-induced 17 climate change has attained a great level of maturity. However, their combined effects on food security, notably food supply, remain underappreciated (Webb et al. 2017). Just a few studies have shown how 18 19 the interactive effects of the aforementioned challenging, interrelated phenomena can impact crop 20 productivity and hence food security and quality (Karami et al. 2009; Allen et al. 2001; Högy and 21 Fangmeier 2008). Along with socio-economic drivers climate change accelerates land degradation due 22 to its influence on land use systems (Millennium Assessment 2005; UNCCD 2017), potentially leading 23 to a decline in agri-food systems, particularly on the supply side. Increases in temperature and changes in precipitation patterns are expected to have impacts on soil quality, including nutrient availability and 24 25 assimilation (St.Clair and Lynch 2010). Those climate-related changes are expected to have net negative

1 impacts on agricultural productivity, particularly in tropical regions. Anticipated supply side issues

linked to land and climate relate to biocapacity factors (including e.g. whether there is enough water to
 support agriculture); production factors (e.g. chemical pollution of soil and water resources or lack of

support agriculture); production factors (e.g. chemical pollution of soil and water resources or lack of
 soil nutrients) and distribution issues (e.g. decreased availability of and/or accessibility to the necessary

diversity of quality food where and when it is needed) (Stringer et al. 2011). Climate sensitive transport

6 infrastructure is also problematic for food security, and can lead to increased food waste, while poor

7 siting of roads and transport links can lead to soil erosion and forest loss, further feeding back into

8 climate change.

9 Over the past decades, crop models have been useful tools for assessing and understanding of climate 10 change impacts on crop productivity and food security (Rosenzweig et al. 2014; White et al. 2011). Yet, 11 the interactive effects of soil parameters and climate change on crop yields and food security remain 12 limited, with few studies assessing how they play out in different economic and climate settings (e.g. 13 Sundström et al. 2014). Similarly, there have been few meta-analyses focusing on the adaptive capacity 14 of land use practices such as conservation agriculture in light of climate stress (see e.g. (Steward et al. 15 2018). To be sustainable, any initiative aiming at addressing food security - encompassing supply, 16 diversity and quality - must take into consideration the interactive effects between climate and land 17 degradation in a context of other socio-economic stressors. Such socio-economic factors are especially 18 important if we look at demand side issues too, which include lack of purchasing power, competition 19 in appropriation of supplies and changes to per capita food consumption (Stringer et al. 2011). Lack of 20 food security, combined with lack of livelihood options, is often an important manifestation of 21 vulnerability, and can act as a key trigger for people to migrate. In this way, migration becomes an

22 adaptation strategy.

#### 23 **4.9.3** Impacts of climate-related land degradation on migration

Land degradation may trigger competition for scarce natural resources potentially leading to migration and/or conflict. However, linkages between land degradation and migration occur within a larger context of multi-scale interaction of environmental and non-environmental drivers and processes, including resettlement projects, search for education and/or income, land shortage, political turmoil, and family-related reasons (McLeman 2017). Consequently, impacts of land degradation on migration are largely context-specific and vary across the globe.

30 One of the global ecosystems that is particularly prone to climate-related land degradation is drylands, 31 which is mainly because of its fragile ecological conditions (UNCCD 2017). A significant share of 32 existing studies on land degradation and migration – particularly in drylands – focuses on the effect of 33 rainfall variability and drought and shows how migration serves as adaptation strategy (Piguet et al. 34 2018; McLeman 2017). For example, in the dry Ethiopian highlands severe soil erosion and forest 35 degradation is a major environmental stressor which is amplified by re-occurring droughts, with 36 migration being an important adaptation strategy (Morrissey 2013). In the humid tropics, land 37 degradation, mainly as a consequence of deforestation, has been a reported reason for people leaving 38 their homes during the Amazonian colonisation (Hecht and B. 1983) but was also observed more 39 recently, for example in Guatemala (López-Carr 2012). In contrast, in Equator migration increased with 40 land quality, likely because increased land production was invested in costly forms of migration (Gray 41 and Bilsborrow 2013). These mixed results illustrate the complex, non-linear relationship of land degradation-migration linkages and suggest explaining land degradation-migration linkages requires 42 43 considering a broad socio-ecological embedding.

In many corners of the world it is commonplace for household members to migrate seasonally,
 temporarily or permanently to diversify income sources and raising funds that can be invested in their

46 home land to secure or improve livelihood outcomes. Remittances therefore may provide a vital lifeline

- 47 for many households that are suffering from land degradation, with the financial support provided
- 48 helping to increase wealth (Lambin and Meyfroidt 2011). Studies have shown that remittances help to

1 slow down degradation and contribute to recovering degraded land (Hecht and Saatchi 2007), yet, may

also lead to an expansion of land use (Davis and Lopez-Carr 2014), potentially contributing to
(additional) land degradation. Again, these mixed results demonstrate the complexity of land
degradation-migration linkages and suggest that recovery of degraded land in the context of migration
may require governmental interventions.

6 In addition to people moving away from an area due to "lost" livelihood activities, climate related land 7 degradation can also reduce the availability of livelihood safety nets – environmental assets that people 8 use during times of shocks or stress. For example, Barbier (Barbier 2000) notes that wetlands in north-9 east Nigeria around Hadejia–Jama'are floodplain provide dry season pastures for seminomadic herders, 10 agricultural surpluses for Kano and Borno states, groundwater recharge of the Chad formation aquifer 11 and 'insurance' resources in times of drought. The floodplain also supports many migratory bird 12 species. As climate change and land degradation combine, delivery of these multiple services can be 13 undermined, particularly as droughts become more widespread, reducing the utility of this environment 14 as a safety net for people and wildlife alike.

#### 15 **4.9.4 Impacts of climate-related land degradation on conflict**

The relationships between land degradation, drought and conflict are highly controversially debated among scientists with the recent conflict in Syria further fuelling these debates (Selby et al. 2017a,b; Seager et al. 2017; Hendrix 2018). Much of the existing studies on natural resource degradation and conflict focuses on the effect of rainfall variability, drought and water scarcity and analyses their contribution to conflicts.

- 21 Early studies conducted in Africa hint at a significant causal link between land degradation and violent
- 22 conflict (Homer-Dixon et al. 1993). For example, Val Percival & Homer-Dixon (Percival and Homer-
- 23 Dixon 1995) identified land degradation as one of the drivers of the crisis in Rwanda in the early 1990ies
- 24 which allowed radical forces to stoke ethnic rivalries. With respect to the Darfur conflict some scholars
- and UNEP concluded that land degradation, together with other environmental stressors, constitute a
- major security threat for the Sudanese people (Byers and Dragojlovic 2004; Sachs 2007; UNEP 2007).
   Recent studies show mixed results, yet, in many instances suggesting that climate change can increase
- Recent studies show mixed results, yet, in many instances suggesting that climate change can increase
   the likelihood of civil violence if certain context factors are present (Scheffran et al. 2012; Benjaminsen
- et al. 2012). In contrast, Raleigh (Raleigh and Urdal 2007) found in a global study that land degradation
- 30 is a weak predictor for armed conflict. As such, studies addressing possible linkages between climate
- 31 change a key driver of land degradation and the risks of conflict have yielded contradictory results
- 32 and it remains largely unclear whether land degradation resulting from climate change leads to conflict
- 33 or cooperation (Salehyan 2008; Solomon et al. 2018).
- Land degradation-conflict linkages can be bi-directional. Research suggests that households experiencing natural resource degradation often, although not always, engage in migration for securing livelihoods (Kreamer 2012), which potentially triggers land degradation at the destination leading to conflict there (Kassa et al. 2017). While this indeed holds true for some cases it may not for others given the complexity of processes, contexts and drivers. Where conflict and violence do ensure, it is often as a result of a lack of appreciation for the cultural practices of others.
- 39 a result of a lack of appreciation for the cultural practices of others.

#### 40 **4.9.5** Impacts of climate-related land degradation on cultural practices

The nature of land-based practices, such as farming and forestry, are often closely linked to cultural
practices. Forests in particular often have cultural and spiritual values (Bhagwat et al. 2017; Bhagwat
and Rutte 2006). Although there are many drivers of deforestation and forest degradation, climate

44 change stresses on agricultural land is one contributor (Dissanayake et al. 2017). The rate of

- 44 change stresses on agricultural land is one controlitor (Dissanayake et al. 2017). The late of 45 deforestation and conversion of land for farming is significantly lower in sacred forests, for example,
- 46 in countries as diverse as Ethiopia and China (Daye and Healey 2015; Brandt et al. 2015).

1 Studies on resolving the long-term and structural problems created by climate- related land degradation

- 2 have revealed that the loss of cultural identity and heritage is a significant impact in a variety of contexts.
- Bush encroachment in Kalahari rangelands in southwest Botswana has adversely affected the forage
- availability and production of cattle, which play a central role in Batswana culture (Reed and Stringer
   2016; Reed 2005). In Swaziland, droughts followed by heavy rainfall events cause soil erosion and loss
- of soil fertility and this land degradation is considered a threat to Swazi culture, in which soil has cultural
- and spiritual value (Stringer and Reed 2007). The indicators for cultural impacts of climate-related land
- 8 degradation vary regionally due to differences in climate, culture, soil and ecology in different parts of
- 9 the world. In Australia the increasing frequency of drought and its effect on productivity of land has
- 10 increased the levels of farmer suicide, particularly among men (Alston 2011) but ultimately affecting
- 11 whole communities. Some positive trends have nevertheless emerged from the situation: recognition of
- 12 the importance of managing land degradation and the need to adapt to climate change has galvanised
- community action by local land care groups, undertaking for example, revegetation projects,
   counteracting to some extent the negative social impacts of climate related land degradation.
- 15 The nature of people's relationship with land is also determined by gender norms. Where land-based
- 16 livelihoods are concerned, typically men have privileged control over the benefits from production (for
- 17 example in terms of commercialisation), whilst women are responsible for household reproduction and
- ensuring food security, although the socially constructed norms and behaviors expected by men and
   women differ from place to place (Carr 2008; Doss 2002; Gladwin et al. 2001; Bryceson 1995; Dixon
- women differ from place to place (Carr 2008; Doss 2002; Gladwin et al. 2001; Bryceson 1995; Dixon
  1982). This is both reflected in, and reinforced by, gender differences in land tenure that are pervasive
- in the development world (e.g. (Agarwal 2003). However, it is not just gender but also other social
   identifiers that play a role such that in Malawi age was found to be as important as gender in
- determining access to land (Carr and Thompson 2014). An intersectional approach to analysis is thus
- now preferred to a binary dichotomy between men and women, recognising that it is the intersection of
- 25 many social identifiers that creates the norms that govern practices and, thus, in turn the effects of land
- 26 degradation (Djoudi et al. 2016; Thompson-Hall et al. 2016).
- 27 Gender norms around access to, and use of, land also determine the nature of effects of climate-driven 28 degradation and the nature of adaptation to it (Djoudi and Brockhaus 2011). Implicit assumptions also 29 tend to prioritise technological solutions to adapt to climate change, which are better aligned to men 30 than women (Alston 2013). Solutions to climate-related land degradation also often mean moving away 31 from unproductive land and seeking alternative income sources, which also typically preference men, 32 leaving women burdened by additional household tasks if they are left behind by migration (Alston and 33 Whittenbury 2011). There is increasing recognition that land management plans and actions should be 34 designed in a participatory process, involving local people and incorporating local knowledge and
- culture, to enhance effectiveness and ensure gender-responsiveness of efforts to address land
   degradation under climate change (Armesto et al. 2007; Altieri and Nicholls 2017).

## 37 **4.9.6** Impacts of climate-related land degradation on nature

38 One example of climate interacting with human activities and other stressors to deliver land degradation 39 impacts which then feed back into nature (in this case causing climate impacts) comes from the Aral 40 Sea in Central Asia. The Aral Sea is found between southern Uzbekistan and northern Kazakhstan and 41 was previously the fourth largest saline lake on Earth (Izhitskiy et al. 2016). Large-scale irrigation 42 investments under the governance of the USSR led to substantial drying of the Sea, leaving land exposed 43 to water and wind erosion, following initial increases in land productivity due to irrigation. As the lake 44 levels diminished, dust entrainment increased and was deposited in other areas. Much of this dust was 45 contaminated with pesticides used during the successful cropping years. Human health impacts from 46 this have been stark, with the area experiencing high rates of tuberculosis, anaemia, kidney and liver 47 disease, respiratory infections, allergies and cancer. Whish-Wilson (2002) estimated that 3.5 million 48 people have been affected by the drying of the Aral Sea and the wider land degradation impacts it caused. The climate has also been affected. Land next to large water bodies is usually warmer in winter
 and cooler in summer than land further away (Reed and Stringer 2016). As the Aral Sea shrunk, the

climate became more extreme, with resulting drier, shorter summers and longer, colder winters. In turn

4 this has reduced growing seasons and rangeland productivity and had negative impacts on livelihoods.

5 This example demonstrates the close relationship not just between people and environment but between

6 people, land degradation and nature (in this case climate).

7 Other feedbacks between climate related land degradation on nature relate to amplified impacts of 8 extreme events on the environment. For example, mangroves, which are found in 123 countries around 9 the world, are being degraded at a phenomenal rate, with 20-35% of global mangrove area lost since 10 1980 (Polidoro et al. 2010). This forest degradation leaves coastlines largely unprotected as mangroves 11 act as 'first line' defences. As the frequency of hurricanes, storms and typhoons increases with climate 12 change, greater areas of land are threatened by storm surges. In turn, this can exacerbate degradation 13 issues such as saline intrusion and erosion.

14 There are similar multidirectional relationships between climate, land degradation and fire, with

changes to the patterns of land degradation affecting the susceptibility of an area to fire, whilst occurrence of fire can shape the quality of the land. These interlinkages may be further amplified under

future land use change and climate scenarios (Bajocco et al. 2010), as soil, vegetation, climate, fire

- relationships are disrupted. This impacts upon aspects such as biodiversity, biomass, soil erosion,
- 19 landscape productivity and therefore the land quality status of the affected area (Shakesby et al. 2007).

20 The literature contains lots of information about the role of biodiversity in helping to mitigate and 21 reduce the impacts of climate change and land degradation, including climate related land degradation. 22 In general, both climate change and land degradation have similar effects on biodiversity, leading to 23 simplified ecosystems and an increased ratio of generalist species to specialists (Clavel et al. 2011) as 24 well as losses in genetic diversity. In turn, simplification of ecosystems can reduce environmental safety 25 nets available to people during times of environmental stress. Research suggests that the more 26 biodiverse agroecosystems are, the lower the impacts of extreme events on those systems (Altieri and 27 Nicholls 2017) and therefore the less vulnerable systems are to climate driven degradation. This is partly 28 attributed to additions of organic matter which improve below ground biodiversity, creating good 29 conditions for plant roots, improving soil water retention capacity and enhancing drought tolerance, 30 while also improving infiltration/reducing erosive runoff (Liniger et al. 2007), while also supporting 31 redundancy and wider tolerance amongst the broader genotypes present in more biodiverse farms. This 32 reduces exposure of the land to degradation processes that are caused primarily due to climatic factors. 33 More diverse cropping systems can also improve resilience and act as a buffer to climate variability and 34 extreme events. Crop diversification further supports suppression of pest outbreaks and reduces

35 pathogen transmission, both of which may worsen under climate scenarios of the future (Lin 2011).

Sustaining biodiversity within agricultural systems can boost the delivery of ecosystem services such as pollination, essential for the successful production of many food crops. The literature highlights the combined challenges of intensifying land use (and subsequent degradation, especially of forest areas), climate change and the spread of alien diseases and species as key threats to pollinators (Vanbergen and Initiative 2013). Land degradation in the form of habitat loss, combined with climate change, is also

41 highlighted as problematic for natural enemies of agricultural pests (Thomson et al. 2010).

### 42 **4.10** Addressing/targeting land degradation in the context of climate change

#### 43 **4.10.1** Actions on the ground to address land degradation

44 Placeholder. Section in progress.

#### 1 **4.10.2** Higher-level responses to land degradation

2 Placeholder. Section in progress.

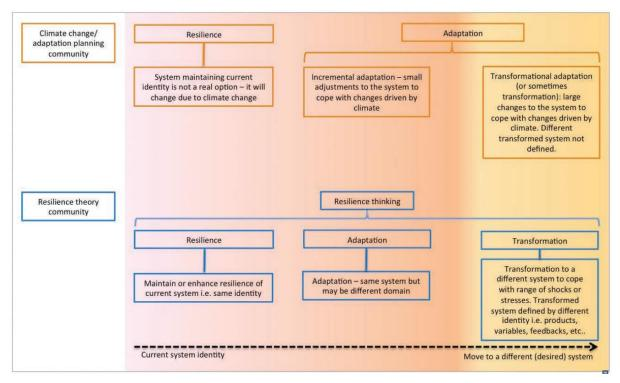
## 4.10.3 Contributions of land restoration and rehabilitation to mitigation of climate change

- 5 Placeholder. Section in progress.
- 6

#### 7 **4.10.4 Resilience and tipping points**

Resilience refers to the capacity of a system, such as a farming system, to absorb disturbance (e.g. 8 9 drought, conflict, market collapse), and recover, to retain the same identity. It can be described as 10 "coping capacity". The disturbance may be a shock - sudden events such as a flood or disease epidemic 11 - or it may be a trend that develops slowly, like a drought or market shift. Resilience as an analytical 12 lens is particularly strong in ecology and related research on natural resource management while in the 13 social sciences the use of resilience for studying social and ecological interactions is contested (Cote 14 and Nightingale 2012; Olsson et al. 2015; Cretney 2014; Béné et al. 2012). Further description of the 15 debate will be added.

- 16 The shocks and trends anticipated to occur due to climate change are likely to exacerbate risk of land 17 degradation; assessing and enhancing resilience to climate change is a critical component of designing 18 sustainable land management strategies.
- 19 Figure 4.5 illustrates how resilience and the related terms adaptation and transformation are used 20 differently by different communities. The relationship and hierarchy of resilience with respect to 21 vulnerability and adaptive capacity are also debated, with different perspectives between the disaster 22 management, and global change communities, (e.g. (Cutter et al. 2008). These differences in usage need 23 not inhibit the application of "resilience thinking" in managing land degradation; researchers using 24 these terms, despite variation in definitions, are applying the same fundamental concepts to inform 25 management of human-environment systems, to maintain or improve the resource base, and sustain 26 livelihoods. Applying resilience concepts involves using understanding of the key variables, 27 relationships and vulnerabilities of the system; knowledge of the thresholds or tipping points beyond 28 which the system may transition to an undesirable state; and devising management strategies to steer 29 away from thresholds of potential concern, thus facilitating long-lasting environmental and production
- 30 benefits.



1

Figure 4.5 Usage of the terms resilience, adaptation and transformation by the climate change adaptation
 and ecological resilience communities Source: (O'Connell et al. 2016).

A threshold is a non-linearity between a controlling variable and system function, such that a small change in the variable causes the system to shift to an alternative state (e.g. ground cover threshold below which pasture shifts to low productivity state). Studies have identified various biophysical and socio-economic thresholds in different land use systems – see Box 4.1

8 In managing land degradation, it is important to assess the resilience of the existing system, and the 9 proposed management interventions. It may be beneficial to enhance resilience of the existing system, 10 or if the existing system is in an undesirable state or considered unviable under expected climate trends, 11 it may be more useful to promote adaptation or even transformation to a different system that is more 12 resilient to future changes. For example, in irrigation areas where water shortages are increasingly 13 likely, measures could be implemented to improve water use efficiency, for example by establishing 14 drip irrigation systems for water delivery, but transformation to pastoralism or mixed dryland 15 cropping/livestock production may be more sustainable in the longer term, at least for part of the area.

The essential features of a resilience approach to management of land degradation under climate change are (adapted from (O'Connell et al. 2016; Simonsen et al. 2014):

- Primacy of "systems thinking" Systems thinking is based on understanding of relationships between the elements of the targeted social-ecological system, the valued products and services delivered by the system, key controlling variables and feedback loops. It identifies the fundamental "slow variables" such as soil organic matter content, that influence the state of the system and respond gradually to change. It identifies non-linear responses thresholds and cross-scale interactions. Systems thinking aids the identification of the key drivers of land degradation. It allows trade-offs and synergies to be recognised and managed.
- Focus on avoiding crossing thresholds that lead to an undesirable state, by assessing current condition and trajectory, and proximity to thresholds; identifying the key determinants or controlling variables of resilience in the system, and how management can influence them; managing to enhance 'specified resilience" (to anticipated climate change including slowly changing variables and extreme climate events) and general resilience (promote improved

4

17

coping capacity through education, public health, gender equity, equality in power, secure land
 tenure; diversity in land use at landscape scale; agrobiodiversity at farm scale).

- Articulation of the theory of change, that specifies the intended impact pathways for interventions planned to manage land degradation.
- Management of land according to its identified land potential, which reflects inherent land and
   soil features aligned with key ecosystem functions, and determines the inherent, long-term
   capacity of the land to sustainably generate ecosystem services (UNEP 2016).
- Monitoring suitable indicators of resilience. While there are some broadly applicable indicators of general resilience, there is no single globally-relevant indicator of resilience of land management systems (O'Connell et al. 2015). For example, connectivity of transhumance routes is likely to be a key indicator for communities relying on seasonal movement of grazing livestock, while maintenance of soil carbon could be a key indicator for cropping systems. Indicators of resilience should be identified for each context, based on knowledge of the key variables, risks and thresholds.
- Effective stakeholder engagement, applying participatory approaches to land use decision making; design of land management strategies; collection and interpretation of monitoring data.
  - Application of adaptive management based on results of monitoring and new research.
- Effective knowledge management with emphasis on learning, integrating indigenous, local, and traditional knowledge, applying "triple loop learning", where the first learning loop can lead to incremental changes in routine actions, the second leads to revisiting underlying assumptions, and the third may influence underlying values and core beliefs (Stafford Smith et al. 2009).

#### **Box 4.1: Examples of documented thresholds**

(*medium confidence*) 50% ground cover (living and dead plant material and biological crusts) is a recognised threshold for dryland grazing systems (e.g. (Tighe et al. 2012); below this threshold infiltration rate declines, risk of erosion causing loss of topsoil increases, a switch from perennial to annual grass species occurs and there is a consequential sharp decline in productivity. This shift to a lower-productivity state cannot be reversed without significant human intervention.

limited evidence: above 20% deforestation, reduction of rainfall and forest resilience (measured as the probability of high tree-cover in function of the rainfall regime) in the southwestern Amazon forest (Zemp et al. 2017).

There is high agreement that in the humid tropics, soil loss is considerably higher in bare soils such as cropland in fallow (erosion rate is one-150th in forest, also substantially reduced in grassland (Labrière et al. 2015). Of most relevance to land management, soil erosion was reduced by 99% where conservation practices were employed (e.g. no-till farming, mulch and hedgerows) compared to recently planted crops with no conservation measures. Thus, when establishing crops or plantations, ground cover should be restored and/or maintained using mulches or cover crops (Labrière et al. 2015).

(*limited evidence – one paper*) Soil erosion in coffee grown under shade trees: threshold for erosion is 60-65% litter cover (Blanco Sepúlveda and Aguilar Carrillo 2015).

Closed forest to savannah or grassland: transition resulting from the combined pressure of water limitations and fire disturbance frequency: if fire is too frequent trees do not reach reproductive maturity and post-fire regeneration will fail; similarly reduced rainfall / increased droughts prevents successful forest regeneration (Reyer et al. 2015; Thompson et al. 2009).

Other examples: die-back caused by drought; bark beetle attack caused by warmer winters

#### 1 4.10.5 Barriers to implementation and "limits to adaptation"

- 2 Placeholder. Section in progress.
- 3

#### 4 **4.11 Hotspots and case-studies**

# 4.11.1 The role of urban green infrastructure in land degradation, climate change adaptation and mitigation

7 Over half the world's population lives in towns and cities, a proportion that is predicted to increase to about 70% by 2050 (United Nations 2015). This rapid urbanisation is a severe threat to land and the 8 9 provision of ecosystem services (Seto et al. 2012). However, as cities expand, the avoidance of land 10 degradation, or the maintenance/enhancement of ecosystem services is rarely considered in planning 11 processes as economic development and the need for space for construction is prioritised. This can 12 result in the degradation of existing agricultural areas and natural or semi-natural ecosystems both 13 within and outside of urban areas. For instance, urban areas are characterised by extensive impervious 14 surfaces. Degraded, sealed soils beneath these surfaces do not provide the same quality of water 15 retention as intact soils. Urban landscapes comprising 50-90% impervious surfaces can therefore result in 40-83% of rainfall becoming surface water runoff (Pataki et al. 2011). With rainfall intensity 16 17 predicted to increase in many parts of the world under climate change (The Royal Society 2014) this 18 issue is only likely to get worse. Urbanisation, land degradation and climate change are therefore 19 strongly interlinked, suggesting the need for common solutions (Reed and Stringer 2016).

- There is now a large body of research and application demonstrating the importance of retaining urban green infrastructure (UGI) for the delivery of multiple ecosystem services (DG Environment News Alert Service 2012; Wentworth 2017) and as an important tool to mitigate and adapt to climate change. UGI can be defined as all green elements such as parks, public greenspaces, green corridors, street trees, urban forests, green roofs/walls and private domestic gardens (Tzoulas et al. 2007); a definition often
- extended to include 'blue' infrastructure, such as rivers, lakes, swales and other water drainage features.
- 26 Through retaining vegetation, revegetating previous developed land or using integrating vegetation into
- buildings in the form of green walls and roofs, UGI can play a direct role in mitigating climate change
- 28 through carbon sequestration, even though, compared to overall carbon emissions from cities, this effect
- 29 is comparatively small. Given that UGI necessarily involves the retention and management of non-
- 30 sealed surfaces, co-benefits for reducing land degradation (e.g. improved water retention, carbon
- 31 storage and vegetation productivity) are also apparent.
- 32 The importance of UGI as part of a climate change adaptation approach has received greater attention 33 and application (Gill et al. 2007; Demuzere et al. 2014; Sussams et al. 2015; Fryd et al. 2011). The EU's 34 Adapting to Climate Change White Paper emphasises the "crucial role in adaptation in providing 35 essential resources for social and economic purposes under extreme climate conditions" (CEC 2009), 36 p. 5. Increasing vegetation cover, planting street trees and maintaining/expanding public parks reduces 37 temperatures locally (Cavan et al. 2014; Di Leo et al. 2016; Fevisa et al. 2014; Zölch et al. 2016). 38 Similarly, natural flood management and ecosystem based approaches such as providing space for 39 water, renaturalising rivers and reducing surface run-off through the presence of impermeable surfaces 40 and vegetated features (including walls and roofs) can manage flood risks, impacts and vulnerability 41 (Gill et al. 2007; Munang et al. 2013). Access to UGI in times of environmental stresses and shock can 42 provide safety nets for people and can, therefore, be an important adaptation mechanism, both to climate 43 change (Potschin et al. 2016) and land degradation.
- 44 Most examples of UGI implementation have centred on its role in water management for flood risk
   45 reduction as a climate change adaptation strategy. The importance for land degradation is commonly

1 either not stated, or not prioritised within the literature. In Beira, Mozambique, the government is using

- UGI to mitigate against increased flood risks predicted to occur under climate change and urbanisation,
   by improving the natural water capacity of the Chiveve River. As part of this process, mangrove habitats
- by improving the natural water capacity of the Chiveve River. As part of this process, mangrove habitats
   have been restored and future phases include developing new multi-functional urban green spaces along
- 5 the river (World Bank 2016). The retention of green spaces within the city will have the added benefit
- 6 of halting further land degradation in those areas. Elsewhere, planning mechanisms promote the
- retention and expansion of green areas within cities to protect ecosystem service delivery, which directly
   reduces land degradation, but UGI efforts more generally are largely viewed and justified in the context
- 9 of climate change adaptation and mitigation. For instance, the Landscape Programme in Berlin includes 10 five plans, one of which covers adapting to climate change through the recognition of the role of UGI 11 (Hansen et al. 2016). Major climate related challenges facing Durban, South Africa, now considered a 12 global leader in climate adaptation planning (Roberts 2010), include sea level rise, urban heat island, 13 water runoff and conservation (Roberts and O'Donoghue 2013). Durban's Climate Change Adaptation 14 plan includes the retention and maintenance of natural ecosystems, in particular those which are
- 15 important for mitigating flooding, coastal erosion, water pollution, wetland siltation and climate change
- 16 (eThekwini Municipality 2014).

# 4.11.2 Approaches to agricultural intensification (Sustainable/ecological intensification, agro-ecology) and the implications for LD, food security, livelihoods, socio cultural aspects, etc. (mitigation and adaptation)

20 The requirement to produce more food and fibre for a growing human population requires 21 intensification of current land use, while also ensuring the sustainability of agricultural systems and 22 meeting mitigation goals (Tilman et al. 2011). One of the challenges of intensified land use is that this 23 can lead to ecological and environmental damage as well as degradation of soil resulting in a loss of 24 function which underpins many ecosystem services (Smith et al. 2016b). There is risk that the short-25 term becomes the enemy of the long-term. Agroecosystems which maintain or improve the 26 environmental, ecological and human capital services they provide may be defined as sustainable 27 systems, those which deplete these assets, leaving fewer for the future are unsustainable (Pretty and 28 Bharucha 2014). Producing more food and fibre without the conversion of additional non-agricultural 29 land and while also reducing environmental impacts requires what has been termed sustainable 30 intensification (Godfray et al. 2010); Figure 4.6). Sustainable intensification may be achieved through 31 a wide variety of means; from improved nutrient and water use efficiency via plant and animal breeding 32 programs, to the implementation of integrated soil and pest management practices. To achieve these 33 goals a combination of land sparing and land sharing options could be utilised. Under a land sparing 34 strategy intensification of land use in some areas, generating higher productivity per unit area of land, 35 can allow other land to be set aside to meet wider SDG's such as increased carbon sequestration and 36 the conservation of natural ecosystems and biodiversity. Conversely under a land sharing strategy less 37 land is set aside, but lower levels of intensification are applied to agricultural land, providing a 38 combination of food and fibre production and other functions such as biodiversity conservation from 39 the same land (Green et al. 2005). The two approaches are not mutually exclusive and the suitability of 40 their application can be system and/or location specific (Fischer et al. 2014).

#### 41 4.11.2.1 Closing yield gaps through crop and livestock breeding / efficient irrigation

42 Section to address the drive for more nutrient efficient crops and livestock through breeding programs.

43 While it is important to breed new more nutrient and water efficient cultivars that close existing yields 44 gaps, it also vital that food security is ensured under future climate conditions, requiring an 45 interdisciplinary approach across plant science and animal sciences (McKersie 2015).

#### 1 4.11.2.2 Precision agriculture

2 Precision farming usually refers to optimising production in fields through site-specific choices of crop 3 varieties, agrochemical application, and water management (Hedley 2015). This type of farming takes 4 advantage of the natural variability of soil and terrain in a field rather than ignoring it. In modern 5 agriculture it is a technologically advanced approach to combine continuously monitoring instruments 6 with plant management devices, often replacing manual labour with technology. Precise monitoring of 7 crop performance over the course of the growing season will enable farmers to economise on their 8 inputs in terms of water, nutrients and pest management. Precision agriculture has the potential to 9 achieve higher yields in a more efficient and sustainable manner compared with traditional methods. 10 Therefore, it can contribute to both the food security and land sparing goals associated with sustainable 11 intensification. However, barriers to the uptake of these precision agriculture technologies remain. In what is described at the 'implementation problem', despite the potential to collect vast quantities of data 12 13 on crop or livestock performance, converting this data to management practice is a challenge (Lindblom 14 et al. 2017). The principle of precision agriculture can be applied equally to low capital-input farming 15 such as small-scale farming in the global South. The principle is the same but instead of employing 16 monitoring instruments they use the skilled eye of an experienced farmer, and instead of automatic plant 17 management devices they use manual labour to supply water, nutrients, and pest management in a 18 timely and site-specific manner (Mondal and Basu 2009).

#### 19 4.11.2.3 Agroforestry as a Mode of Sustainable Intensification

20 As well as improving regional food security in a sustainable manner, agroforestry can provide additional 21 ecosystem services when compared with monoculture crop systems. This is especially relevant where 22 there is a requirement to find a balance between the demand for increased agricultural production and 23 the protection of natural ecosystems such as primary and secondary forests (Mbow et al. 2014). Co-24 benefits include increased carbon sequestration in soils and biomass, improved water and nutrient use 25 efficiency, the creation of a favourable micro-climate as well as contributing to many broader SDG's 26 (Waldron et al. 2017). In crops such as coffee and cocoa, agroforestry systems are increasingly being 27 promoted as offering a route to sustainable farming with important adaptation and mitigation co-28 benefits (Vaast et al. 2016). However, positive interactions within these systems can be ecosystem 29 and/or species specific, and co-benefits such increased resilience to extreme climate events, or improved 30 soil fertility are not always observed (Abdulai et al. 2018; Blaser et al. 2017). Another mode by which 31 agroforestry can enable sustainable intensification is by allowing continuous production on the same 32 piece of land with higher productivity without the need to use shifting agriculture systems to maintain 33 crop yields (Nath et al. 2016). This provides an example of sustainable land use coupled with increased 34 agricultural yields and co-benefits for other ecosystem services. Nevertheless, the adoption of 35 agroforestry has been low (Coe et al. 2014), and many barriers exist, especially for small holder farmers 36 who often have limited access to finance for inputs and mechanisation (Jerneck and Olsson 2013, 2014).

37

38

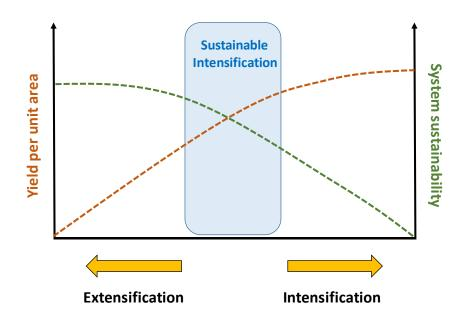


Figure 4.6 Sustainable intensification – there is a need to balance the increasing demands for food and
 fibre with long term sustainability of land use. Sustainable intensification can offer a window of
 opportunity between intensification of land use without causing degradation. This allows the sparing of
 land to provide other ecosystem services, including carbon sequestration and the protection of
 biodiversity.

#### 7 4.11.2.4 Intensively Managed Grasslands

8 In temperate regions, highly productive agricultural grasslands used to produce meat and dairy products 9 are characterised by monoculture cropping of agronomic grasses with high agrochemical inputs. This 10 intensive management has been related to environmental and ecological degradation and any further 11 intensification of these systems is therefore limited. Multi-species grasslands may provide a route to 12 sustainable intensification, as even a modest increase in species richness in intensively managed 13 grasslands can result in higher forage yields without increased inputs (Finn et al. 2013; Sanderson et al. 14 2013; Tilman et al. 2011). Increases in yield are primarily driven through replacement of mineral 15 nitrogen requirements, which are fossil fuel dependant, with symbiotically fixed nitrogen from legume 16 species. Other co-benefits from multi-species grasslands include the production of forage with a higher 17 protein content, contributing to on-farm protein self-sufficiency, and increased resistance to weed 18 invasion compared to monocultures reducing the intensity of chemical weed control required (Connolly 19 et al. 2018; Lüscher et al. 2014a). Evidence is also emerging that by combining grassland species with 20 complementary functional traits, it is possible to provide an adaptation option to extreme weather 21 events, such as drought (Hofer et al. 2016). However, there are barriers to the uptake of multi-species 22 grassland systems by farmers, these include low temporal persistence of legume species in intensively 23 managed swards and the requirement for farmers to implement new management practices (Lüscher et 24 al. 2014b).

#### 25 4.11.2.5 Conclusion

- A combination of land sparing and sharing options can be utilised their application is case
   specific (flexibility in policy required).
- Improved crop and livestock genetics can close yield gaps co-benefits for both land sharing
   and sparing options.
- Intensification needs to be achieved sustainability or the short term becomes the enemy of
  the long term.

#### 1 4.11.3 Case study showing the patchiness of LD

2 PLACEHOLDER. To be completed

#### 3 **4.11.4 Perennial Grains and Soil Organic Carbon**

4 Cropland soils can theoretically hold far more carbon than they currently do. We know this because 5 with few exceptions, comparisons between cropland soils and those of proximate mature native 6 ecosystems show a 20-70% decline in soil carbon attributable to agricultural practices. What happens 7 when native ecosystems are converted to agriculture that induces such significant loses of soil organic 8 carbon (SOC)? On most landscapes, the removal of vegetation and direct exposure of soil to wind and 9 rain greatly accelerates loses to erosion (Montgomery 2007a,b). In processes of both wind and water 10 erosion, light organic matter fractions that can accumulate on or near the soil surface are commonly lost 11 preferentially regulting in an everall decline in SOC (Lel 2003)

11 preferentially resulting in an overall decline in SOC (Lal 2003).

Aside from the effects of erosion, the fundamental practices of growing annual food and fiber crops alters both inputs and outputs of carbon from most agroecosystems resulting in net reductions in soil carbon equilibria (McLauchlan 2006; Crews et al. 2016a). Native vegetation of almost all terrestrial ecosystems is dominated by perennial plants, and the belowground carbon allocation of these perennials is a key variable in determining formation rates of stable SOC (Jastrow et al. 2007a; Schmidt et al. 2011). When perennial vegetation is replaced by annual crops, inputs of root-associated carbon (roots, exudates, mycorrhizae) decline substantially. For example, perennial grassland species allocate around

19 67% of productivity to roots, whereas annual crops allocate between 13-30% (Saugier 2001; Johnson

20 et al. 2006).

21 Reliance on annual crop species necessitates the control of competing vegetation (weeds) in 22 agroecosystems. This control has traditionally been achieved using various types of tillage that promote

an intensity and frequency of soil disturbance unmatched in native ecosystems (Crews et al. 2016b).

Plowing, disking or other forms of cultivation alter the physical structure of topsoils, breaking open

aggregates that had been formed over time through a combination of biological and physical pedogenic

processes. Among other functions, well-developed soil aggregates are thought to deter soil bacteria,

fungi and other microbes from consuming soil organic matter (Grandy and Neff 2008). When native

ecosystems are converted to agriculture, and tillage breaks open soil aggregates, microbial consumption

29 of SOC and subsequent respiration of  $CO_2$  increase dramatically, reducing soil carbon stocks (Grandy

30 and Robertson 2006a; Grandy and Neff 2008).

Many management approaches are being evaluated to increase stable forms of SOC in the world's croplands (Paustian et al. 2016). The menu of approaches being investigated focus either on increasing belowground carbon inputs, usually through increases in total crop productivity, or by decreasing microbial activity, usually through reduced soil disturbance (Crews and Rumsey 2017). However, the basic biogeochemistry of terrestrial ecosystems managed for production of annual crops presents serious challenges to achieving the standing stocks of SOC accumulated by native ecosystems that preceded agriculture. A novel new approach that is just starting to receive significant attention is the

development of perennial cereal, legume and oilseed crops (Glover et al. 2010; Baker 2017).

There are two basic approaches that plant breeders and geneticists are using to develop new perennial grain crop species. The first involves making wide hybrid crosses between existing elite lines of annual crops, such as wheat, sorghum and rice, with related wild perennial species in order to introgress perennialism into the genome of the annual (Cox et al. 2018; Huang et al. 2018; Hayes et al. 2018). The other approach is de novo domestication of wild perennial species that have crop-like traits of interest

44 (DeHaan et al. 2016; DeHaan and Van Tassel 2014). New perennial crop species undergoing de novo

44 (Demain et al. 2010, Demain and Van Tasser 2014). New perennial crop species undergoing de novo 45 domestication include intermediate wheatgrass, a relative of wheat that produces grain marketed as

46 Kernza® (DeHaan et al. 2018; Cattani and Asselin 2018) and Silphium integrifolium, an oilseed crop

in the sunflower family (Van Tassel et al. 2017). Other perennial grain crops receiving attention include

First Order Draft

pigeon pea, barley, buckwheat and maize (Batello et al. 2014; Chen et al. 2018a) and a number of
legume species (Schlautman et al. 2018).

3 In a perennial agroecosystem, the biogeochemical controls on soil carbon accumulation shift 4 dramatically, and begin to resemble the controls that govern native ecosystems (Crews et al. 2016b). 5 When erosion is reduced or halted, and crop allocation to roots increases by 100-200%, and when soil 6 aggregates are not disturbed thus reducing microbial respiration, SOC levels are expected increase 7 (Crews and Rumsey 2017). Substantial increases in SOC have been measured where croplands that had 8 historically been planted to annual grains were converted to perennial grasses, such as in the CRP 9 program of the U.S., or in plantings of second generation perennial biofuel crops. Two studies have 10 assessed carbon accumulation in soils when croplands were converted to the perennial grain Kernza. 11 In one, researchers found no differences in soil labile (permanganate-oxidizable) C after 4 years of 12 cropping to perennial Kernza versus annual wheat in a sandy textured soil. Given that coarse textured 13 soils do not offer the same physicochemical protection against microbial attack as many finer textured 14 soils, these results are not surprising, but these results do underscore how variable rates of carbon 15 accumulation can be (Jastrow et al. 2007b). In the second study, researchers assessed the carbon balance 16 of a Kernza field in Kansas USA over 4.5 years using eddy covariance observations (de Oliveira et al. 17 2018). They found the net C accumulation rate of about 1500 g C m<sup>-2</sup> yr<sup>-1</sup> in the first year of the study 18 corresponding to the biomass of Kernza increasing, to about 300 g C m<sup>-2</sup> yr<sup>-1</sup>in the final year where CO<sub>2</sub> 19 respiration loses from the decomposition of roots and soil organic matter approached new carbon inputs 20 from photosynthesis. Based on measurements of soil carbon accumulation in restored grasslands in this 21 part of USA, the net carbon accumulation in stable organic matter under a perennial grain crop might 22 be expected to sequester on the order of 30-50 g C m<sup>-2</sup> yr<sup>-1</sup>(Post and Kwon 2000).

- 23 The reason for the high rate of carbon sequestration is primarily attributed to the very deep and extensive
- 24 root system (Figure 4.7).



Figure 4.7 Comparison of root systems between the newly domesticated intermediate wheatgrass (left) and annual wheat (right). Photo and copyright: Jim Richardson.

28

25

1 Single species stands of perennial grains would be expected to accumulate more soil C than comparable

annual grains (e.g., Kernza and wheat), but an even higher degree of ecosystem services should at least
 theoretically be achieved by strategically combining different functional groups of crops such as a grain

and a legume. Not only is there evidence from plant diversity experiments that communities with higher

5 species richness appear to sustain higher concentrations of soil organic carbon (Hungate et al. 2017;

6 Chen et al. 2018b), but other valuable ecosystem services such as pest suppression, lower greenhouse

7 gas emissions, and greater nutrient retention may be enhanced (Schnitzer et al. 2011; Culman et al.

8 2013).

9 Similar to perennial forage crops such as alfalfa, perennial grain crops are expected to have a definite productive life span, most likely in the range of 3-10 years. A key area of research on perennial grains 10 11 cropping systems is to minimise losses of soil organic carbon during conversion of one stand of perennial grains to another. Work in the upper Midwest USA has demonstrated large net increases in 12 13 CO<sub>2</sub> and N<sub>2</sub>O emissions for several years following initial cultivation of a perennial grassland and conversion to annual crops (Grandy and Robertson 2006b). Large emissions are to be expected in such 14 15 a conversion given the disruption of soil aggregates caused by tillage and the replacement of perennial 16 vegetation with annuals. More recent work, however suggests that even no-till conversion of a mature 17 perennial grassland stand to another perennial crop will experience several years of high net  $CO_2$ emissions before net carbon uptake from the atmosphere occurs (Abraha et al. 2018). 18

# 4.11.5 Reversing Land Degradation, examples of large scale restoration of degraded lands (adaptation and mitigation) (China, South Korea)

#### 21 4.11.5.1 Korea Case Study on Reforestation Success

In the first half of the 20<sup>th</sup> century, forests in the Republic of South Korea were severely degraded and deforested during foreign occupations and the Korean War. Unsustainable harvest for timber and fuel wood resulted in severely degraded landscapes, heavy soil erosion and large areas denuded of vegetation cover. Recognising that Korea's economic health would depend on a healthy environment, Korea established a national forest service (1967) and embarked on the first phase of a 10-year reforestation program in 1973 (Forest Development Program), which was followed by subsequent reforestation programs that ended in 1987, after 2.4 Mha of forests were restored.

As a consequence of reforestation, forest volume increased from 11.3 m<sup>3</sup> ha<sup>-1</sup> in 1973 to 125.6 m<sup>3</sup> ha<sup>-1</sup> in 2010 and 150.2 m<sup>3</sup> ha<sup>-1</sup> in 2016 (Korea Forest Service 2017). Increases in forest volume had significant co-benefits such as increasing water yield by 43% and reducing soil losses by 87% from 1971 to 2010 (Kim et al. 2017a).

33 The forest carbon density in Korea has increased from 5-7 Mg C ha<sup>-1</sup> in the period 1955–1973 to more

than 30 Mg C ha<sup>-1</sup> in the late 1990s (Choi et al. 2002). Estimates of C uptake rates in the late 1990s

35 were 12 Tg C yr<sup>-1</sup> (Choi et al. 2002). For the period 1954 to 2012 C uptake was 8.3 Tg C yr<sup>-1</sup> (Lee et al. 2014)  $r^{-1}$  (

36 2014), lower than other estimates because reforestation programs did not start until 1973. NEP in South

- Korea was  $10.55 \pm 1.09$  Tg C yr<sup>-1</sup> in the 1980s,  $10.47 \pm 7.28$  Tg C yr<sup>-1</sup> in the 1990s, and  $6.32 \pm 5.02$ Tg C yr<sup>-1</sup> in the 2000s, showing a gradual decline as average forest age increased (Cui et al. 2014). The
- estimated past and projected future increase in the carbon content of Korea's forest area during 1992-
- 40 2034 was 11.8 Tg C yr<sup>-1</sup> (Kim et al. 2017b).



1

3



5 Figure 4.8 Example of severely degraded hills in South Korea and stages of forest restoration. Many 6 examples of such restoration success exist throughout South Korea (Source: Korea Forest Service).

7 During the period of forest restoration, Korea also promoted inter-agency cooperation and coordination,

8 especially between the energy and forest sectors, to replace firewood with fossil fuels, and in doing so

9 reduced the demand for firewood and helped forest recovery (Bae et al. 2012). As experience with forest

10 restoration programs has increased, emphasis has shifted from fuelwood plantations, often with exotic

- 1 species and hybrid varieties to planning more native species and encouraging natural regeneration (Kim
- 2 and Zsuffa 1994; Lee et al. 2015). Additionally, from this experience, should be highlighted the
- 3 importance of avoid monocultures in the reforestation programs, since this can become the focal points
- 4 for the spread of pests and less nutrients mineralisation (Kim and Zsuffa 1994). Another important
- 5 factor in the success of the reforestation program is that private landowner were heavily involved in
- 6 initial efforts (both corporate entities and smallholders) and the fact that the reforestation program was
   7 made part of the national economic development program (Lamb 2014). In summary, the forestation
- 8 program was a comprehensive technical and social framework that recovered the forest ecosystems and
- 9 enhanced the economic performance of rural regions (Kim et al. 2017a).
- 10 The success of the reforestation program in South Korea and the associated significant carbon sink
- 11 indicate a high mitigation potential that might be contributed by a potential future reforestation program
- 12 in the Democratic People's Republic of Korea (North Korea) (Lee et al. 2018b).
- 13 The net present value and the benefit-cost ratio of the reforestation program were USD 54.3 billion and
- 14 5.84 in 2010, respectively. The breakeven point of the reforestation investment appeared within two
- decades. Substantial benefits of the reforestation program included disaster risk reduction and carbon
- 16 sequestration (Lee et al. 2018a).

#### 17 **4.11.6 Degradation of tropical peat soils**

18 Globally, peatlands cover about 3% of the Earth's land area (about 400 million hectares) and store one-

19 third of global soil carbon. They are most abundant in high northern latitudes, where they extend over

20 4Mkm<sup>2</sup> and store between 550 and 700 Pg C. Tropical peatlands are thought to cover about 400,000

- 21 km<sup>2</sup> and store an additional 50 to 100 PgC, primarily in Southeast Asia (Yu 2012; Page et al. 2011; Yu
- et al. 2010). However, given the lack of data and the difficulty tracing the origins of some estimates in
- 23 many countries, tropical estimates in particular are highly uncertain (Page et al. 2011).
- 24 Recognising these constraints, Gumbricht et al. (2017) developed a novel method for mapping tropical 25 wetlands and peatlands using a hybrid expert system approach with hydrological modelling, time series 26 analysis of soil moisture phenology from optical satellite data, and hydro-geomorphology from 27 topographic data. This approach yielded surprisingly high areas and volumes of tropical peatlands (1.7 28 Mkm<sup>2</sup> and 7,268 km<sup>3</sup>), which were more than threefold higher than previous estimates. The new map 29 suggests that South America rather than Asia harbors the largest tropical peatland area and volume 30 (around 44% for both), partly related to some previously unaccounted deep deposits, but mainly to the 31 prediction of the existence of extensive shallow peat in the Amazon Basin. The model needs further 32 validation, but recent data from Central Africa (Dargie et al. 2017), the Western Amazon (Lähteenoja et al. 2012), and the Central Amazon (Lähteenoja et al. 2013) show that tropical peat deposits are much 33 34 more widespread than previously thought.
- 35 Tropical peatland dynamics are most well understood in Southeast Asia. Over the last 8000 years, long-
- 16 term carbon accumulation rates estimated using 14C to date specific layers of the peat profile in the
- 37 coastal peatlands have been between 0.59 and 0.77 M C ha<sup>-1</sup> yr<sup>-1</sup>, while inland peatlands have
- accumulated carbon at about 0.3 Mg C ha<sup>-1</sup> yr<sup>-1</sup> (Kurnianto et al. 2015; Dommain et al. 2011). Analyses of the long-term dynamics and accumulation rates are needed for other regions with extensive peatlands.
- of the long-term dynamics and accumulation rates are needed for other regions with extensive peatlands.
   Sampling is much less extensive in western Amazonia, but data suggest that peat accumulation in that
- region began more recently than in Southeast Asia and that peat accumulation in that region has been
- 41 region began more recently than in Southeast Asia and that peat accumulation in that region has been 42 punctuated with periods of no accumulation. Carbon accumulation estimates are not available for
- 43 peatlands in the region (Kelly et al. 2017).
- The climate impacts of land-use change and degradation in tropical peatlands have primarily been quantified in Southeast Asia, where drainage and conversion to plantation crops is the dominant
- 46 transition. The  $CO_2$  sink is lost when peatlands are drained and converted into a net source to the
- 47 atmosphere. Oil palm is the most widespread plantation crop and on average it emits 11 MgC/ha yr<sup>-1</sup>;

- 1 Acacia plantations for pulpwood are the second most widespread plantation crop and emit 20 MgC ha<sup>-</sup>
- 2 <sup>1</sup> yr<sup>-1</sup> (Drösler et al. 2013). Other land uses typically emit less than 10 MgC ha<sup>-1</sup> yr<sup>-1</sup>. Total emissions
- from peatland drainage in the region are estimated to be between 0.03 and 0.2 PgCyr<sup>-1</sup> (Houghton and 1 2017,  $\Gamma_{1}$ ,  $\Gamma_{2}$ ,  $\Gamma_{2$
- 4 Nassikas 2017; Frolking et al. 2011). Land-use change also affects the fluxes of  $N_2O$  and  $CH_4$ . 5 Undisturbed tropical peatlands emit about 0.8 Tg  $CH_4$  yr<sup>-1</sup> and 0.002 Tg $N_2O$  yr<sup>-1</sup>, while disturbed
- peatlands emit 0.1 Tg CH<sub>4</sub> yr<sup>-1</sup>and 0.2 Tg yr<sup>-1</sup>N<sub>2</sub>O (Frolking et al. 2011). These N<sub>2</sub>O emissions are likely
- 7 low as new findings show that emissions from fertilised oil palm can exceed 20 kg N<sub>2</sub>O–N ha<sup>-1</sup> yr<sup>-1</sup>
- 8 (Oktarita et al. 2017).

9 Fire emissions from tropical peatlands are only a serious issue in Southeast Asia, where they are responsible for 173 (18–1110) TgC yr<sup>-1</sup> (van der Werf et al. 2017). Much of the variability is linked 10 11 with the El Niño Southern Oscillation, which produces drought conditions in this region. Anomalously 12 active fire seasons have also been observed in non-drought years and this has been attributed to the 13 increasing effect of high temperatures that dry vegetation out during short dry spells in otherwise normal 14 rainfall years (Fernandes et al. 2017; Gaveau et al. 2014). These fires have significant societal impacts. 15 Koplitz et al. (2016), for example, used smoke exposure to estimate that the 2015 fires caused over 16 100,000 additional deaths across Indonesia, Malaysia and Singapore and that this event was more than

17 twice as deadly as the 2006 El Niño event.

18 Peatland degradation in other parts of the world differ from Asia. In Africa large peat deposits like

19 those found in the Cuvette Centrale in the Congo Basin or in the Okavango inland delta, the principle

20 threat is changing rainfall regimes due to climate variability and change (Weinzierl et al. 2016; Dargie

et al. 2017). Expansion of agriculture is not yet a major factor in these regions. In the Western Amazon,
 extraction of non-timber forest products like the fruits of *Mauritia flexuosa* and Suri worms are major

- sources of degradation that lead to losses of carbon stocks (Hergoualc'h et al. 2017).
- 24 The effects of peatland conversion and degradation on livelihoods has not been systematically 25 characterised. In places where plantation crops are driving the conversion of peat swamps, the financial 26 benefits can be considerable. One study in Indonesia found that the net present value of an oil palm 27 plantation is between USD 3,835 and 9,630 to land owners (Butler et al. 2009). High financial returns 28 are creating the incentives for the expansion of smallholder production in peatlands. Smallholder 29 plantations extend over 22% of the peatlands in insular Southeast Asia compared to 27% for industrial 30 plantations (Miettinen et al. 2016). In places where income is generated from extraction of marketable 31 products, ecosystem degradation is likely to have a negative effect on livelihoods. For example, the sale 32 of fruits of *M. flexuosa* in some parts of the western Amazon constitutes as much as 80% of the winter 33 income of many rural households, but information on trade values and value chains of M. flexuosa is 34 still sparse (Sousa et al. 2018; Virapongse et al. 2017).

35 There is little experience with peatland restoration in the tropics. Experience from northern latitudes 36 suggests that extensive damage and changes in hydrological conditions mean that restoration in many 37 cases is unachievable (Andersen et al. 2017). In the case of Southeast Asia, where peatlands form as 38 raised bogs, drainage leads to collapse of the dome and this collapse cannot be reversed by rewetting. 39 Nevertheless, efforts are underway to develop solutions or at least partial solutions in Southeast Asia. 40 The first step is to restore the hydrological regime in drained peatlands and experiences with canal 41 blocking and reflooding of the peat have been only partially successful (Ritzema et al. 2014). Market 42 incentives with certification through the Roundtable on Sustainable Palm Oil have also not been 43 particularly successful as many concessions seek certification only after significant environmental 44 degradation has been accomplished (Carlson et al. 2017). Certification had no discernible effect on 45 forest loss or fire detection in peatlands in Indonesia. To date there is no documentation of restoration 46 methods or successes in many other parts of the tropics, but in situations where degradation does not 47 involve drainage, ecological restoration may be possible. In South America, for example, there is

1 growing interest in restoration of palm swamps, and as experiences are gained it will be important to 2 document success factors to inform successive efforts (Virapongse et al. 2017).

#### **3 4.11.7 Increasing frequencies and intensities of woodlands forest fires**

4 Potentially a cross-chapter box: Ch4, Ch2, Ch6, Ch7

5 6 In many forest biomes, wildfires are an essential component of forest ecology and the life cycle of trees. 7 In boreal biomes, wildfires release nutrients that have accumulated in slowly decomposing organic 8 matter over decades. Wildfires also reduce the organic layer depth, thus altering the thermal regime, 9 allowing mineral soil to warm, nutrient availability to increase and where permafrost exists, the depth 10 of the active layer increases in the post-fire years. Increased soil temperatures, greater nutrient 11 availability, and deeper active layer all contribute to increased site productivity allowing for the 12 regeneration of forests. Many boreal species have serotinous cones, in which seeds are protected from 13 fire inside cones covered by resin. The heat of the fire causes these cones to open after the fire allowing 14 for seeds to be released to the ground where thinning or removal of organic layers during the fire has 15 created micro-sites suitable for regeneration. Thus, under past climatic conditions boreal ecosystems 16 are resilient to fires, which can destroy the existing stand but rejuvenate the site allowing for forest 17 regeneration and renewal.

18 Temperate forests especially eucalypt forests are adapted to regular fire of low to moderate intensity –

19 the overstorey is largely unaffected, and fire stimulates germination of understorey. Severe stand-

20 replacing fire is infrequent (typically decades or in some cases centuries between events) but important

21 for regeneration of some species (e.g. wet eucalypt forests in Southern Australia). Increasing frequency

of high-intensity fire is causing range retreat of fire-sensitive species (Holz et al. 2015) and also fire-

23 dependent species (Bowman et al. 2014) changing species composition of forests (Bowman et al. 2014).

- 24 Climate change is predicted to increase both the fire frequency and intensity in boreal and temperate 25 forests (Flannigan, M.D., Logan, K.A., Amiro, B.D., Skinner, W.R., and Stocks 2005; Flannigan et al. 26 2005, 2009; Balshi et al. 2009; Enright et al. 2015). Land degradation and forest loss can occur when 27 the fire return frequency is shorter than the time required for trees to reach reproductive maturity and 28 produce sufficient seeds to support post-fire regeneration. Repeated fires will destroy the existing forest 29 but the absence of seeds can force succession to alternate, non-forest pathways (Lavoie and Sirois 1998; 30 Girard et al. 2008, 2009; Côté et al. 2013). In dry boreal regions, forests can switch to grassland 31 ecosystems (Thompson et al. 2009) while in moister regions lichen shurblands may be established that 32 can prevent forest regeneration for decades and beyond (Girard et al. 2009, 2008). Ground fires are 33 dominant in Russia. But fires in the forests, which kill trees also occur, especially in Siberia. Normally, 34 only part of the forest area is burned and seeds from neighboring areas contribute to the regeneration of 35 the burnt areas.
- Ground fires can lead to weakening of forests and the rapid spread of insects. Trees affected by pests in
   managed forests are cut down, while in unmanaged forests trees affected by insects can die.
- 38 In boreal conditions in Russia, after the burning out of coniferous forests, their restoration takes place.

39 In this case, a sphagnum swamp is formed at the first stage, then it is replaced by a small-leaved forest,

40 and after this the coniferous forest begins to regenerate. The whole process takes about 30-40 years.

41 But this is possible if the climatic conditions remain favorable for coniferous forests. If the climatic

42 conditions become unfavorable, then the forest itself is not restored (good example – forest fires in

- 43 southern France in Mediterranean zone).
- 44 Regeneration failure following forest fires in areas where the climate has become unfavorable for forest
- 45 vegetation is a climate-change induced mechanism for changing the type of vegetation.

- 1 Wild fires are considered to be one of the main reasons land degradation (Ferreira et al. 2008; Mataix-
- 2 Solera et al. 2011). Wild fires also have impact on soil erosion by reducing the rainfall interception and
- 3 storage and infiltration capacity (Swanson 1981). Post wild fire intense rainfall events also increase the
- 4 soil erosion which will in turn lead to large-scale, long-term land degradation. It is reported that the
- 5 sub-humid climatic conditions of European Mediterranean Countries are vulnerable to wild fires (Rulli
- 6 et al. 2006). Esteves and co-authors (2012) have used the PESERA model to study land degradation 7
- caused by wild fires in Central Portugal and found that the models have the capability to suggest the 8 mitigation measures. It is also reported that the frequent forest fires in northern Ethiopian region cause
- 9
- soil erosion and decline in soil fertility, which leads to land degradation (Descheemaeker et al. 2009).
- 10 Due to lack of consistent definitions and data on fire events across jurisdictions in Australia, there is 11 little direct evidence of changing climate on bushfires from fire statistics, but there are studies on 12 changes in fire weather and fire behavior (e.g., (Sullivan 2010; Matthews et al. 2012), from which 13 changes in fire frequency and severity can be inferred/predicted. These studies showed that in forests, 14 the state of the forest fuel condition (i.e. indirect climate effect) has a far greater impact than direct 15 effects through weather and moisture (though (Price and Bradstock 2012) concluded the opposite -16 weather conditions were the major cause of Australia's worst-ever bushfires).
- 17 Experts do not expect forest to savannah conversions in Australia-there is not the consistency of 18 ignition sources and fuel availability in temperate Australia as is found in northern Australia. The
- 19 changes (positive and negative) to the shrubby component of temperate forests will play a very large
- 20 role in species shift but currently it is not clear which mechanisms will dominate here. Shrubs need
- 21 extended fire free-periods to establish, which may not occur under climate change, although given the
- 22 weather variability it is possible that a five to ten-year period of wetter than 'new' normal may arise,
- 23 allowing shrub establishment to happen.
- 24 Beringer (2015) show how savannah fire influences on the rest of the earth system via biophysical and 25 biogeochemical cycles with feedbacks to regional and global climate.
- 26 Combined impacts of *fire* and drought: "Field studies in the southwestern Yukon Territory showed that 27 recent warming and drying have led to poor regeneration of spruce-dominated forests following fire
- 28 and are leading to a shift toward aspen on south-facing slopes and at low elevations (Johnstone et al.
- 29 2011). At some sites, former spruce-dominated forests have been replaced by scattered clones of aspen
- 30 interspersed by grassland, thus resembling the vegetation of the parkland zone of the Prairie provinces
- 31 much further south (Hogg and Wein 2005)." (Price et al. 2013) - but he does not specifically address
- 32 repeated fires and grassland conversion.
- 33 Table 1 of (Reyer et al. 2015) includes examples of degradation impacts around the world which we 34 will draw on for the fire section.
- 35 "Drought and fire have induced transition from forest and savannahs to shrublands in south Portugal 36 (Acácio et al. 2007, 2009; Acácio and Holmgren 2014)".

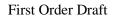
#### 37 4.11.8 Hurricane-induced land degradation

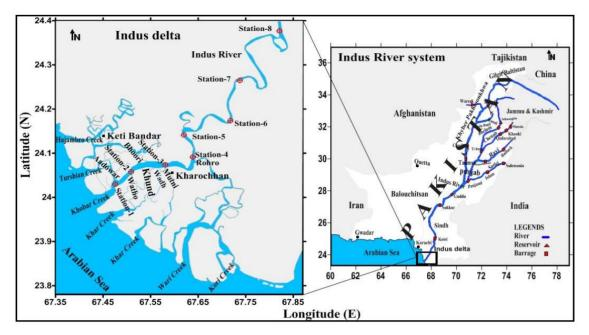
38 Despite tropical cyclones being normal disturbances that natural ecosystems have been affected by and 39 recovered from for millennia, their characteristics have changed or will change in a warming climate 40 (Knutson et al. 2010). Large amplitude fluctuations in the frequency and intensity complicate both the 41 detection and attribution of tropical cyclones to climate change. However, it is likely that the frequency 42 of high-intensity hurricanes is expected to increase due to global climate change (Knutson et al. 2010; 43 Bender et al. 2010; Vecchi et al. 2008). Tropical cyclones could therefore accelerate changes in coastal 44 forest structure and composition. The heterogeneity of land degradation at coasts that are affected by 45 tropical cyclones can be further enhanced by the interaction of its components (for example, rainfall,

- 1 wind speed, and direction) with topographic and biological factors, for example, species susceptibility
- 2 (Boose et al. 2004; Luke et al. 2016).
- 3 Coastal wetland regions are under serious threat and have been suffering from severe degradation.
- 4 Coastal wetlands function as valuable, self-maintaining "horizontal levees" for storm protection, and
- 5 also provide a host of other ecosystem services that vertical levees do not. Their restoration and
- 6 preservation is an extremely cost-effective strategy for society. The US were estimated to provide 23.2
- 7 billion USD  $yr^{-1}$  in storm protection services (Costanza et al. 2009). Thus, the maintenance of these
- 8 wetlands is critical to prevent coastal degradation. Floodplains, mangroves, seagrasses, saltmarshes,
- 9 arctic wetlands, peatlands, freshwater marshes and forests are very diverse habitats, with different
- 10 stressors and hence different management and restoration techniques are needed.
- 11 Starting in the 1990s, wetland restoration and re-creation became a "hotspot" in the ecological research
- 12 fields (Zedler 2000). The US government enforced the regulatory policy of 'no net loss' of wetlands,
- 13 combined with a focus on wetlands banking to ensure minimum impacts on wetlands.
- 14 Over the last decade, the natural coastal wetlands in China have deeply declined. The reasons for
- 15 China's wetland degradation include climate change, sea level rise, biological invasions, marine
- 16 disasters, and other natural factors such as hurricanes (Jiang et al. 2015).
- 17 Data regarding China's successful efforts in wetland restoration (PLACEHOLDER)
- 18 Data regarding Caribbean successful efforts in wetland restoration (PLACEHOLDER)

#### 19 **4.11.9 Saltwater intrusion**

- 20 Current environmental changes including climate change have led sea levels to rise worldwide,
- 21 particularly in the tropical and subtropical regions. Combined with scarcity of water in river channels,
- such rise has been instrumental in intrusion of highly saline seawater inland posing a threat to coastal
- areas and an emerging challenge to managers and policymakers. Assessing the extent of salinisation
   due to sea water intrusion at a global scale nevertheless remains challenging. Wicke et al. (2011)
- due to sea water intrusion at a global scale nevertheless remains challenging. Wicke et al. (2011) suggested that across the world, approximately 1.1 Gha of land is affected by salt, with 14% of this
- 26 categorised as forest, wetland or some other form of protected area.
- The seawater intrusion is generally mediated by the following factors: i) increased tidal activity including storm surges, hurricanes, sea storms, etc. due to changing climate; ii) heavy groundwater extraction or land use changes as a result of changes in precipitation, and droughts/floods; iii) coastal erosion as a result of destruction of mangroves forests and wetlands; and iv) construction of vast irrigation canals and drainage networks leading to low river discharge in the deltaic region. The Indus
- 32 delta, located in the southeastern coast of Pakistan near Karachi in the North Arabian sea and one of the
- 33 six largest estuaries in the world spanning over an area of 600,000 ha (Figure 4.9) is a clear example of
- 34 sea water intrusion and land degradation due to local as well as upcountry climatic and environmental
- 35 conditions (Rasul et al. 2012).





1 2

Figure 4.9 Indus delta with a network of major creeks and tributaries (Source Kalhoro, N.A.; He, Z; D. Xu, I.; Muhammad, A.F.; Sohoo 2017).

Such degradation takes the form of high soil salinity, inundation and waterlogging, erosion and freshwater contamination. The inter-annual variability of precipitation with flooding conditions in some years and drought conditions in others has caused variable river flows and sediment runoffs below Kotri barrage (about 200 km upstream of the Indus delta) (Figure 4.10). This has affected hydrological processes in the lower reaches of river and the delta, contributing to the degradation (Rasul et al. 2012).





- 10
- Figure 4.10 A view of the dry Indus river at Kotri barrage, about 200 km upstream of Indus delta taken
  from (Kalhoro, N.A;, He, Z.; Xu, D.; Faiz, M.; Yafei, L.V. Sohoo 2016).

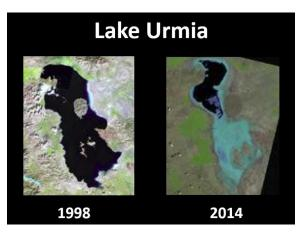
Over 480,000 ha of fertile land is now affected by sea water intrusion, wherein eight coastal
 subdivisions of the districts of Badin and Thatta are mostly affected (Chandio; Anwar. & Chandio 2011)

15 A very high erosion rate of  $0.179\pm0.0315$  km yr<sup>-1</sup>, based on the analysis of satellite data, was observed

16 in the Indus delta during the past 10 years (2004-15).

The area of agricultural crops under cultivation has been declining with economic losses of millions ofdollars (IUCN 2003) Crop yields have reduced due to soil salinity, in some places failing entirely. Soil

- 1 salinity varies seasonally, depending largely on the river discharge; during the wet season (Aug 2014),
- the salinity (0.18 mg L<sup>-1</sup>) reached 24 km upstream while during the dry season (May 2013), the salinity reached 84 km upstream. The freshwater aquifers have also been contaminated with sea water rendering
- reached 84 km upstream. The freshwater aquifers have also been contaminated with sea water rendering
   them unfit for drinking or irrigation purposes. Lack of clean drinking water and sanitation is causing
- widespread diseases, of which diarrhoea is most common (IUCN 2003).
- 6 The seawater intrusion has been experienced by many other countries. The Lake Urmia in northwest 7 Iran, the second largest saltwater lake in the world and the habitat for endemic Iranian brine shrimp, 8 Artemia urmiana, has been affected by sea water ingression. During the 17-year period from 1998 to 9 2014, human disruption and years of dam building has attracted the natural flow of sweet water as well 10 as salty sea water from the surrounding area into Urmia Lake (Figure 4.11). The quality of water has 11 also been adversely affected with its salinity fluctuating over time, but in recent years reaching a maximum of 340 g L<sup>-1</sup>. This has rendered the underground water unfit for drinking and agricultural 12 13 purposes and risky for human health and livelihood.
- 14



16

Figure 4.11 Urmia Lake condition in years 1998 and 2014

The rapid irrigation expansion in the basin has, however, indirectly contributed to inflow reduction. Annual inflow to Urmia Lake has dropped by 48% in recent years. About three fifths of this change was caused by climate change and two fifths by water resource development (Karbassi et al. 2010; Mariani and Jameli 2014; Shadham et al. 2016)

20 Marjani and Jamali 2014; Shadkam et al. 2016).

21 In the drylands of Mexico, intensive production of irrigated wheat and cotton using groundwater

(Halvorson et al. 2003) resulted in sea water intrusion into the aquifers of La Costa de Hermosillo, a coastal agricultural valley at the center of Sonora Desert in the northwest of Mexico. The production of these crops in 1954 was on 64,000 ha of cultivated area, increasing to 132,516 ha in 1970, but decreasing to 66, 044 ha in 2009 as a result of saline intrusion from the Gulf of California (Romo-Leon et al. 2014). In 2003, only 15% of the cultivated area was under production, with around 80,000 ha abandoned due to soil salinisation (Halvorson et al. 2003).

28 Intrusion of seawater is exacerbated by destruction of mangrove forests. Mangroves are important 29 coastal ecosystems that provide spawning bed for fish, timber for building, livelihood to dependent 30 communities, act as barriers against coastal erosion, storm surges, tropical cyclones and tsunamis 31 (Kalhoro et al 2017) and are among the most carbon-rich stocks on earth. Unfortunately, they face a 32 variety of threats; climatic (storm surges, tidal activities, high temperatures) and human (coastal 33 developments, pollution, deforestation, conversion to aquaculture, rice culture, oil palm plantation, etc.) 34 leading to declines in their areas. In Pakistan, using remote sensing (RS) techniques, the mangrove 35 forest cover in the Indus delta has been found to decrease from 260,000 ha in 1980s to 160,000 ha in 36 1990 (Chandio et al 2011). Based on non-linearity analysis and RS data, a sharp decline in the mangrove

- 1 area was found in the arid coastal region of Hormozgan province in southern Iran during 1972, 1987
- 2 and 1987 periods (Etemadi et al. 2016). Myanmar has the highest rate (about 1%) of mangrove 3
- deforestation in the world (Atwood et al. 2017), and more than one-third of mangroves have vanished
- 4 worldwide (Hamilton and Casey 2016). Regarding global loss of carbon stored in the mangrove soil 5 due to deforestation, four countries were on top; Indonesia  $(3,410 \text{ Gg CO}_2 \text{ yr}^{-1})$ , Malaysia (1,288 Gg)
- CO<sub>2</sub> yr<sup>-1</sup>), US (206 Gg CO<sub>2</sub> yr<sup>-1</sup>) and Brazil (186 Gg CO<sub>2</sub> yr<sup>-1</sup>). Only in Bangladesh and Guinea Bissau 6
- 7 was there no decline in the mangrove area from 2000 to 2012 (Atwood et al. 2017).
- 8 Frequency and intensity of average tropical cyclones will continue to increase (Knutson et al. 2015) and
- 9 global sea level will continue to rise. The IPCC (2013) projected with medium confidence that sea level
- 10 in the Asia Pacific region will rise from 0.4 to 0.6 m, depending on the emission pathway, by the end
- 11 of this century. Adaptation measures are urgently required to protect the world's coastal areas from
- 12 further degradation due to saline intrusion. Also, a viable policy framework is needed to ensure the 13 environmental flows to Indus delta, to repulse the intruding sea water in consultation with different
- stakeholders. 14

#### 4.11.10 Biochar 15

- 16 Biochar is organic matter that is carbonised by heating in an oxygen-limited environment and used as a
- 17 soil amendment. The properties of biochar vary widely, dependent on the feedstock and the conditions
- 18 of production. Biochar could make a significant contribution to addressing both land degradation and
- 19 climate change, simultaneously.

#### 20 4.11.10.1 Role of biochar in climate change mitigation

- 21 Biochar is relatively resistant to decomposition compared with fresh organic matter, so represents a
- 22 long-term C store (very high confidence). Biochars produced at higher temperature (450°C) and from
- 23 woody material have greater stability than those produced at lower temperature (300-450°C), and from
- 24 manures (very high confidence) (Singh, Cowie, & Smernik, 2012; Wang, Xiong, & Kuzyakov, 2016).
- 25 Biochar stability is influenced by soil properties: biochar carbon can be further stabilised by interaction
- 26 with clay minerals and native soil organic matter (medium evidence) (Fang et al. 2015). Biochar stability
- 27 is estimated to range from decades to thousands of years, for different biochars in different applications (Singh et al., 2015; Wang et al., 2016). Biochar stability decreases as ambient temperature increases
- 28
- 29 (limited evidence) (Fang et al. 2017).
- 30 Biochar can enhance soil carbon stocks through "negative priming", in which rhizodeposits are 31 stabilised through sorption of labile C on biochar, and formation of biochar-organo-mineral complexes 32 (Weng et al., 2015; Wang et al., 2016; Han Weng et al., 2017; Weng et al., 2018). Conversely, some 33 studies show increased turnover of native soil carbon ("positive priming") due to enhanced soil 34 microbial activity induced by biochar. In clayey soils, positive priming is minor and short-lived 35 compared to negative priming effects, which dominate in the medium to long-term (Singh & Cowie, 36 2014; Wang et al., 2016). Negative priming has been observed particularly in clay-dominated soils, 37 whereas positive priming is observed in sandy soils (Wang et al. 2016). Thus, biochar carbon stability
- 38 is greatest in clay soils in temperate environments; biochar stimulates negative priming and therefore
- 39 builds soil carbon in clay soils especially in temperate environments but stimulates loss of native soil
- 40 carbon in sandy soils and at higher ambient temperatures.
- 41 Biochar can provide additional climate change mitigation by lowering nitrous oxide (N<sub>2</sub>O) emissions
- 42 from soil: meta-analyses found an average decrease in emissions from soil of 30%-54%, though the
- 43 impact varies widely (Cayuela, Jeffery, & van Zwieten, 2015; He et al., 2017). The effect is due in part
- 44 to decreased substrate availability for denitrifying organisms, driven by the molar H/C ratio of the
- 45 biochar (Cayuela et al. 2015).

- 1 Biochar reduces methane emissions from flooded soils, such as rice paddies, but also reduces methane
- 2 uptake by dryland soils (*medium evidence*) though the latter is a small effect and will have limited
- 3 impact in absolute terms (Jeffery et al. 2016).
- 4 Additional benefits of biochar may arise through reduced N fertiliser requirements, due to reduced
- 5 losses of nutrients through leaching and/or volatilization (Singh, Hatton, Balwant, & Cowie, 2010);
- 6 increased plant yield, particularly in light-textured soils, and acidic tropical soils (Simon et al. 2017);
- 7 avoided emissions from decomposition of organic wastes that are instead used for biochar, such as
- 8 manure that would otherwise be stockpiled, crop residues that would be burned or processing residues
- 9 that would be landfilled; reduced emissions from compost (Agyarko-Mintah et al., 2017; Wu et al., 2017)
- 10 2017).

- 11 Biochar is a potential "negative emissions" technology: the thermochemical conversion of biomass to 12 biochar slows mineralisation of the biomass, delivering long term C storage; gases released during
- 13 pyrolysis can be combusted for heat or power, displacing fossil energy sources, and could be captured
- and sequestered if linked with infrastructure for carbon capture and storage (Smith 2016). Studies of
- the life cycle climate change impacts of biochar systems generally show emissions reduction in the
- 16 range 0.4 -1.2Mg CO<sub>2</sub>e Mg-1 (dry) feedstock (Cowie, A.; Woolf, A.D.; Gaunt, J.; Brandão, M.; de la
- 17 Rosa 2015). A global analysis in which sustainability constraints were applied to protect against food
- 18 insecurity, loss of habitat and land degradation, found that annual net GHG emissions could be reduced
- by 3.7 6.6Pg CO<sub>2</sub>e yr<sup>-1</sup> (7% to 12% of 2012 anthropogenic GHG emissions), with total net emissions
- 20 over the course of a century reduced by  $240 475 \text{ Pg CO}_2\text{e}$  (Woolf et al. 2010).

## 21 4.11.10.2 Role of biochar in management of land degradation

- 22 Biochar can contribute to management of land degradation through the following documented benefits:
- Improved nutrient use efficiency: biochars can enhance retention of N and availability of phosphorus (P) in soils with high P fixation capacity, potentially reducing fertiliser requirements. Furthermore, biochar produced from nutrient dense feedstocks, such as poultry litter, can substitute chemical fertiliser.
- Management of heavy metals: application of biochar can substantially reduce plant uptake of toxic elements (O'Connor et al., 2018; Peng ; Deng, ; Peng, & Yue, 2018), by reducing availability, through immobilisation due to increased pH and redox effects (Rizwan et al. 2016) thus providing an affordable means of remediating contaminated soils, and enabling the continued utilisation of such soils for food production.
  - Improved water holding capacity, particularly in sandy soils (Omondi et al. 2016).
- Biochar systems can deliver a range of other co-benefits, such as waste management,
   destruction of pathogens and weed propagules, avoidance of landfill, improved ease of
   handling, management of odors, reduction in environmental N pollution, protection of
   waterways and soil remediation.
- While early biochar research tended to use high rates of application, (10 t ha<sup>-1</sup> or more) subsequent studies have shown that biochar can be effective at lower rates especially when combined with chemical or organic fertilisers (Joseph et al. 2013).
- 40 In summary, biochar is a technology that can simultaneously enhance soil productivity and contribute 41 to climate change mitigation and sustainable development. Studies have found that biochars can 42 improve plant yields, enhance soil water holding capacity and reduce fertiliser requirements, though 43 results vary widely between different biochars, soil types, climates and target crops. Agronomic and 44 methane reduction benefits appear greatest in tropical regions, while carbon stabilisation is greater in 45 temperate regions. Biochar will be most beneficial if made from biomass residues, formulated to address 46 identified soil constraints, and applied in low volumes to the most responsive soils. Scaling-up of 47 biochar will be limited by biomass availability and cost of biochar production.

## 4.11.11 Avoiding coastal degradation induced by maladaptation to sea-level rise on small islands

3 Coastal degradation-for example, beach erosion, coastal squeeze, coastal biodiversity loss-as a result 4 of rising sea levels is a major concern for low lying coasts and small islands (*high confidence*). The 5 contribution of climate change to increased coastal degradation has been well documented in AR5 6 (Nurse et al. 2014; Wong et al. 2014) and is further discussed in Section 4.5.1 as well as in the IPCC 7 Special Report on the Ocean and Cryosphere in a Changing Climate (SROCC). However, coastal 8 degradation can also be indirectly induced by climate change as the result of adaptation measures that 9 involve changes to the coastal environment, for example, coastal protection measures against increased 10 flooding and erosion due to sea-level rise and storm surges transforming the natural coast to a 'stabilised' coastline (medium confidence) (Cooper and Pile 2014; French 2001). Every kind of 11 12 adaptation response option is context-dependent and, in fact, sea walls play an important role for 13 adaptation in many places. Nonetheless, there are observed cases where the construction of sea walls 14 can be considered 'maladaptation' (Barnett and O'Neill 2010; Magnan et al. 2016), by leading to 15 increased coastal degradation, such as in the case of small islands, where due to limitations of space 16 coastal retreat is less of an option than in continental coastal zones. There is emerging literature on the 17 implementation of alternative coastal protection measures and mechanisms on small islands to avoid 18 coastal degradation induced by sea walls (e.g., Mycoo and Chadwick 2012; Sovacool 2012).

19 In the specific case of adaptation to sea-level rise, it can be considered maladaptation when the 20 construction of adaptation measures leads to coastal degradation, as can be observed on many small 21 islands (high agreement, medium evidence). In many cases, increased rates of coastal erosion by the 22 construction of sea walls are the result of the negligence of local coastal morphological dynamics and 23 natural variability as well as the interplay of environmental and anthropogenic drivers of coastal change. 24 Sea walls in response to coastal erosion may be ill-suited for extreme wave heights under cyclone 25 impacts and can lead to coastal degradation by keeping overflowing sea water from flowing back into 26 the sea, and therefore affect the coastal vegetation through saltwater intrusion, as observed in Tuvalu 27 (Government of Tuvalu 2006; Wairiu 2017). Similarly, in Kiribati, poor construction of sea walls has 28 resulted in increased erosion and inundation of reclaimed land (Donner 2012; Donner and Webber 29 2014). In the Comoros and Tuvalu, sea walls have been constructed from climate change adaptation 30 funds and 'often by international development organisations seeking to leave tangible evidence of their 31 investments' (Marino and Lazrus 2015, p. 344). In these cases, they have even increased coastal erosion 32 due to poor planning and the negligence of other causes of coastal degradation, such as sand mining 33 (Marino and Lazrus 2015; Betzold and Mohamed 2017; Ratter et al. 2016). On the Bahamas, the 34 installation of sea walls as a response to coastal erosion in areas with high wave action has led to the 35 contrary effect and even increased sand loss in those areas (Sealey 2006). The reduction of natural 36 buffer zones—for example, beaches and dunes—due to vertical structures, such as sea walls, increased 37 the impacts of tropical cyclones on Reunion Island (Duvat et al. 2016). Coastal degradation issues from 38 the construction of sea walls, however, are not only observed in Small Island Developing States (SIDS), 39 as described above, but also on islands in the Global North, for example, the North Atlantic (Muir et al. 40 2014; Young et al. 2014; Cooper and Pile 2014).

41 The adverse effects of coastal protection measures may be avoided by the consideration of local social-42 ecological dynamics, including the critical studying of diverse drivers of ongoing shoreline changes, 43 and the according implementation of locally adequate coastal protection options (medium confidence) 44 (French 2001; Duvat 2013). In some cases, it may be possible to keep intact and restore natural buffer 45 zones as alternative to the construction of hard engineering solutions. Otherwise, changes in land use, 46 building codes, or even coastal realignment can be an option in order to protect and avoid the loss of 47 the buffer function of beaches (Duvat et al. 2016; Cooper and Pile 2014). Examples of Barbados show that combined approaches of hard and soft coastal protection approaches can be sustainable and reduce 48

- 1 the risk of coastal ecosystem degradation while keeping the desired level of protection for coastal users
- 2 (Mycoo and Chadwick 2012). Nature-based solutions and approaches such as 'building with nature'
- 3 (Slobbe et al. 2013) may allow for more sustainable coastal protection mechanisms and avoid coastal
- 4 degradation. Examples from the Maldives, several Pacific islands and the North Atlantic show the
- 5 importance of the involvement of local communities in coastal adaptation projects, considering local 6 skills, capacities, as well as demographic and socio-political dynamics, in order to ensure the proper
- monitoring and maintenance of coastal adaptation measures (Sovacool 2012; Muir et al. 2014; Young
- 8 et al. 2014; Buggy and McNamara 2016; Petzold 2016).

### 9 **4.12 Knowledge gaps and key uncertainties**

10 The co-benefits of improved land management, such as mitigation of climate change, increased climate

- resilience of agriculture, and impacts on rural areas/societies are well known in theory but there is a lack of a coherent and systematic global inventory.
- 13 Impacts of new technologies on land degradation and their social and economic ramifications needs14 more research.
- 15 Global extent and severity of land degradation by combining remote sensing with a systematic use of

ancillary data is a priority. The current attempts need a better scientific underpinning and appropriate

17 funding.

18 Attribution is a challenge because a complex web of causality rather than simple cause-effect 19 relationships. Also diverging views on land degradation in relation to other challenges is hampering 20 such efforts.

A more systematic treatment of the views and experiences of land users would be useful in landdegradation studies.

23

#### 24 **References**

- Abdulai, I., P. Vaast, M. P. Hoffmann, R. Asare, L. Jassogne, P. Van Asten, R. P. Rötter, and S. Graefe,
  26 2018: Cocoa agroforestry is less resilient to sub-optimal and extreme climate than cocoa in full
  27 sun. *Glob. Chang. Biol.*, 24, 273–286, doi:10.1111/gcb.13885.
  28 http://doi.wiley.com/10.1111/gcb.13885 (Accessed May 21, 2018).
- Abraha, M., S. K. Hamilton, J. Chen, and G. P. Robertson, 2018: Ecosystem carbon exchange on conversion of Conservation Reserve Program grasslands to annual and perennial cropping systems. *Agric. For. Meteorol.*, 253–254, 151–160, doi:10.1016/J.AGRFORMET.2018.02.016.
   https://www.sciencedirect.com/science/article/pii/S0168192318300662 (Accessed May 17, 2018).
- Acácio, V., and M. Holmgren, 2014: Pathways for resilience in Mediterranean cork oak land use
  systems. Ann. For. Sci., 71, 5–13, doi:10.1007/s13595-012-0197-0. https://link-springercom.ezproxy.library.uvic.ca/content/pdf/10.1007%2Fs13595-012-0197-0.pdf (Accessed
  December 7, 2017).
- 38 —, —, P. A. Jansen, and O. Schrotter, 2007: Multiple recruitment limitation causes arrested
   39 succession in Mediterranean cork oak systems. *Ecosystems*, **10**, 1220–1230, doi:10.1007/s10021 40 007-9089-9.
- 41 —, —, F. Rego, F. Moreira, and G. M. J. Mohren, 2009: Are drought and wildfires turning
   42 Mediterranean cork oak forests into persistent shrublands? *Agrofor. Syst.*, **76**, 389–400,
   43 doi:10.1007/s10457-008-9165-y. https://link-springer-
- 44 com.ezproxy.library.uvic.ca/content/pdf/10.1007%2Fs10457-008-9165-y.pdf (Accessed
- 45 December 7, 2017).

- Adeel, Z., and U. Safriel, 2008: Achieving sustainability by introducing alternative livelihoods. *Sustain. Sci.*, **3**, 125–133, doi:10.1007/s11625-007-0039-4. http://link.springer.com/10.1007/s11625-007 0039-4 (Accessed May 27, 2018).
- Adger, N. W., and Coauthors, 2014: Human Security. *Climate Change 2014 Impacts, Adaptation, and Vulnerability*, C.B. Field and V.R. Barros, Eds., Cambridge University Press, Cambridge, UK and
   New York, USA, 755–791
- 7 https://s3.amazonaws.com/academia.edu.documents/36898556/WGIIAR5-
- 8 Chap12\_FINAL.pdf?AWSAccessKeyId=AKIAIWOWYYGZ2Y53UL3A&Expires=151489659
- 9 7&Signature=IBxRb2IGBKXQluH5y%2F%2BNuOIJJwo%3D&response-content-
- 10 disposition=inline%3B filename%3DHuman\_Security\_WGII\_Cha (Accessed January 2, 2018).
- Agarwal, B., 1997: Environmental Action, Gender Equity and Women's Participation. *Dev. Change*,
   **28**, 1–44, doi:10.1111/1467-7660.00033. http://doi.wiley.com/10.1111/1467-7660.00033
   (Accessed April 16, 2018).
- —, 2003: Gender and Land Rights Revisited: Exploring New Prospects via the State, Family and
   Market. J. Agrar. Chang., 3, 184–224, doi:10.1111/1471-0366.00054.
   http://doi.wiley.com/10.1111/1471-0366.00054 (Accessed May 16, 2018).
- Ågren, G. I., and J. Å. M. Wetterstedt, 2007: What determines the temperature response of soil organic
  matter decomposition? *Soil Biol. Biochem.*, **39**, 1794–1798, doi:10.1016/J.SOILBIO.2007.02.007.
  https://www.sciencedirect.com/science/article/pii/S003807170700082X (Accessed May 16, 2018).
- Agus, F.; Gunarso, P.; Sahardjo, B. H.; Harris, N.; Noordwijk, M. Van; and Killeen, T. J., 2013:
   *Historical CO2 Emissions from land and land use use change from the oil palm industry in Indonesia, Malaysia and Papua New Guinea. Reports from the Technical Panels of RSPOs 2nd Greenhouse Gas Working Group, T.J. Killeen and J. Goon, Eds., Roundtable on S.* 65–88 pp.
- 25 Agyarko-Mintah, E., A. Cowie, B. P. Singh, S. Joseph, L. Van Zwieten, A. Cowie, S. Harden, and R. 26 Smillie, 2017: Biochar increases nitrogen retention and lowers greenhouse gas emissions when 27 poultry litter. Waste added to composting Manag., 61, 138–149, 28 doi:10.1016/j.wasman.2016.11.027.
- Allen, C. D., and Coauthors, 2010: A global overview of drought and heat-induced tree mortality reveals
   emerging climate change risks for forests. *For. Ecol. Manage.*, 259, 660–684,
   doi:10.1016/J.FORECO.2009.09.001.
- https://www.sciencedirect.com/science/article/pii/S037811270900615X (Accessed March 5, 2018).
- Allen, D. E., B. P. Singh, and R. C. Dalal, 2011: Soil Health Indicators Under Climate Change: A
   Review of Current Knowledge. Springer, Berlin, Heidelberg, 25–45
   http://link.springer.com/10.1007/978-3-642-20256-8\_2 (Accessed November 5, 2017).
- Allen, H. M., J. K. Pumpa, and G. D. Batten, 2001: Effect of frost on the quality of samples of Janz
  wheat. Aust. J. Exp. Agric., 41, 641, doi:10.1071/EA00187.
  http://www.publish.csiro.au/journals/abstractHTML.cfm?J=EA&V=41&I=5&F=EA00187abs.X
  ML (Accessed May 31, 2018).
- Almagro, A., P. T. S. Oliveira, M. A. Nearing, and S. Hagemann, 2017: Projected climate change
  impacts in rainfall erosivity over Brazil. *Sci. Rep.*, 7, 8130, doi:10.1038/s41598-017-08298-y.
  http://www.nature.com/articles/s41598-017-08298-y (Accessed December 5, 2017).
- Alongi, D. M., and Coauthors, 2016: Indonesia's blue carbon: a globally significant and vulnerable sink
  for seagrass and mangrove carbon. *Wetl. Ecol. Manag.*, 24, 3–13, doi:10.1007/s11273-015-9446y. http://link.springer.com/10.1007/s11273-015-9446-y (Accessed May 27, 2018).
- 47 Alston, M., 2011: Gender and climate change in Australia. J. Sociol., 47, 53–70,
   48 doi:10.1177/1440783310376848. http://journals.sagepub.com/doi/10.1177/1440783310376848
   49 (Accessed May 16, 2018).

- 1 —, 2013: Women and adaptation. *Wiley Interdiscip. Rev. Clim. Chang.*, **4**, 351–358, doi:10.1002/wcc.232. http://doi.wiley.com/10.1002/wcc.232 (Accessed May 16, 2018).
- 3 —, and K. Whittenbury, 2011: Climate change and water policy in Australia's irrigation areas: a lost
  4 opportunity for a partnership model of governance. *Env. Polit.*, 20, 899–917,
  5 doi:10.1080/09644016.2011.617175.
- 6 http://www.tandfonline.com/doi/abs/10.1080/09644016.2011.617175 (Accessed May 16, 2018).
- Altieri, M. A., and C. I. Nicholls, 2017: The adaptation and mitigation potential of traditional agriculture
  in a changing climate. *Clim. Change*, 140, 33–45, doi:10.1007/s10584-013-0909-y.
  http://link.springer.com/10.1007/s10584-013-0909-y (Accessed October 20, 2017).
- Altor, A. E., and W. J. Mitsch, 2006: Methane flux from created riparian marshes: Relationship to
   intermittent versus continuous inundation and emergent macrophytes. *Ecol. Eng.*, 28, 224–234,
   doi:10.1016/j.ecoleng.2006.06.006.
- 13 http://linkinghub.elsevier.com/retrieve/pii/S0925857406001108 (Accessed February 14, 2018).
- Anderegg, W. R. L., J. A. Berry, and C. B. Field, 2012: Linking definitions, mechanisms, and modeling
   of drought-induced tree death. *Trends Plant Sci.*, **17**, 693–700,
   doi:10.1016/J.TPLANTS.2012.09.006.
- https://www.sciencedirect.com/science/article/pii/S1360138512002130#bib0010 (Accessed
   March 5, 2018).
- Andersen, R., C. Farrell, M. Graf, F. Muller, E. Calvar, P. Frankard, S. Caporn, and P. Anderson, 2017:
   An overview of the progress and challenges of peatland restoration in Western Europe. *Restor*.
   *Ecol.*, 25, 271–282, doi:10.1111/rec.12415.
- Anderson, R. L., D. R. Foster, and G. Motzkin, 2003: Integrating lateral expansion into models of
  peatland development in temperate New England. *J. Ecol.*, **91**, 68–76, doi:10.1046/j.13652745.2003.00740.x. http://doi.wiley.com/10.1046/j.1365-2745.2003.00740.x (Accessed
  December 27, 2017).
- Andersson, E., S. Brogaard, and L. Olsson, 2011: The Political Ecology of Land Degradation. *Annu. Rev. Environ. Resour.*, 36, 295–319, doi:10.1146/annurev-environ-033110-092827.
   http://www.annualreviews.org/doi/10.1146/annurev-environ-033110-092827 (Accessed April 16, 2018).
- Antwi-Agyei, P., A. J. Dougill, and L. C. Stringer, 2015: Impacts of land tenure arrangements on the
   adaptive capacity of marginalized groups: The case of Ghana's Ejura Sekyedumase and Bongo
   districts. *Land use policy*, 49, 203–212, doi:10.1016/J.LANDUSEPOL.2015.08.007.
   https://www.sciencedirect.com/science/article/pii/S0264837715002422 (Accessed May 16,
   2018).
- Armesto, J. J., and Coauthors, 2007: Towards an ecological restoration network: reversing land
   degradation in Latin America. *Front. Ecol. Environ.*, 5, 1–4, doi:10.1890/1540 9295(2007)5[W1:TAERNR]2.0.CO;2.
- 38 https://esajournals.onlinelibrary.wiley.com/doi/full/10.1890/1540-
- 39 9295%282007%295%5Bw1%3ATAERNR%5D2.0.CO%3B2 (Accessed May 16, 2018).
- Arunrat, N., C. Wang, and N. Pumijumnong, 2016: Reprint of Alternative cropping systems for
   greenhouse gases mitigation in rice field: a case study in Phichit province of Thailand. *J. Clean. Prod.*, 134, 547–562, doi:10.1016/j.jclepro.2016.08.015.
- Aryal, A., D. Brunton, and D. Raubenheimer, 2014: Impact of climate change on human-wildlifeecosystem interactions in the Trans-Himalaya region of Nepal. *Theor. Appl. Climatol.*, **115**, 517–
  529, doi:10.1007/s00704-013-0902-4. http://link.springer.com/10.1007/s00704-013-0902-4
  (Accessed May 23, 2018).
- Asner, G. P., A. J. Elmore, L. P. Olander, R. E. Martin, and A. T. Harris, 2004: Grazing Systems,
  Ecosystem Responses, and Global Change. *Annu. Rev. Environ. Resour.*, 29, 261–299,
  doi:10.1146/annurev.energy.29.062403.102142.

- 1http://www.annualreviews.org/doi/10.1146/annurev.energy.29.062403.102142(Accessed2December 28, 2017).
- Atwood, T. B., and Coauthors, 2017: Global patterns in mangrove soil carbon stocks and losses. *Nat. Clim. Chang.*, 7, 523–528, doi:10.1038/nclimate3326.
- Van Auken, O. W., 2009: Causes and consequences of woody plant encroachment into western North
  American grasslands. *J. Environ. Manage.*, 90, 2931–2942, doi:10.1016/j.jenvman.2009.04.023.
  https://www.sciencedirect.com/science/article/pii/S0301479709001522 (Accessed December 28, 2017).
- Ausubel, J. H., I. K. Wernick, and P. E. Waggoner, 2013: Peak Farmland and the Prospect for Land
  Sparing. *Popul. Dev. Rev.*, 38, 221–242, doi:10.1111/j.1728-4457.2013.00561.x.
- Baccini, A., W. Walker, L. Carvalho, M. Farina, D. Sulla-Menashe, and R. A. Houghton, 2017: Tropical
   forests are a net carbon source based on aboveground measurements of gain and loss. *Science*,
   358, 230–234, doi:10.1126/science.aam5962. http://www.ncbi.nlm.nih.gov/pubmed/28971966
   (Accessed May 26, 2018).
- Bae, J. S., R. W. Joo, and Y.-S. Kim, 2012: Forest transition in South Korea: Reality, path and drivers. *Land use policy*, 29, 198–207, doi:10.1016/J.LANDUSEPOL.2011.06.007.
  https://www.sciencedirect.com/science/article/pii/S0264837711000615 (Accessed May 21, 2018).
- Bai, Y., J. Wu, Q. Xing, Q. Pan, J. Huang, D. Yang, and X. Han, 2008a: PRIMARY PRODUCTION
  AND RAIN USE EFFICIENCY ACROSS A PRECIPITATION GRADIENT ON THE
  MONGOLIA PLATEAU. *Ecology*, **89**, 2140–2153, doi:10.1890/07-0992.1.
  http://doi.wiley.com/10.1890/07-0992.1 (Accessed January 3, 2018).
- Bai, Z., D. Dent, L. Olsson, and M. E. Schaepman, 2008b: *Global Assessment of Land Degradation and Improvment. 1. Identification by Remote Sensing.* Wageningen, The Netherlands, 78 pp.
- Bai, Z. G., D. L. Dent, L. Olsson, and M. E. Schaepman, 2008c: Proxy global assessment of land degradation. *Soil Use Manag.*, 24, 223–234, doi:10.1111/j.1475-2743.2008.00169.x. http://doi.wiley.com/10.1111/j.1475-2743.2008.00169.x (Accessed October 19, 2017).
- Bai, Z. G., D. L. Dent, L. Olsson, A. Tengberg, C. J. Tucker, and G. Yengoh, 2015: A longer, closer,
  look at land degradation. *Agric. Dev.*, 24, 3–9. http://library.wur.nl/WebQuery/wurpubs/490477
  (Accessed May 25, 2018).
- Bajocco, S., L. Salvati, and C. Ricotta, Land degradation versus fire: A spiral process?
   http://journals.sagepub.com/doi/pdf/10.1177/0309133310380768 (Accessed May 14, 2018).
- Bakali, A. H. M. A. A. M. R. M. and M. S., 2016: Rangeland rehabilitation using rainwater harvesting
   and rosemary (Rosmarinus officinalis L.) transplantation in the Southeast of Morocco. Serie A,
   Seminaires Mediterraneens, 395–398 pp.
- Baker, B., 2017: Can modern agriculture be sustainable? *Bioscience*, 67, 325–331, doi:10.1093/biosci/bix018.
- Ball, B. C., 2013: Soil structure and greenhouse gas emissions: a synthesis of 20 years of
  experimentation. *Eur. J. Soil Sci.*, 64, 357–373, doi:10.1111/ejss.12013.
  http://doi.wiley.com/10.1111/ejss.12013 (Accessed February 14, 2018).
- Balshi, M. S., A. D. McGuire, P. Duffy, M. Flannigan, J. Walsh, and J. Melillo, 2009: Assessing the
  response of area burned to changing climate in western boreal North America using a Multivariate
  Adaptive Regression Splines (MARS) approach. *Glob. Chang. Biol.*, 15, 578–600,
  doi:10.1111/j.1365-2486.2008.01679.x.
- Barbier, E. B., 2000: Valuing the environment as input: review of applications to mangrove-fishery
  linkages. *Ecol. Econ.*, **35**, 47–61, doi:10.1016/S0921-8009(00)00167-1.
  https://www.sciencedirect.com/science/article/pii/S0921800900001671 (Accessed May 15,
  2018).

- Barbosa, H. A., T. V. Lakshmi Kumar, and L. R. M. Silva, 2015: Recent trends in vegetation dynamics
   in the South America and their relationship to rainfall. *Nat. Hazards*, 77, 883–899,
   doi:10.1007/s11069-015-1635-8.
- Barbosa, H. A. K. T. V. ., 2012: Strengthening Regional Capacities for Providing Remote Sensing
  Decision Support in Drylands in the Context of Climate Variability and Change. International
  Perspectives on Global Environmental Change Dr. Stephen Young (Ed.), ISBN: 978-953-307815-1, InTech.
- 8 Barlow, J., and Coauthors, 2007: Quantifying the biodiversity value of tropical primary, secondary, and 9 plantation forests. Proc. Natl. Acad. Sci. *U*. S. A., 104. 18555-18560, 10 doi:10.1073/pnas.0703333104. http://www.ncbi.nlm.nih.gov/pubmed/18003934 (Accessed May 11 26, 2018).
- Barnett, J., and S. O'Neill, 2010: Maladaptation. *Glob. Environ. Chang.*, 20, 211–213, doi:10.1016/j.gloenvcha.2009.11.004.
- Barrio, G. del, and Coauthors, 2016: Land degradation states and trends in the northwestern Maghreb
   drylands, 1998-2008. *Remote Sens.*, 8, doi:10.3390/rs8070603.
- Basak, R., 2016: Working Paper on Benefits and costs of climate change mitigation technologies in
   paddy rice: Focus on Bangladesh and Vietnam.
- Batello, C., L. Wade, S. Cox, N. Pogna, A. Bozzini, and J. Choptiany, 2014: *Perennial crops for food security*. http://agris.fao.org/agris-search/search.do?recordID=XF2017002349 (Accessed October
   31, 2017).
- Baumhardt, R. L., B. A. Stewart, and U. M. Sainju, 2015: North American soil degradation: Processes,
   practices, and mitigating strategies. *Sustain.*, 7, 2936–2960, doi:10.3390/su7032936.
- Behnke, R., and M. Mortimore, 2016: Introduction: The End of Desertification? Springer, Berlin,
  Heidelberg, 1–34 http://link.springer.com/10.1007/978-3-642-16014-1\_1 (Accessed May 12,
  2018).
- Belair, E. P., and M. J. Ducey, 2018: Patterns in Forest Harvesting in New England and New York:
  Using FIA Data to Evaluate Silvicultural Outcomes. J. For., 116, 273–282,
  doi:10.1093/jofore/fvx019. https://academic.oup.com/jof/article/116/3/273/4993098 (Accessed
  May 31, 2018).
- Bender, M. A., T. R. Knutson, R. E. Tuleya, J. J. Sirutis, G. A. Vecchi, S. T. Garner, and I. M. Held,
  2010: Modeled Impact of Anthropogenic Warming on the Frequency of Intense Atlantic
  Hurricanes. Science (80-.)., 327, 454 LP-458.
  http://science.sciencemag.org/content/327/5964/454.abstract.
- Béné, C., R. G. Wood, A. Newsham, and M. Davies, 2012: Resilience: New Utopia or New Tyranny?
  Reflection about the Potentials and Limits of the Concept of Resilience in Relation to
  Vulnerability Reduction Programmes. *IDS Work. Pap.*, 2012, 1–61, doi:10.1111/j.20400209.2012.00405.x. http://doi.wiley.com/10.1111/j.2040-0209.2012.00405.x (Accessed May 31,
  2018).
- Benjaminsen, T. A., and C. Lund, 2003: Securing land rights in Africa. Frank Cass Publishers, London,
   UK, 175 pp. https://www.cabdirect.org/cabdirect/abstract/20053122959 (Accessed May 16,
   2018).
- Benjaminsen, T. A., K. Alinon, H. Buhaug, and J. T. Buseth, 2012: Does climate change drive land-use
  conflicts in the Sahel? *J. Peace Res.*, 49, 97–111, doi:10.1177/0022343311427343.
  http://journals.sagepub.com/doi/10.1177/0022343311427343 (Accessed May 15, 2018).
- Bentz, B. J., and Coauthors, 2010: Climate Change and Bark Beetles of the Western United States and
  Canada: Direct and Indirect Effects. *Bioscience*, 60, 602–613, doi:10.1525/bio.2010.60.8.6.
  https://academic.oup.com/bioscience/article-lookup/doi/10.1525/bio.2010.60.8.6 (Accessed
  March 5, 2018).

- Beringer, J., and Coauthors, 2015: Fire in Australian savannas: From leaf to landscape. *Glob. Chang. Biol.*, 21, 62–81, doi:10.1111/gcb.12686.
- Bernier, P. Y., and Coauthors, 2017: Moving beyond the concept of "primary forest" as a metric of
  forest environment quality. *Ecol. Appl.*, 27, 349–354, doi:10.1002/eap.1477.
  http://doi.wiley.com/10.1002/eap.1477 (Accessed May 26, 2018).
- Bernoux, M., B. Volkoff, M. da C. S. Carvalho, and C. C. Cerri, 2003: CO 2 emissions from liming of
  agricultural soils in Brazil. *Global Biogeochem. Cycles*, 17, n/a-n/a, doi:10.1029/2001GB001848.
  http://doi.wiley.com/10.1029/2001GB001848 (Accessed May 8, 2018).
- Beschta, R. L., D. L. Donahue, D. A. DellaSala, J. J. Rhodes, J. R. Karr, M. H. O'Brien, T. L. Fleischner,
  and C. Deacon Williams, 2013: Adapting to Climate Change on Western Public Lands:
  Addressing the Ecological Effects of Domestic, Wild, and Feral Ungulates. *Environ. Manage.*, 51,
  474–491, doi:10.1007/s00267-012-9964-9. http://link.springer.com/10.1007/s00267-012-9964-9
  (Accessed May 23, 2018).
- Betzold, C., and I. Mohamed, 2017: Seawalls as a response to coastal erosion and flooding: a case study
   from Grande Comore, Comoros (West Indian Ocean). *Reg. Environ. Chang.*, 17, 1077–1087,
   doi:10.1007/s10113-016-1044-x.
- Bhagwat, S. A., and C. Rutte, 2006: Sacred groves: potential for biodiversity management. *Front. Ecol. Environ.*, 4, 519–524, doi:10.1890/1540-9295(2006)4[519:SGPFBM]2.0.CO;2.
   https://esajournals.onlinelibrary.wiley.com/doi/full/10.1890/1540-
- 20 9295%282006%294%5B519%3ASGPFBM%5D2.0.CO%3B2 (Accessed May 16, 2018).
- D. Humphreys, and N. Jones, 2017: Forest governance in the Anthropocene: Challenges for
   theory and practice. *For. Policy Econ.*, **79**, 1–7, doi:10.1016/j.forpol.2017.01.010.
   http://linkinghub.elsevier.com/retrieve/pii/S1389934117300321 (Accessed May 16, 2018).
- Birdsey, R., K. Pregitzer, and A. Lucier, 2006: Forest Carbon Management in the United States. J.
   *Environ.* Qual., 35, 1461, doi:10.2134/jeq2005.0162.
   https://www.agronomy.org/publications/jeq/abstracts/35/4/1461 (Accessed May 26, 2018).
- Blaikie, P. M., and H. C. Brookfield, 1987: *Land degradation and society*. P.M. Blaikie and H.C.
  Brookfield, Eds. Methuen, Milton Park, Abingdon, UK,.
- Blanco Sepúlveda, R., and A. Aguilar Carrillo, 2015: Soil erosion and erosion thresholds in an agroforestry system of coffee (Coffea arabica) and mixed shade trees (Inga spp and Musa spp) in Northern Nicaragua. *Agric. Ecosyst. Environ.*, 210, 25–35, doi:https://doi.org/10.1016/j.agee.2015.04.032.
- 33 http://www.sciencedirect.com/science/article/pii/S0167880915001656.
- Blaser, W. J., J. Oppong, E. Yeboah, and J. Six, 2017: Shade trees have limited benefits for soil fertility
   in cocoa agroforests. *Agric. Ecosyst. Environ.*, 243, 83–91, doi:10.1016/J.AGEE.2017.04.007.
   https://www.sciencedirect.com/science/article/pii/S0167880917301615 (Accessed May 21,
   2018).
- Boardman, J., 2010: A short history of muddy floods. L. Degrad. Dev., 21, 303–309,
   doi:10.1002/ldr.1007. http://doi.wiley.com/10.1002/ldr.1007 (Accessed March 15, 2018).
- Bonan, G. B., and Coauthors, 2008: Forests and climate change: forcings, feedbacks, and the climate
  benefits of forests. *Science*, **320**, 1444–1449, doi:10.1126/science.1155121.
  http://www.ncbi.nlm.nih.gov/pubmed/18556546 (Accessed March 5, 2018).
- Boose, E. R., M. I. Serrano, and D. R. Foster, 2004: Landscape and regional impacts of hurricanes in
  Puerto Rico. *Ecol. Monogr.*, 74, 335–352, doi:10.1890/02-4057. http://doi.wiley.com/10.1890/024057 (Accessed May 24, 2018).
- Bostian, M. B., and A. T. Herlihy, 2014: Valuing tradeoffs between agricultural production and wetland
  condition in the U.S. Mid-Atlantic region. *Ecol. Econ.*, 105, 284–291,
  doi:10.1016/j.ecolecon.2014.06.016.

- Bot, A., F. Nachtergaele, and A. Young, 2000: *Land resource potential and constraints at regional and country levels*. Land and Water Development Division, Food and Agriculture Organization of the
   United Nations, Rome, Italy, 114 pp.
- Bowman, D. M. J. S., G. J. Williamson, R. J. Keenan, and L. D. Prior, 2014: A warmer world will
  reduce tree growth in evergreen broadleaf forests: Evidence from Australian temperate and
  subtropical eucalypt forests. *Glob. Ecol. Biogeogr.*, 23, 925–934, doi:10.1111/geb.12171.
- Bradshaw, C. J. A., N. S. Sodhi, K. S.-H. Peh, and B. W. Brook, 2007: Global evidence that deforestation amplifies flood risk and severity in the developing world. *Glob. Chang. Biol.*, 13, 2379–2395, doi:10.1111/j.1365-2486.2007.01446.x. http://doi.wiley.com/10.1111/j.1365-2486.2007.01446.x (Accessed December 27, 2017).
- Branca, G., L. Lipper, N. McCarthy, and M. C. Jolejole, 2013: Food security, climate change, and
  sustainable land management. A review. *Agron. Sustain. Dev.*, **33**, 635–650, doi:10.1007/s13593013-0133-1.
- Brandt, J. S., V. Butsic, B. Schwab, T. Kuemmerle, and V. C. Radeloff, 2015: The relative effectiveness
  of protected areas, a logging ban, and sacred areas for old-growth forest protection in southwest
  China. *Biol. Conserv.*, 181, 1–8, doi:10.1016/J.BIOCON.2014.09.043.
  https://www.sciencedirect.com/science/article/pii/S0006320714003607 (Accessed May 16, 2018).
- Brandt, M., and Coauthors, 2017: Human population growth offsets climate-driven increase in woody
  vegetation in sub-Saharan Africa. *Nat. Ecol. Evol.*, 1, 0081, doi:10.1038/s41559-017-0081.
  http://www.nature.com/articles/s41559-017-0081 (Accessed May 23, 2018).
- 22 —, and Coauthors, 2018a: Reduction of tree cover in West African woodlands and promotion in
   23 semi-arid farmlands. *Nat. Geosci.*, **11**, 328–333, doi:10.1038/s41561-018-0092-x.
   24 http://www.nature.com/articles/s41561-018-0092-x (Accessed May 23, 2018).
- 25 —, and Coauthors, 2018b: Satellite passive microwaves reveal recent climate-induced carbon losses
   26 in African drylands. *Nat. Ecol. Evol.*, 2, 827–835, doi:10.1038/s41559-018-0530-6.
   27 http://www.nature.com/articles/s41559-018-0530-6 (Accessed May 23, 2018).
- Bright, R. M., K. Zhao, R. B. Jackson, and F. Cherubini, 2015: Quantifying surface albedo and other
  direct biogeophysical climate forcings of forestry activities. *Glob. Chang. Biol.*, 21, 3246–3266,
  doi:10.1111/gcb.12951. http://doi.wiley.com/10.1111/gcb.12951 (Accessed May 12, 2018).
- Brisson, N., P. Gate, D. Gouache, G. Charmet, F.-X. Oury, and F. Huard, 2010: Why are wheat yields
  stagnating in Europe? A comprehensive data analysis for France. *F. Crop. Res.*, **119**, 201–212,
  doi:10.1016/J.FCR.2010.07.012.
- https://www.sciencedirect.com/science/article/pii/S0378429010001929 (Accessed May 23, 2018).
- Brooks, M. L., and Coauthors, 2009: Effects of Invasive Alien Plants on Fire Regimes.
   *http://dx.doi.org/10.1641/0006-3568(2004)054[0677:EOIAPO]2.0.CO;2*, doi:10.1641/0006-3568(2004)054[0677:EOIAPO]2.0.CO;2. http://www.bioone.org/doi/abs/10.1641/0006-39
   3568(2004)054[0677:EOIAPO]2.0.CO;2 (Accessed May 8, 2018).
- Bryceson, D. F., 1995: Women wielding the hoe: lessons from rural Africa for feminist theory and
   development practice. Berg Publishers, 282 pp. http://agris.fao.org/agris search/search.do?recordID=GB9614030 (Accessed May 16, 2018).
- Buggy, L., and K. E. McNamara, 2016: The need to reinterpret "community" for climate change
  adaptation: a case study of Pele Island, Vanuatu. *Clim. Dev.*, 8, 270–280,
  doi:10.1080/17565529.2015.1041445.
- Bünemann, E. K., and Coauthors, 2018: Soil quality A critical review. Soil Biol. Biochem., 120, 105–
   125, doi:10.1016/J.SOILBIO.2018.01.030.
- 48 https://www.sciencedirect.com/science/article/pii/S0038071718300294 (Accessed April 30,
  49 2018).

- Bunn, C., P. Läderach, O. Ovalle Rivera, and D. Kirschke, 2015: A bitter cup: climate change profile
   of global production of Arabica and Robusta coffee. *Clim. Change*, **129**, 89–101,
   doi:10.1007/s10584-014-1306-x. http://link.springer.com/10.1007/s10584-014-1306-x (Accessed
   May 23, 2018).
- Burt, T., J. Boardman, I. Foster, and N. Howden, 2016a: More rain, less soil: long-term changes in
  rainfall intensity with climate change. *Earth Surf. Process. Landforms*, 41, 563–566,
  doi:10.1002/esp.3868. http://doi.wiley.com/10.1002/esp.3868 (Accessed December 5, 2017).
- 8 —, —, —, and —, 2016b: More rain, less soil: long-term changes in rainfall intensity with 9 climate change. *Earth Surf. Process. Landforms*, **41**, 563–566, doi:10.1002/esp.3868.
- Butler, R. A., L. P. Koh, and J. Ghazoul, 2009: REDD in the red: palm oil could undermine carbon
   payment schemes. *Conserv. Lett.*, 2, 67–73, doi:10.1111/j.1755-263X.2009.00047.x.
- Byers, M., and N. Dragojlovic, 2004: Darfur: A climate change-induced humanitarian crisis? *Hum. Secur. Bull.*, 16–18.
- Byrne, M. P., P. A. O'Gorman, M. P. Byrne, and P. A. O'Gorman, 2015: The Response of Precipitation
  Minus Evapotranspiration to Climate Warming: Why the "Wet-Get-Wetter, Dry-Get-Drier"
  Scaling Does Not Hold over Land\*. J. Clim., 28, 8078–8092, doi:10.1175/JCLI-D-15-0369.1.
  http://journals.ametsoc.org/doi/10.1175/JCLI-D-15-0369.1 (Accessed January 9, 2018).
- Cai, X., X. Zhang, and D. Wang, 2011: Land Availability for Biofuel Production. *Environ. Sci. Technol.*, 45, 334–339, doi:10.1021/es103338e. http://pubs.acs.org/doi/abs/10.1021/es103338e
   (Accessed May 25, 2018).
- Cannavo, P., J. M. Harmand, B. Zeller, P. Vaast, J. E. Ramírez, and E. Dambrine, 2013: Low nitrogen
  use efficiency and high nitrate leaching in a highly fertilized Coffea arabica-Inga densiflora
  agroforestry system: A15N labeled fertilizer study. *Nutr. Cycl. Agroecosystems*, 95, 377–394,
  doi:10.1007/s10705-013-9571-z.
- Capolongo, D., N. Diodato, C. M. Mannaerts, M. Piccarreta, and R. O. Strobl, 2008: Analyzing
  temporal changes in climate erosivity using a simplified rainfall erosivity model in Basilicata
  (southern Italy). J. Hydrol., 356, 119–130, doi:10.1016/J.JHYDROL.2008.04.002.
  http://www.sciencedirect.com/science/article/pii/S0022169408001753 (Accessed December 5, 2017).
- Carlson, K. M., and Coauthors, 2017: Effect of oil palm sustainability certification on deforestation and
   fire in Indonesia. *Proc. Natl. Acad. Sci.*, **115**, 201704728, doi:10.1073/pnas.1704728114.
- Carr, E. R., 2008: Men's Crops and Women's Crops: The Importance of Gender to the Understanding
   of Agricultural and Development Outcomes in Ghana's Central Region. *World Dev.*, 36, 900–915,
   doi:10.1016/J.WORLDDEV.2007.05.009.
- https://www.sciencedirect.com/science/article/pii/S0305750X08000272 (Accessed May 16, 2018).
- , and M. C. Thompson, 2014: Gender and Climate Change Adaptation in Agrarian Settings:
   Current Thinking, New Directions, and Research Frontiers. *Geogr. Compass*, 8, 182–197,
   doi:10.1111/gec3.12121. http://doi.wiley.com/10.1111/gec3.12121 (Accessed May 16, 2018).
- Carter, M. R., 2002: Soil quality for sustainable land management: Organic matter and aggregation
   interactions that maintain soil functions. *Agronomy Journal*, Vol. 94 of, 38–47.
- 42 Cattani, D., and S. Asselin, 2018: Has Selection for Grain Yield Altered Intermediate Wheatgrass?
   43 Sustainability, 10, 688, doi:10.3390/su10030688. http://www.mdpi.com/2071-1050/10/3/688
   44 (Accessed May 17, 2018).
- 45 Cavan, G., and Coauthors, 2014: Urban morphological determinants of temperature regulating
  46 ecosystem services in two African cities. *Ecol. Indic.*, 42, 43–57,
  47 doi:10.1016/J.ECOLIND.2014.01.025.
- 48 https://www.sciencedirect.com/science/article/pii/S1470160X14000338 (Accessed May 17,

- Cayuela, M. L., S. Jeffery, and L. Van Zwieten, 2015: The molar H: Corg ratio of biochar is a key factor
   in mitigating N 2 O emissions from soil. *Agric. Ecosyst. Environ.*, 202, 135–138.
- Cazenave, A., and G. Le Cozannet, 2014: Sea level rise and its coastal impacts. *Earth's Futur.*, 2, 15–34, doi:10.1002/2013EF000188. http://doi.wiley.com/10.1002/2013EF000188 (Accessed May 31, 2018).
- CEC, 2009: WHITE PAPER: Adapting to climate change: Towards a European framework for action.
  Commision of the European Communities, Brussels, Belgium, 17 pp. http://eurlex.europa.eu/legal-content/EN/TXT/PDF/?uri=CELEX:52009DC0147&from=EN (Accessed
  May 17, 2018).
- Cerri, C. E. P., and Coauthors, 2007: Predicted soil organic carbon stocks and changes in the Brazilian
   Amazon between 2000 and 2030. *Agric. Ecosyst. Environ.*, **122**, 58–72,
   doi:10.1016/j.agee.2007.01.008.
- Certini, G., 2005: Effects of fire on properties of forest soils: a review. *Oecologia*, 143, 1–10, doi:10.1007/s00442-004-1788-8. http://link.springer.com/10.1007/s00442-004-1788-8 (Accessed February 14, 2018).
- 17Chambers, R., and G. Conway, 1992: Sustainable rural livelihoods : practical concepts for the 21st18century.19Institute19https://opendocs.ids.ac.uk/opendocs/handle/123456789/775 (Accessed January 9, 2018).
- Chandio, N. H.; M. M. Anwar, M.M. & Chandio, A. A., 2011: Degradation of Indus Delta, Removal of
   Mangroves Forestland; its causes. A Case Study of Indus River Delta. *Sindh Univ. Res. Jour. (Sci.* Ser.), 43.
- Chasek, P., U. Safriel, S. Shikongo, and V. F. Fuhrman, 2015: Operationalizing Zero Net Land
   Degradation: The next stage in international efforts to combat desertification? *J. Arid Environ.*,
   112, 5–13, doi:10.1016/j.jaridenv.2014.05.020.
- Chen, S., and Coauthors, 2018a: Plant diversity enhances productivity and soil carbon storage. *Proc. Natl. Acad. Sci. U. S. A.*, **115**, 4027–4032, doi:10.1073/pnas.1700298114.
  http://www.ncbi.nlm.nih.gov/pubmed/29666315 (Accessed May 21, 2018).
- 29 —, and Coauthors, 2018b: Plant diversity enhances productivity and soil carbon storage. *Proc. Natl.* 30 *Acad. Sci. U. S. A.*, **115**, 4027–4032, doi:10.1073/pnas.1700298114.
- Choi, S.-D., K. Lee, and Y.-S. Chang, 2002: Large rate of uptake of atmospheric carbon dioxide by
  planted forest biomass in Korea. *Global Biogeochem. Cycles*, 16, 36-1-36–5,
  doi:10.1029/2002GB001914. http://doi.wiley.com/10.1029/2002GB001914 (Accessed May 21,
  2018).
- Ciais, P., and Coauthors, 2013: Carbon and Other Biogeochemical Cycles. *Climate Change 2013: The Physical Science Basis. Contribution of Working Group I to the Fifth Assessment Report of the Intergovernmental Panel on Climate Change*, J. Stocker, T.F., D. Qin, G.-K. Plattner, M. Tignor,
  S.K. Allen and V.B. and P.M.M. Boschung, A. Nauels, Y. Xia, Eds., Cambridge University Press,
  Cambridge, UK and New York, USA, 467–570.
- Classen, A. T., M. K. Sundqvist, J. A. Henning, G. S. Newman, J. A. M. Moore, M. A. Cregger, L. C.
  Moorhead, and C. M. Patterson, 2015: Direct and indirect effects of climate change on soil
  microbial and soil microbial-plant interactions: What lies ahead? *Ecosphere*, 6, art130,
  doi:10.1890/ES15-00217.1. http://doi.wiley.com/10.1890/ES15-00217.1 (Accessed May 2,
  2018).
- Clavel, J., R. Julliard, and V. Devictor, 2011: Worldwide decline of specialist species: toward a global
  functional homogenization? *Front. Ecol. Environ.*, 9, 222–228, doi:10.1890/080216.
  http://doi.wiley.com/10.1890/080216 (Accessed May 14, 2018).
- 48 Coe, R., F. Sinclair, and E. Barrios, 2014: Scaling up agroforestry requires research 'in' rather than 'for'

<sup>1 2018).</sup> 

development. *Curr. Opin. Environ. Sustain.*, 6, 73–77, doi:10.1016/J.COSUST.2013.10.013.
 https://www.sciencedirect.com/science/article/pii/S1877343513001437 (Accessed May 24, 2018).

- Conant, R. T., and Coauthors, 2011a: Temperature and soil organic matter decomposition rates synthesis of current knowledge and a way forward. *Glob. Chang. Biol.*, **17**, 3392–3404,
  doi:10.1111/j.1365-2486.2011.02496.x. http://doi.wiley.com/10.1111/j.1365-2486.2011.02496.x
  (Accessed May 23, 2018).
- methods
  <
- Conant, R. T., S. M. Ogle, E. A. Paul, and K. Paustian, 2011c: Measuring and monitoring soil organic
  carbon stocks in agricultural lands for climate mitigation. *Front. Ecol. Environ.*, 9, 169–173,
  doi:10.1890/090153. http://doi.wiley.com/10.1890/090153 (Accessed May 23, 2018).
- Connolly, J., and Coauthors, 2018: Weed suppression greatly increased by plant diversity in intensively
  managed grasslands: A continental-scale experiment. J. Appl. Ecol., 55, 852–862,
  doi:10.1111/1365-2664.12991. http://doi.wiley.com/10.1111/1365-2664.12991 (Accessed May
  21, 2018).
- Cook, C. W., and P. L. Sims, 1975: Drought and its relationship to dynamics of primary productivity
   and production of grazing animals. *Proceedings, Evaluation and Mapping of Tropical African Rangelands* http://www.fao.org/wairdocs/ILRI/x5543B/x5543b0l.htm (Accessed January 3,
   2018).
- Cooper, J. A. G., and J. Pile, 2014: The adaptation-resistance spectrum: A classification of
   contemporary adaptation approaches to climate-related coastal change. *Ocean Coast. Manag.*, 94,
   90–98, doi:10.1016/j.ocecoaman.2013.09.006.
- Coppus, R., and A. C. Imeson, 2002: Extreme events controlling erosion and sediment transport in a
  semi-arid sub-andean valley. *Earth Surf. Process. Landforms*, 27, 1365–1375,
  doi:10.1002/esp.435. http://doi.wiley.com/10.1002/esp.435 (Accessed May 22, 2018).
- 29
   Costanza, R., O. Pérez-Maqueo, M. L. Martinez, P. Sutton, S. J. Anderson, and K. Mulder, 2009: The

   30
   Value of Coastal Wetlands for Hurricane Protection. *http://dx.doi.org/10.1579/0044-* 

   31
   7447(2008)37[241:TVOCWF]2.0.CO;2, doi:10.1579/0044 

   32
   7447(2008)37[241:TVOCWF]2.0.CO;2. http://www.bioone.org/doi/abs/10.1579/0044 

   33
   7447(2008)37[241:TVOCWF]2.0.CO;2 (Accessed May 24, 2018).
- Côté, D., F. Girard, F. Hébert, S. Bouchard, R. Gagnon, and D. Lord, 2013: Is the closed-crown boreal
   forest resilient after successive stand disturbances? A quantitative demonstration from a case
   study. J. Veg. Sci., 24, 664–674, doi:10.1111/j.1654-1103.2012.01488.x.
- Cote, M., and A. J. Nightingale, 2012: Resilience thinking meets social theory. *Prog. Hum. Geogr.*, 36, 475–489, doi:10.1177/0309132511425708.
   http://journals.sagepub.com/doi/10.1177/0309132511425708 (Accessed May 25, 2018).
- Cowie, A.; Woolf, A.D.; Gaunt, J.; Brandão, M.; de la Rosa, R. A. . C. A., 2015: Biochar, carbon
  accounting and climate change. *Biochar for Environmental Management Science, Technology and Implementation Edited By Stephen Joseph, Johannes Lehmann. Taylor and Francis.* 763-794.
- Cox, S., P. Nabukalu, A. Paterson, W. Kong, and S. Nakasagga, 2018: Development of Perennial Grain
  Sorghum. *Sustainability*, **10**, 172, doi:10.3390/su10010172. http://www.mdpi.com/20711050/10/1/172 (Accessed May 21, 2018).
- 46 Cretney, R., 2014: Resilience for Whom? Emerging Critical Geographies of Socio-ecological
  47 Resilience. *Geogr. Compass*, 8, 627–640, doi:10.1111/gec3.12154.
  48 http://doi.wiley.com/10.1111/gec3.12154 (Accessed May 25, 2018).

- 1 Crews, T., W. Carton, and L. Olsson, 2018: Is the future of agriculture perennial? Imperatives and 2 opportunities to reinvent agriculture by shifting from annual monocultures to perennial 3 polycultures. Glob. Sustain., forthcomin, 35. 4 Crews, T. E., 2017: Closing the gap between grasslands and grain agriculture. Kansas J. Law Public 5 274-296. Policy. **26**. http://heinonline.org/HOL/Page?handle=hein.journals/kjpp26&div=25&g\_sent=1&casa\_token= 6 7 & collection=journals (Accessed October 19, 2017). 8 -, and B. E. Rumsey, 2017: What agriculture can learn from native ecosystems in building soil 9 organic matter: A review. Sustain., 9, 1–18, doi:10.3390/su9040578. Crews, T. E., J. Blesh, S. W. Culman, R. C. Hayes, E. Steen Jensen, M. C. Mack, M. B. Peoples, and 10 11 M. E. Schipanski, 2016a: Going where no grains have gone before: From early to mid-succession. Environ., 223, 223–238, 12 Agric. Ecosyst. doi:10.1016/j.agee.2016.03.012. 13 http://dx.doi.org/10.1016/j.agee.2016.03.012 (Accessed October 31, 2017). 14 —, and —, 2016b: Going where no grains have gone before: -. ---15 Ecosyst. Environ., 223, 223-238, From early to mid-succession. Agric. 16 doi:10.1016/j.agee.2016.03.012.
- Cui, G., and Coauthors, 2014: Estimation of forest carbon budget from land cover change in South and
  North Korea between 1981 and 2010. *J. Plant Biol.*, 57, 225–238, doi:10.1007/s12374-014-01653. http://link.springer.com/10.1007/s12374-014-0165-3 (Accessed May 21, 2018).
- Culman, S. W., S. S. Snapp, M. Ollenburger, B. Basso, and L. R. DeHaan, 2013: Soil and water quality
   rapidly responds to the perennial grain Kernza wheatgrass. *Agron. J.*, **105**, 735–744,
   doi:10.2134/agronj2012.0273.
- Cutter, S. L., L. Barnes, M. Berry, C. Burton, E. Evans, E. Tate, and J. Webb, 2008: A place-based
  model for understanding community resilience to natural disasters. *Glob. Environ. Chang.*, 18, 598–606, doi:10.1016/J.GLOENVCHA.2008.07.013.
  https://www.sciencedirect.com/science/article/pii/S0959378008000666 (Accessed May 25, 2018).
- Dardel, C., L. Kergoat, P. Hiernaux, M. Grippa, E. Mougin, P. Ciais, and C.-C. Nguyen, 2014: Rain-Use-Efficiency: What it Tells us about the Conflicting Sahel Greening and Sahelian Paradox. *Remote Sens.*, 6, 3446–3474, doi:10.3390/rs6043446. http://www.mdpi.com/2072-4292/6/4/3446/ (Accessed January 3, 2018).
- Dargie, G. C., S. L. Lewis, I. T. Lawson, E. T. A. Mitchard, S. E. Page, Y. E. Bocko, and S. A. Ifo,
  2017: Age, extent and carbon storage of the central Congo Basin peatland complex. *Nature*, 542,
  86–90, doi:10.1038/nature21048.
- Davin, E. L., N. de Noblet-Ducoudré, E. L. Davin, and N. de Noblet-Ducoudré, 2010: Climatic Impact
  of Global-Scale Deforestation: Radiative versus Nonradiative Processes. J. Clim., 23, 97–112,
  doi:10.1175/2009JCLI3102.1. http://journals.ametsoc.org/doi/abs/10.1175/2009JCLI3102.1
  (Accessed May 12, 2018).
- Davin, E. L., S. I. Seneviratne, P. Ciais, A. Olioso, and T. Wang, 2014: Preferential cooling of hot
  extremes from cropland albedo management. *Proc. Natl. Acad. Sci. U. S. A.*, **111**, 9757–9761,
  doi:10.1073/pnas.1317323111. http://www.ncbi.nlm.nih.gov/pubmed/24958872 (Accessed May
  12, 2018).
- 43 Davis, J., and D. Lopez-Carr, 2014: Migration, remittances and smallholder decision-making:
   44 Implications for land use and livelihood change in Central America. *Land use policy*, 36, 319–
   45 329, doi:10.1016/J.LANDUSEPOL.2013.09.001.
- https://www.sciencedirect.com/science/article/pii/S0264837713001701 (Accessed May 15, 2018).
- 48 Daye, D. D., and J. R. Healey, 2015: Impacts of land-use change on sacred forests at the landscape
   49 scale. *Glob. Ecol. Conserv.*, 3, 349–358, doi:10.1016/J.GECCO.2014.12.009.

1

https://www.sciencedirect.com/science/article/pii/S2351989414000961 (Accessed May

16.

- 2 2018). 3 DeHaan, L., M. Christians, J. Crain, and J. Poland, 2018: Development and Evolution of an Intermediate Wheatgrass Domestication Program. Sustainability, 10, 1499, doi:10.3390/su10051499. 4 5 http://www.mdpi.com/2071-1050/10/5/1499 (Accessed May 21, 2018). 6 DeHaan, L. R., and D. L. Van Tassel, 2014: Useful insights from evolutionary biology for developing perennial grain crops1. Am. J. Bot., 101, 1801-1819, doi:10.3732/ajb.1400084. 7 8 http://doi.wiley.com/10.3732/ajb.1400084 (Accessed May 21, 2018). 9 DeHaan, L. R., and Coauthors, 2016: A pipeline strategy for grain crop domestication. Crop Sci., 56, 10 917-930, doi:10.2135/cropsci2015.06.0356. 11 Demuzere, M., and Coauthors, 2014: Mitigating and adapting to climate change: Multi-functional and multi-scale assessment of green urban infrastructure. J. Environ. Manage., 146, 107-115, 12 doi:10.1016/J.JENVMAN.2014.07.025. 13 https://www.sciencedirect.com/science/article/pii/S0301479714003740 (Accessed May 17, 14 2018). 15 16 Descheemaeker, K., B. Muys, J. Nyssen, W. Sauwens, M. Haile, J. Poesen, D. Raes, and J. Deckers, 17 2009: Humus Form Development during Forest Restoration in Exclosures of the Tigray 18 Northern Ethiopia. Restor. Ecol., 17, 280-289, Highlands, doi:10.1111/j.1526-100X.2007.00346.x. http://doi.wiley.com/10.1111/j.1526-100X.2007.00346.x (Accessed June 2, 19 20 2018). 21 DG Environment News Alert Service, 2012: The Multifunctionality of Green Infrastructure. European 22 Belgium. Commission. Brussels. 40 pp. 23 http://ec.europa.eu/environment/nature/ecosystems/docs/Green\_Infrastructure.pdf (Accessed 24 May 17, 2018). 25 Díaz, G. I., L. Nahuelhual, C. Echeverría, and S. Marín, 2011: Drivers of land abandonment in Southern 26 Chile and implications for landscape planning. Landsc. Urban Plan., 99, 207-217, 27 doi:10.1016/j.landurbplan.2010.11.005. 28 Dignac, M.-F., and Coauthors, 2017: Increasing soil carbon storage: mechanisms, effects of agricultural 29 practices and proxies. A review. Agron. Sustain. Dev., 37, 14, doi:10.1007/s13593-017-0421-2. 30 http://link.springer.com/10.1007/s13593-017-0421-2 (Accessed May 11, 2018). Dimobe, K., A. Ouédraogo, S. Soma, D. Goetze, S. Porembski, and A. Thiombiano, 2015: Identification 31 32 of driving factors of land degradation and deforestation in the Wildlife Reserve of Bontioli 33 (Burkina Faso, West Africa). Glob. Ecol. Conserv., 4, 559–571, doi:10.1016/j.gecco.2015.10.006. 34 Dintwe, K., G. S. Okin, and Y. Xue, 2017: Fire-induced albedo change and surface radiative forcing in 35 sub-Saharan Africa savanna ecosystems: Implications for the energy balance. J. Geophys. Res. 36 122. 6186-6201, doi:10.1002/2016JD026318. Atmos.. 37 http://doi.wiley.com/10.1002/2016JD026318 (Accessed May 12, 2018). 38 Dissanayake, S., J. Asafu-Adjaye, and R. Mahadeva, 2017: Addressing climate change cause and effect 39 on land cover and land use in South Asia. Land use policy, 67, 352-366, 40 doi:10.1016/J.LANDUSEPOL.2017.06.003. https://www.sciencedirect.com/science/article/pii/S0264837716309310 (Accessed May 16, 41 42 2018). 43 Dixon, R. B., 1982: Women in Agriculture: Counting the Labor Force in Developing Countries. Popul. 44 Dev. Rev., 8, 539, doi:10.2307/1972379. https://www.jstor.org/stable/1972379?origin=crossref 45 (Accessed May 17, 2018). 46 Djoudi, H., and M. Brockhaus, 2011: Is adaptation to climate change gender neutral? Lessons from
- Djoudi, H., and M. Brockhaus, 2011: Is adaptation to climate change gender neutral? Lessons from
   communities dependent on livestock and forests in northern Mali. *Int. For. Rev.*, 13, 123–135,
   doi:10.1505/146554811797406606.
- 49 http://www.ingentaconnect.com/content/10.1505/146554811797406606 (Accessed May 16,

1	2018)
l	2010)

- Djoudi, H., B. Locatelli, C. Vaast, K. Asher, M. Brockhaus, and B. Basnett Sijapati, 2016: Beyond
  dichotomies: Gender and intersecting inequalities in climate change studies. *Ambio*, 45, 248–262,
  doi:10.1007/s13280-016-0825-2. http://link.springer.com/10.1007/s13280-016-0825-2 (Accessed
  May 16, 2018).
- Dommain, R., J. Couwenberg, and H. Joosten, 2011: Development and carbon sequestration of tropical
  peat domes in south-east Asia: Links to post-glacial sea-level changes and Holocene climate
  variability. *Quat. Sci. Rev.*, **30**, 999–1010, doi:10.1016/j.quascirev.2011.01.018.
- Don, A., J. Schumacher, and A. Freibauer, 2011: Impact of tropical land-use change on soil organic
  carbon stocks a meta-analysis. *Glob. Chang. Biol.*, **17**, 1658–1670, doi:10.1111/j.13652486.2010.02336.x.
- Donner, S., 2012: Sea level rise and the ongoing Battle of Tarawa. *Eos, Trans. Am. Geophys. Union*,
   93, 169–170, doi:10.1029/2012EO170001.
- Donner, S. D., and S. Webber, 2014: Obstacles to climate change adaptation decisions: a case study of
   sea-level rise and coastal protection measures in Kiribati. *Sustain. Sci.*, 9, 331–345,
   doi:10.1007/s11625-014-0242-z.
- Dooley, K., and S. Kartha, 2018: Land-based negative emissions: risks for climate mitigation and
  impacts on sustainable development. *Int. Environ. Agreements Polit. Law Econ.*, 18, 79–98,
  doi:10.1007/s10784-017-9382-9. http://link.springer.com/10.1007/s10784-017-9382-9 (Accessed
  March 16, 2018).
- Doss, C. R., 2002: Men's Crops? Women's Crops? The Gender Patterns of Cropping in Ghana. World
   Dev., 30, 1987–2000, doi:10.1016/S0305-750X(02)00109-2.
   https://www.sciencedirect.com/science/article/pii/S0305750X02001092 (Accessed May 16, 2018).
- Douglas, I., 2006: The local drivers of land degradation in South-East Asia. *Geogr. Res.*, 44, 123–134, doi:10.1111/j.1745-5871.2006.00373.x.
- Dregne, H. E., 1998: Desertification Assessment. *Methods for assessment of soil degradation*, R. Lal,
   Ed., CRC Press, Boca Raton, London, New York, Washington DC, 441–458.
- Drösler, M., L. V. Verchot, A. Freibauer, and G. Pan, 2013: Drained inland organic soils. 2013 Suppl.
   to 2006 IPCC Guidel. Natl. Greenh. Gas Invent. Wetl., 1–79.
- Dube, O. P., 2007: Fire weather and land degradation. *M.V.K. Sivakumar, N. Ndiang'ui (Eds.), Climate and Land Degradation, Springer*, 224–251.
- Dung, L. V., N. T. Tue, M. T. Nhuan, and K. Omori, 2016: Carbon storage in a restored mangrove
   forest in Can Gio Mangrove Forest Park, Mekong Delta, Vietnam. *For. Ecol. Manage.*, 380, 31–
   40, doi:10.1016/j.foreco.2016.08.032.
- Dupouey, J. L., E. Dambrine, J. D. Laffite, and C. Moares, 2002: Irreversible impact of past land use
  on forest soils and biodiversity. *Ecology*, 83, 2978–2984, doi:10.1890/00129658(2002)083[2978:IIOPLU]2.0.CO;2.
- 39 https://esajournals.onlinelibrary.wiley.com/doi/full/10.1890/0012-
- 40 9658%282002%29083%5B2978%3AIIOPLU%5D2.0.CO%3B2 (Accessed May 23, 2018).
- 41 Duvat, V., 2013: Coastal protection structures in Tarawa Atoll, Republic of Kiribati. *Sustain. Sci.*, 8,
   42 363–379, doi:10.1007/s11625-013-0205-9.
- 43 Duvat, V. K. E., A. K. Magnan, S. Etienne, C. Salmon, and C. Pignon-Mussaud, 2016: Assessing the
  44 impacts of and resilience to Tropical Cyclone Bejisa, Reunion Island (Indian Ocean). *Nat.*45 *Hazards*, 83, 601–640, doi:10.1007/s11069-016-2338-5.
- Ehnström, B., 2001: Leaving Dead Wood for Insects in Boreal Forests Suggestions for the Future.
   *Scand. J. For. Res.*, 16, 91–98, doi:10.1080/028275801300090681.

1	http://www.tandfonline.com/doi/abs/10.1080/028275801300090681 (Accessed May 26, 2018).
2 3 4 5 6 7	Eisenbies, M. H., W. M. Aust, J. A. Burger, and M. B. Adams, 2007: Forest operations, extreme flooding events, and considerations for hydrologic modeling in the Appalachians—A review. <i>For. Ecol. Manage.</i> , <b>242</b> , 77–98, doi:10.1016/j.foreco.2007.01.051. https://ac.els-cdn.com/S0378112707000746/1-s2.0-S0378112707000746-main.pdf?_tid=2ecd3669-3c0e-4f49-b501-b964be8ffd62&acdnat=1520241780_5f53e0bc68da2f0d2220c0d9136aa38b (Accessed March 5, 2018).
8 9	Ellbehri et al., 2017: FAO-IPCC Expert Meeting on Climate Change, Land Use and Food Security: Final Meeting Report. Rome, 156 pp.
10 11 12	Elmhirst, R., 2011: Introducing new feminist political ecologies. <i>Geoforum</i> , <b>42</b> , 129–132, doi:10.1016/j.geoforum.2011.01.006. http://linkinghub.elsevier.com/retrieve/pii/S001671851100008X (Accessed April 16, 2018).
13 14 15	Enright, N. J., J. B. Fontaine, D. M. J. S. Bowman, R. A. Bradstock, and R. J. Williams, 2015: Interval squeeze: Altered fire regimes and demographic responses interact to threaten woody species persistence as climate changes. <i>Front. Ecol. Environ.</i> , <b>13</b> , 265–272, doi:10.1890/140231.
16 17 18	Erb, KH., and Coauthors, 2017: Unexpectedly large impact of forest management and grazing on global vegetation biomass. <i>Nature</i> , <b>553</b> , 73–76, doi:10.1038/nature25138. http://www.nature.com/doifinder/10.1038/nature25138 (Accessed May 26, 2018).
19 20 21	Ericksen, P. J., J. S. I. Ingram, and D. M. Liverman, 2009: Food security and global environmental change: emerging challenges. <i>Environ. Sci. Policy</i> , <b>12</b> , 373–377, doi:10.1016/j.envsci.2009.04.007.
22 23 24	Eriksen, Siri, H., and K. O'Brien, 2007: Vulnerability, poverty and the need for sustainable adaptation measures. <i>Clim. Policy</i> , <b>7</b> , 337–352, doi:10.1080/14693062.2007.9685660. http://www.tandfonline.com/doi/abs/10.1080/14693062.2007.9685660 (Accessed May 14, 2018).
25 26 27	Esteves, T. C. J., and Coauthors, 2012: Mitigating land degradation caused by wildfire: Application of the PESERA model to fire-affected sites in central Portugal. <i>Geoderma</i> , <b>191</b> , 40–50, doi:10.1016/j.geoderma.2012.01.001. http://dx.doi.org/10.1016/j.geoderma.2012.01.001.
28 29 30 31	<ul> <li>Esteves, V. P. P., E. M. M. Esteves, D. J. Bungenstab, G. L. D. Feijó, O. de Q. F. Araújo, and C. do R. V. Morgado, 2017: Assessment of greenhouse gases (GHG) emissions from the tallow biodiesel production chain including land use change (LUC). J. Clean. Prod., 151, 578–591, doi:10.1016/j.jclepro.2017.03.063.</li> </ul>
32 33 34	Etemadi, H., S. Z. Samadi, M. Sharifikia, and J. M. Smoak, 2016: Assessment of climate change downscaling and non-stationarity on the spatial pattern of a mangrove ecosystem in an arid coastal region of southern Iran. <i>Theor. Appl. Climatol.</i> , <b>126</b> , 35–49, doi:10.1007/s00704-015-1552-5.
35 36	eThekwini Municipality, 2014: <i>Durban Climate Change Strategy</i> . Durban, South Africa, 54 pp. http://www.durban.gov.za/City_Services/energyoffice/Documents/DCCS_Final-Draft (4).pdf.
37 38 39	Evans, S. E., and M. D. Wallenstein, 2014: Climate change alters ecological strategies of soil bacteria. <i>Ecol. Lett.</i> , <b>17</b> , 155–164, doi:10.1111/ele.12206. http://www.ncbi.nlm.nih.gov/pubmed/24261594 (Accessed May 2, 2018).
40 41 42 43 44	Fairhead, J., and I. Scoones, 2005: Local knowledge and the social shaping of soil investments: critical perspectives on the assessment of soil degradation in Africa. <i>Land use policy</i> , 22, 33–41, doi:10.1016/J.LANDUSEPOL.2003.08.004. https://www.sciencedirect.com/science/article/pii/S0264837704000183 (Accessed April 28, 2018).
45 46	Fang, Y., B. Singh, and B. P. Singh, 2015: Effect of temperature on biochar priming effects and its stability in soils. <i>Soil Biol. Biochem.</i> , 80, 136–145, doi:10.1016/j.soilbio.2014.10.006.

47 —, B. P. Singh, P. Matta, A. L. Cowie, and L. Van Zwieten, 2017: Temperature sensitivity and
 48 priming of organic matter with different stabilities in a Vertisol with aged biochar. *Soil Biol.*

- 1 *Biochem.*, **115**, 346–356, doi:10.1016/j.soilbio.2017.09.004.
- FAO, 1993: Smyth, A.J. and Dumanski, J. FESLM: An international framework for evaluating
  sustainable land management. A discussion paper. World Soil Resources Report 73.
  http://www.fao.org/docrep/T1079E/T1079E00.htm. pp.
- 5 —, 2007: Land evaluation: towards a revised framework. Land and Water Discussion Paper No. 6.
   6 Rome, Italy,.
- Faran, T. S., and L. Olsson, 2018: Geoengineering: neither economical, nor ethical—a risk–reward
  nexus analysis of carbon dioxide removal. *Int. Environ. Agreements Polit. Law Econ.*, 18, 63–77,
  doi:10.1007/s10784-017-9383-8. http://link.springer.com/10.1007/s10784-017-9383-8 (Accessed
  March 16, 2018).
- Fenner, N., R. Williams, H. Toberman, S. Hughes, B. Reynolds, and C. Freeman, 2011: Decomposition
  'hotspots' in a rewetted peatland: implications for water quality and carbon cycling. *Hydrobiologia*, 674, 51–66, doi:10.1007/s10750-011-0733-1.
  http://link.springer.com/10.1007/s10750-011-0733-1 (Accessed February 14, 2018).
- Fernandes, K., L. Verchot, W. Baethgen, V. Gutierrez-Velez, M. Pinedo-Vasquez, and C. Martius,
   2017: Heightened fire probability in Indonesia in non-drought conditions: The effect of increasing
   temperatures. *Environ. Res. Lett.*, 12, doi:10.1088/1748-9326/aa6884.
- Fernández-Romero, M. L., B. Lozano-García, and L. Parras-Alcántara, 2014: Topography and land use
   change effects on the soil organic carbon stock of forest soils in Mediterranean natural areas.
   *Agric. Ecosyst. Environ.*, **195**, 1–9, doi:10.1016/j.agee.2014.05.015.
- Ferreira, A. J. D., C. O. A. Coelho, C. J. Ritsema, A. K. Boulet, and J. J. Keizer, 2008: Soil and water
   degradation processes in burned areas: Lessons learned from a nested approach. *Catena*, 74, 273–
   285, doi:10.1016/j.catena.2008.05.007.
- Feyisa, G. L., K. Dons, and H. Meilby, 2014: Efficiency of parks in mitigating urban heat island effect:
  An example from Addis Ababa. *Landsc. Urban Plan.*, **123**, 87–95,
  doi:10.1016/J.LANDURBPLAN.2013.12.008.
- https://www.sciencedirect.com/science/article/pii/S0169204613002399 (Accessed May 17, 2018).
- Finn, J. A., and Coauthors, 2013: Ecosystem function enhanced by combining four functional types of
  plant species in intensively managed grassland mixtures: a 3-year continental-scale field
  experiment. J. Appl. Ecol., 50, 365–375, doi:10.1111/1365-2664.12041.
  http://doi.wiley.com/10.1111/1365-2664.12041 (Accessed May 21, 2018).
- Fischer, G., M. Shah, H. van Velthuizen, and F. Nachtergaele, 2009: Agro-ecological zones assessment.
   *Land Use, Land Cover and Soil Sciences Volume III: Land Use Planning*, Eolss Publishers Co.,
   Oxford, UK, 61–81
   https://books.google.se/books?hl=sv&lr=&id=zIXTCwAAQBAJ&oi=fnd&pg=PA61&dq=fisch
   er+shah+velthuizen+nachtergaele&ots=STeVQMCmdi&sig=PuZFjsGvw2fyzxKno3HeMriYVT
   & k&redir\_esc=y#v=onepage&q=fischer shah velthuizen nachtergaele&f=false (Accessed May 15,
- 39 2018).
- Fischer, J., and Coauthors, 2014: Land Sparing Versus Land Sharing: Moving Forward. *Conserv. Lett.*,
  7, 149–157, doi:10.1111/conl.12084. http://doi.wiley.com/10.1111/conl.12084 (Accessed May 21, 2018).
- Flannigan, M.D., Logan, K.A., Amiro, B.D., Skinner, W.R., and Stocks, B. J., 2005: Future area burned
  in Canada.pdf. *Clim. Change*, **72**, 1–16, doi:10.1007/s10584-005-5935-y.
- Flannigan, M., B. Stocks, M. Turetsky, and M. Wotton, 2009: Impacts of climate change on fire activity
  and fire management in the circumboreal forest. *Glob. Chang. Biol.*, 15, 549–560,
  doi:10.1111/j.1365-2486.2008.01660.x.
- 48 Flannigan, M. D., B. D. Amiro, K. A. Logan, B. J. Stocks, and B. M. Wotton, 2005: Forest fires and

- 1 climate change in the 21ST century. *Mitig. Adapt. Strateg. Glob. Chang.*, **11**, 847–859, doi:10.1007/s11027-005-9020-7.
- Foley, J., G. Asner, M. Costa, ... M. C.-F. in E., and undefined 2007, Amazonia revealed: forest
   degradation and loss of ecosystem goods and services in the Amazon Basin. *Wiley Online Libr.*,.
   http://onlinelibrary.wiley.com/doi/10.1890/1540-
- 6 9295(2007)5%5B25:ARFDAL%5D2.0.CO;2/full (Accessed December 28, 2017).
- Foley, J. A., and Coauthors, 2005: Global consequences of land use. *Science*, 309, 570–574,
  doi:10.1126/science.1111772. http://www.ncbi.nlm.nih.gov/pubmed/16040698 (Accessed May 11, 2018).
- Foley, J. A., and Coauthors, 2011: Solutions for a cultivated planet. *Nature*, 478, 337–342, doi:10.1038/nature10452. http://www.nature.com/articles/nature10452 (Accessed May 24, 2018).
- Forest Europe, 2016: Sustainable Forest Management Implementation. Sustain. For. Manag.
   *Implement.*,.
- Forsyth, T., 1996: Science, myth and knowledge: Testing himalayan environmental degradation in
  Thailand. *Geoforum*, 27, 375–392, doi:10.1016/S0016-7185(96)00020-6.
  https://www.sciencedirect.com/science/article/pii/S0016718596000206 (Accessed April 16, 2018).
- 18 French, P. W., 2001: Coastal Defences: Processes, Problems and Solutions. Routledge, London,.
- Friedrich, T., R. Derpsch, and A. Kassam, 2012: Overview of the global spread of conservation
   agriculture. F. Actions Sci. Reports, 1–7, doi:10.1201/9781315365800-4.
- Frolking, S., J. Talbot, M. C. Jones, C. C. Treat, J. B. Kauffman, E.-S. Tuittila, and N. Roulet, 2011:
  Peatlands in the Earth's 21st century climate system. *Environ. Rev.*, 19, 371–396, doi:10.1139/a11-014.
- Fryd, O., S. Pauleit, and O. Bühler, 2011: CAB reviews. *CAB Rev. Perspect. Agric. Vet. Sci. Nutr. Nat. Resour.*, 6, 1–18. https://www.cabdirect.org/cabdirect/abstract/20113401203 (Accessed May 17, 2018).
- Gabrielsson, S., S. Brogaard, and A. Jerneck, 2013: Living without buffers—illustrating climate
  vulnerability in the Lake Victoria basin. *Sustain. Sci.*, 8, 143–157, doi:10.1007/s11625-012-0191http://link.springer.com/10.1007/s11625-012-0191-3 (Accessed May 16, 2018).
- Gamoun, M., 2016: Rain Use Efficiency, Primary Production and Rainfall Relationships in Desert
   Rangelands of Tunisia. L. Degrad. Dev., 27, 738–747, doi:10.1002/ldr.2418.
   http://doi.wiley.com/10.1002/ldr.2418 (Accessed January 3, 2018).
- M. Tarhouni, A. O. Belgacem, M. Neffati, and B. Hanchi, 2011: Response of Different Arid
   Rangelands to Protection and Drought. *Arid L. Res. Manag.*, 25, 372–378,
   doi:10.1080/15324982.2011.611578.
- 36
   http://www.tandfonline.com/doi/abs/10.1080/15324982.2011.611578
   (Accessed January 3, 2018).
- Garbrecht, J. D., and X. C. Zhang, 2015: Soil Erosion from Winter Wheat Cropland under Climate
  Change in Central Oklahoma. *Appl. Eng. Agric.*, **31**, 439–454, doi:10.13031/aea.31.10998.
  http://elibrary.asabe.org/abstract.asp?aid=45622&t=3&dabs=Y&redir=&redirType= (Accessed
  May 23, 2018).
- 42 —, J. L. Steiner, and A. Cox, Craig, 2007: The times they are changing: soil and water conservation
   43 in the 21st century. *Hydrol. Process.*, 21, 2677–2679.
- García-Ruiz, J. M., S. Beguería, E. Nadal-Romero, J. C. González-Hidalgo, N. Lana-Renault, and Y.
   Sanjuán, 2015a: A meta-analysis of soil erosion rates across the world. *Geomorphology*, 239, 160–
   173, doi:10.1016/J.GEOMORPH.2015.03.008.
- 47 https://www.sciencedirect.com/science/article/pii/S0169555X1500149X (Accessed March 9, 2018).

1 2 3 4	<ul> <li>,,,,, and, 2015b: A meta-analysis of soil erosion rates across the world. <i>Geomorphology</i>, 239, 160–173, doi:10.1016/j.geomorph.2015.03.008. http://www.sciencedirect.com/science/article/pii/S0169555X1500149X (Accessed October 19, 2017).</li> </ul>
5 6 7	Garcin, Y., and Coauthors, 2018: Early anthropogenic impact on Western Central African rainforests 2,600 y ago. <i>Proc. Natl. Acad. Sci. U. S. A.</i> , <b>115</b> , 3261–3266, doi:10.1073/pnas.1715336115. http://www.ncbi.nlm.nih.gov/pubmed/29483260 (Accessed May 12, 2018).
8 9 10	Gaveau, D. L. a, and Coauthors, 2014: Major atmospheric emissions from peat fires in Southeast Asia during non-drought years: evidence from the 2013 Sumatran fires. <i>Sci. Rep.</i> , <b>4</b> , 1–7, doi:10.1038/srep06112.
11 12 13 14	Gebara,M.,andA.Agrawal,2017:Beyond Rewards and Punishments in the BrazilianAmazon: Practical Implications of the REDD+Discourse. Forests, 8, 66, doi:10.3390/f8030066. http://www.mdpi.com/1999-4907/8/3/66(Accessed May 27, 2018).
15 16	Geist, H. J., and E. F. Lambin, 2002: Proximate Causes and Underlying Driving Forces of Tropical Deforestation. <i>Bioscience</i> , <b>52</b> , 143, doi:10.1641/0006-3568(2002)052[0143:PCAUDF]2.0.CO;2.
17 18 19	<ul> <li>Gelaw, A. M., B. R. Singh, and R. Lal, 2014: Soil organic carbon and total nitrogen stocks under different land uses in a semi-arid watershed in Tigray, Northern Ethiopia. <i>Agric. Ecosyst. Environ.</i>, 188, 256–263, doi:10.1016/j.agee.2014.02.035.</li> </ul>
20 21 22 23	Gibbs, H. K., and J. M. Salmon, 2015: Mapping the world's degraded lands. <i>Appl. Geogr.</i> , 57, 12–21, doi:10.1016/J.APGEOG.2014.11.024. https://www.sciencedirect.com/science/article/pii/S0143622814002793 (Accessed November 2, 2017).
24 25 26 27	Gill, S, J Handley, A Ennos, and S. Pauleit, 2007: Adapting Cities for Climate Change: The Role of the Green Infrastructure. <i>Built Environ.</i> , <b>33</b> , 115–133, doi:10.2148/benv.33.1.115. http://openurl.ingenta.com/content/xref?genre=article&issn=0263- 7960&volume=33&issue=1&spage=115 (Accessed May 17, 2018).
28 29 30	Girard, F., S. Payette, and R. Gagnon, 2008: Rapid expansion of lichen woodlands within the closed- crown boreal forest zone over the last 50 years caused by stand disturbances in eastern Canada. J. <i>Biogeogr.</i> , 35, 529–537, doi:10.1111/j.1365-2699.2007.01816.x.
31 32 33 34	<ul> <li>Girard, F., S. Payette, R. Gagnon, F. Girard1, S. Payette1, R. Gagnon2, and F. Girard, 2009: Origin of the Lichen-Spruce Woodland in the Closed-Crown Forest Zone of Eastern Canada. <i>Source Glob. Ecol. Biogeogr. Glob. Ecol. Biogeogr. Ecol. Biogeogr.</i>, 18, 291–303. http://www.jstor.org/stable/40205705 (Accessed December 7, 2017).</li> </ul>
35 36 37	<ul> <li>Gisladottir, G., and M. Stocking, 2005: Land degradation control and its global environmental benefits.</li> <li>L. Degrad. Dev., 16, 99–112, doi:10.1002/ldr.687. http://doi.wiley.com/10.1002/ldr.687</li> <li>(Accessed October 19, 2017).</li> </ul>
38 39 40 41 42	<ul> <li>Gladwin, C. H., A. M. Thomson, J. S. Peterson, and A. S. Anderson, 2001: Addressing food security in Africa via multiple livelihood strategies of women farmers. <i>Food Policy</i>, 26, 177–207, doi:10.1016/S0306-9192(00)00045-2.</li> <li>https://www.sciencedirect.com/science/article/pii/S0306919200000452 (Accessed May 16, 2018).</li> </ul>
43 44	Gliński, J., J. Horabik, and J. Lipiec, eds., 2011: <i>Encyclopedia of Agrophysics</i> . Springer Netherlands, Dordrecht, http://link.springer.com/10.1007/978-90-481-3585-1 (Accessed January 3, 2018).
45 46	Glover, J. D., and Coauthors, 2010: Harvested perennial grasslands provide ecological benchmarks for agricultural sustainability. <i>Agric. Ecosyst. Environ.</i> , <b>137</b> , 3–12, doi:10.1016/j.agee.2009.11.001.
47 48	Godfray, H. C. J., and Coauthors, 2010: Food security: the challenge of feeding 9 billion people.Science,327,812–818,doi:10.1126/science.1185383.

- 1 http://www.ncbi.nlm.nih.gov/pubmed/20110467 (Accessed May 21, 2018).
- Gonzalez-Hidalgo, J. C., M. de Luis, and R. J. Batalla, 2009: Effects of the largest daily events on total
  soil erosion by rainwater. An analysis of the USLE database. *Earth Surf. Process. Landforms*, 34,
  2070–2077, doi:10.1002/esp.1892. http://doi.wiley.com/10.1002/esp.1892 (Accessed March 9,
  2018).
- Gonzalez-Hidalgo, J. C., R. J. Batalla, A. Cerda, and M. de Luis, 2012: A regional analysis of the effects
  of largest events on soil erosion. *CATENA*, **95**, 85–90, doi:10.1016/J.CATENA.2012.03.006.
  https://www.sciencedirect.com/science/article/pii/S0341816212000616?via%3Dihub (Accessed
  March 9, 2018).
- Goodland, R., 2014: A fresh look at livestock greenhouse gas emissions and mitigation potential in
   Europe. *Glob. Chang. Biol.*, 20, 2042–2044, doi:10.1111/gcb.12454.
- Gosling, S. N., R. G. Taylor, N. W. Arnell, and M. C. Todd, 2011: A comparative analysis of projected
   impacts of climate change on river runoff from global and catchment-scale hydrological models.
   *Hydrol. Earth Syst. Sci.*, 15, 279–294, doi:10.5194/hess-15-279-2011. http://www.hydrol-earth syst-sci.net/15/279/2011/ (Accessed March 5, 2018).
- Gough, C., and Vaughan, 2015: Synthesising existing knowledge on the feasibility of BECCS.
   http://avoid-net-uk.cc.ic.ac.uk/wp-content/uploads/delightful-downloads/2015/07/Synthesising existing-knowledge-on-the-feasibility-of-BECCS-AVOID-2\_WPD1a\_v1.pdf (Accessed March
   16, 2018).
- 20 Government of Tuvalu, 2006: National Action Plan to Combat Land Degradation and Drought.
   21 Funafuti,.
- Graham, O. P., 1992: Survey of land degradation in New South Wales, Australia. *Environ. Manage.*,
   16, 205–223, doi:10.1007/BF02393826.
- Grainger, A., 2009: The role of science in implementing international environmental agreements: The
  case of desertification. L. Degrad. Dev., 20, 410–430, doi:10.1002/ldr.898.
  http://doi.wiley.com/10.1002/ldr.898 (Accessed May 12, 2018).
- Grandy, A. S., and G. P. Robertson, 2006a: Aggregation and Organic Matter Protection Following
  Tillage of a Previously Uncultivated Soil. Soil Sci. Soc. Am. J., 70, 1398,
  doi:10.2136/sssaj2005.0313. https://www.soils.org/publications/sssaj/abstracts/70/4/1398
  (Accessed May 21, 2018).
- 31 , and , 2006b: Aggregation and Organic Matter Protection Following Tillage of a Previously
   32 Uncultivated Soil. *Soil Sci. Soc. Am. J.*, **70**, 1398, doi:10.2136/sssaj2005.0313.
- 33 —, and J. C. Neff, 2008: Molecular C dynamics downstream: The biochemical decomposition
   34 sequence and its impact on soil organic matter structure and function. *Sci. Total Environ.*, 404,
   35 297–307, doi:10.1016/j.scitotenv.2007.11.013.
- Grassini, P., K. M. Eskridge, and K. G. Cassman, 2013: Distinguishing between yield advances and
   yield plateaus in historical crop production trends. *Nat. Commun.*, 4, 2918,
   doi:10.1038/ncomms3918. http://www.nature.com/articles/ncomms3918 (Accessed May 23,
   2018).
- Gray, C., and R. Bilsborrow, 2013: Environmental Influences on Human Migration in Rural Ecuador.
   *Demography*, **50**, 1217–1241, doi:10.1007/s13524-012-0192-y.
   http://link.springer.com/10.1007/s13524-012-0192-y (Accessed May 15, 2018).
- Green, R. E., S. J. Cornell, J. P. W. Scharlemann, and A. Balmford, 2005: Farming and the fate of wild
  nature. Science, 307, 550–555, doi:10.1126/science.1106049.
  http://www.ncbi.nlm.nih.gov/pubmed/15618485 (Accessed May 21, 2018).
- Greve, P., B. Orlowsky, B. Mueller, J. Sheffield, M. Reichstein, and S. I. Seneviratne, 2014: Global
  assessment of trends in wetting and drying over land. *Nat. Geosci.*, 7, 716–721,
  doi:10.1038/ngeo2247. http://www.nature.com/doifinder/10.1038/ngeo2247 (Accessed January

- 1 9, 2018).
- Gumbricht, T., R. M. Roman-Cuesta, L. Verchot, M. Herold, F. Wittmann, E. Householder, N. Herold,
  and D. Murdiyarso, 2017: An expert system model for mapping tropical wetlands and peatlands
  reveals South America as the largest contributor. *Glob. Chang. Biol.*, 23, 3581–3599,
  doi:10.1111/gcb.13689.
- Halvorson, W. L., A. E. Castellanos, and J. Murrieta-Saldivar, 2003: Sustainable Land Use Requires
  Attention to Ecological Signals. *Environ. Manage.*, 32, 551–558, doi:10.1007/s00267-003-28896.
- Hamilton, S. E., and D. Casey, 2016: Creation of a high spatio-temporal resolution global database of
  continuous mangrove forest cover for the 21st century (CGMFC-21). *Glob. Ecol. Biogeogr.*, 25,
  729–738, doi:10.1111/geb.12449.
- Hamza, M. A., and W. K. Anderson, 2005: Soil compaction in cropping systems. *Soil Tillage Res.*, 82, 13 121–145, doi:10.1016/j.still.2004.08.009.
- 14 http://linkinghub.elsevier.com/retrieve/pii/S0167198704001849 (Accessed February 14, 2018).
- Hansen, M. C., and Coauthors, 2013: High-Resolution Global Maps of 21st-Century Forest Cover
   Change. *Science* (80-. )., 342, 850–853.
- Hansen, R., and Coauthors, 2016: Advanced approaches and strategies for urban green infrastucture
   planning and implementation. Brussels, Belgium, 204 pp. http://greensurge.eu/working packages/wp5/files/D5\_2\_Hansen\_et\_al\_2016\_Advanced\_UGI\_Planning\_and\_Implementation\_
   v3.pdf.
- Havlik, P., and Coauthors, 2014: Climate change mitigation through livestock system transitions. *Proc. Natl. Acad. Sci.*, **111**, 3709–3714, doi:10.1073/pnas.1308044111.
- Hayes, R., and Coauthors, 2018: The Performance of Early-Generation Perennial Winter Cereals at 21
  Sites across Four Continents. *Sustainability*, **10**, 1124, doi:10.3390/su10041124.
  http://www.mdpi.com/2071-1050/10/4/1124 (Accessed May 21, 2018).
- He, Y., and Coauthors, 2017: Effects of biochar application on soil greenhouse gas fluxes: a metaanalysis. *GCB Bioenergy*, 9, 743–755, doi:10.1111/gcbb.12376.
   http://doi.wiley.com/10.1111/gcbb.12376 (Accessed December 1, 2017).
- Hecht, and S. B., 1983: Cattle ranching in the eastern Amazon : Environmental and social implications.
   *The dilemma of Amazonian Development*, E.F. Moran, Ed., Westview Press, Boulder, CO, USA, 155–188 https://ci.nii.ac.jp/naid/10021062539/ (Accessed May 15, 2018).
- Hecht, S. B., and S. S. Saatchi, 2007: Globalization and Forest Resurgence: Changes in Forest Cover
   in El Salvador. *Bioscience*, **57**, 663–672, doi:10.1641/B570806.
   http://academic.oup.com/bioscience/article/57/8/663/284611/Globalization-and-Forest Resurgence-Changes-in (Accessed May 15, 2018).
- Hedley, C., 2015: The role of precision agriculture for improved nutrient management on farms. J. Sci.
   *Food Agric.*, 95, 12–19, doi:10.1002/jsfa.6734. http://doi.wiley.com/10.1002/jsfa.6734 (Accessed
   May 21, 2018).
- Held, I. M., and B. J. Soden, 2006: Robust Responses of the Hydrological Cycle to Global Warming.
   J. Clim., 19, 5686–5699, doi:10.1175/JCLI3990.1.
   http://journals.ametsoc.org/doi/abs/10.1175/JCLI3990.1 (Accessed November 14, 2017).
- Hendrix, C. S., 2018: Searching for climate-conflict links. *Nat. Clim. Chang.*, 8, 190–191,
   doi:10.1038/s41558-018-0083-3. http://www.nature.com/articles/s41558-018-0083-3 (Accessed
   May 15, 2018).
- Herbert, E. R., and Coauthors, 2015: A global perspective on wetland salinization: ecological
  consequences of a growing threat to freshwater wetlands. *Ecosphere*, 6, art206,
  doi:10.1890/ES14-00534.1. http://doi.wiley.com/10.1890/ES14-00534.1 (Accessed December
  27, 2017).

- Hergoualc'h, K., E. Blanchart, U. Skiba, C. Hénault, and J. M. Harmand, 2012: Changes in carbon stock
   and greenhouse gas balance in a coffee (Coffea arabica) monoculture versus an agroforestry
   system with Inga densiflora, in Costa Rica. *Agric. Ecosyst. Environ.*, 148, 102–110,
   doi:10.1016/j.agee.2011.11.018.
- 5 —, V. H. Gutiérrez-vélez, M. Menton, and L. V Verchot, 2017: Forest Ecology and Management
  6 Characterizing degradation of palm swamp peatlands from space and on the ground: An
  7 exploratory study in the Peruvian Amazon. *For. Ecol. Manage.*, **393**, 63–73,
  8 doi:10.1016/j.foreco.2017.03.016.
- Herrick, J. E. . O. E. S. and J. W. K., 2013: Land degradation and climate change: a sin of omission?
   *Front. Ecol. Env.*, 11, 283–283.
- Hobbs, P. R., K. Sayre, and R. Gupta, 2008: The role of conservation agriculture in sustainable
   agriculture. *Philos. Trans. R. Soc. Lond. B. Biol. Sci.*, 363, 543–555, doi:10.1098/rstb.2007.2169.
- Hofer, D., M. Suter, E. Haughey, J. A. Finn, N. J. Hoekstra, N. Buchmann, and A. Lüscher, 2016: Yield
  of temperate forage grassland species is either largely resistant or resilient to experimental summer
  drought. J. Appl. Ecol., 53, 1023–1034, doi:10.1111/1365-2664.12694.
  http://doi.wiley.com/10.1111/1365-2664.12694 (Accessed May 21, 2018).
- Hogg, E. (Ted), and R. W. Wein, 2005: Impacts of drought on forest growth and regeneration following
  fire in southwestern Yukon, Canada. *Can. J. For. Res.*, **35**, 2141–2150, doi:10.1139/x05-120.
  http://www.nrcresearchpress.com.ezproxy.library.uvic.ca/doi/pdf/10.1139/x05-120 (Accessed
  December 7, 2017).
- Högy, P., and A. Fangmeier, 2008: Effects of elevated atmospheric CO2 on grain quality of wheat. J. *Cereal* Sci., 48, 580–591, doi:10.1016/J.JCS.2008.01.006.
  https://www.sciencedirect.com/science/article/pii/S0733521008000428 (Accessed May 31, 2018).
- Holden, S. R., and K. K. Treseder, 2013: A meta-analysis of soil microbial biomass responses to forest
   disturbances. *Front. Microbiol.*, 4, 163, doi:10.3389/fmicb.2013.00163.
   http://www.ncbi.nlm.nih.gov/pubmed/23801985 (Accessed May 2, 2018).
- Holz, A., S. W. Wood, T. T. Veblen, and D. M. J. S. Bowman, 2015: Effects of high-severity fire drove
  the population collapse of the subalpine Tasmanian endemic conifer Athrotaxis cupressoides. *Glob. Chang. Biol.*, 21, 445–458, doi:10.1111/gcb.12674.
- Homer-Dixon, T. F., J. H. Boutwell, and G. W. Rathjens, 1993: Environmental Change and Violent
   Conflict. *Sci. Am.*, 268, 38–45, doi:10.2307/24941373. http://www.jstor.org/stable/24941373
   (Accessed May 15, 2018).
- Le Houerou, H. N., 1984: Rain use efficiency: a unifying concept in arid-land ecology. *J. Arid Environ.*,
   7, 213–247. http://agris.fao.org/agris-search/search.do?recordID=US201301473751 (Accessed
   January 3, 2018).
- Houerou, H. N. Le, and C. H. Hoste, 1977: Rangeland Production and Annual Rainfall Relations in the
  Mediterranean Basin and in the African Sahelo-Sudanian Zone. *J. Range Manag.*, 30, 181,
  doi:10.2307/3897463. http://www.jstor.org/stable/3897463?origin=crossref (Accessed January 3,
  2018).
- Le Houérou, H. N., 1996: Climate change, drought and desertification. J. Arid Environ., 34, 133–185,
  doi:10.1006/JARE.1996.0099.
- http://www.sciencedirect.com/science/article/pii/S0140196396900993 (Accessed January 3, 2018).
- Houghton, R. A., and A. A. Nassikas, 2017: Global and regional fluxes of carbon from land use and
  land cover change 1850–2015. *Global Biogeochem. Cycles*, **31**, 456–472,
  doi:10.1002/2016GB005546.
- 48 Houghton, R. A., and A. A. Nassikas, 2018: Negative emissions from stopping deforestation and forest

- 1
   degradation, globally. Glob. Chang. Biol., 24, 350–359, doi:10.1111/gcb.13876.

   2
   http://doi.wiley.com/10.1111/gcb.13876 (Accessed March 16, 2018).
- Houspanossian, J., M. Nosetto, and E. G. Jobbágy, 2013: Radiation budget changes with dry forest
  clearing in temperate Argentina. *Glob. Chang. Biol.*, **19**, 1211–1222, doi:10.1111/gcb.12121.
  http://doi.wiley.com/10.1111/gcb.12121 (Accessed May 12, 2018).
- Huang, G., and Coauthors, 2018: Performance, Economics and Potential Impact of Perennial Rice PR23
  Relative to Annual Rice Cultivars at Multiple Locations in Yunnan Province of China. *Sustainability*, 10, 1086, doi:10.3390/su10041086. http://www.mdpi.com/2071-1050/10/4/1086
  (Accessed May 21, 2018).
- Huang, J., H. Yu, X. Guan, G. Wang, and R. Guo, 2015: Accelerated dryland expansion under
  climate change. *Nat. Clim. Chang.*, 6, 166, doi:10.1038/nclimate2837.
  http://www.nature.com/doifinder/10.1038/nclimate2837 (Accessed January 9, 2018).
- Huber-Sannwald, E., M. Ribeiro Palacios, J. T. Arredondo Moreno, M. Braasch, R. M. Martinez Pena,
  J. G. de Alba Verduzco, and K. Monzalvo Santos, 2012: Navigating challenges and opportunities
  of land degradation and sustainable livelihood development in dryland social-ecological systems:
  a case study from Mexico. *Philos. Trans. R. Soc. B Biol. Sci.*, 367, 3158–3177,
  doi:10.1098/rstb.2011.0349.
- Hungate, B. A., and Coauthors, 2017: The economic value of grassland species for carbon storage. *Sci. Adv.*, **3**, e1601880, doi:10.1126/sciadv.1601880.
   http://advances.sciencemag.org/lookup/doi/10.1126/sciadv.1601880 (Accessed May 21, 2018).
- Huxman, T. E., and Coauthors, 2004: Convergence across biomes to a common rain-use efficiency.
   *Nature*, **429**, 651–654, doi:10.1038/nature02561.
   http://www.nature.com/doifinder/10.1038/nature02561 (Accessed January 3, 2018).
- Illius, A., T. O.-E. applications, and undefined 1999, On the relevance of nonequilibrium concepts to
   arid and semiarid grazing systems. Wiley Online Libr.,.
   http://onlinelibrary.wiley.com/doi/10.1890/1051-0761(1999)009[0798:OTRONC]2.0.CO;2/full
   (Accessed December 28, 2017).
- Ilman, M., P. Dargusch, P. Dart, and Onrizal, 2016: A historical analysis of the drivers of loss and
  degradation of Indonesia's mangroves. *Land use policy*, 54, 448–459,
  doi:10.1016/j.landusepol.2016.03.010.
- Ims, R. A., and E. Fuglei, 2009: Trophic Interaction Cycles in Tundra Ecosystems and the Impact of
   Climate Change. *http://dx.doi.org/10.1641/0006-3568(2005)055[0311:TICITE]2.0.CO;2*,
   doi:10.1641/0006-3568(2005)055[0311:TICITE]2.0.CO;2.
- 34 http://www.bioone.org/doi/abs/10.1641/0006-
- 35 3568(2005)055%5B0311:TICITE%5D2.0.CO%3B2 (Accessed May 23, 2018).
- 36 IPBES, 2018: Thematic assessment report on land degradation and restoration of the
   37 Intergovernmental Science-Policy Platform on Biodiversity and Ecosystem Services. Bonn,
   38 Germany,.
- 39 IPCC, 2012: Managing the risks of extreme events and disasters to advance climate change adaptation :
   40 special report of the Intergovernmental Panel on Climate Change. Cambridge University Press,
   41 Cambridge, UK and New York, USA, 582 pp.
- 42 —, 2013: Summary for Policy Makers. *Climate Change 2013: The Physical Science Basis.*43 *Contribution of Working Group I to the Fifth Assessment Report of the Intergovernmental Panel*44 *on Climate Change*, V.B. and P.M.M. Stocker, T.F., D. Qin, G.-K. Plattner, M. Tignor, S.K. Allen,
  45 J. Boschung, A. Nauels, Y. Xia, Ed., Cambridge University Press, Cambridge, UK and New York,
  46 USA, p. 1535.
- 47 —, 2014: Summary for Policymakers. Climate Change 2014: Mitigation of Climate Change.
   48 Contribution of Working Group III to the Fifth Assessment Report of the Intergovernmental Panel
   49 on Climate Change, O. Edenhofer et al., Eds., Cambridge University Press, Cambridge, United

- 1 Kingdom and New York, NY, USA.
- IPCC WGI AR5, 2013: Climate Change 2013: The Physical Science Basis. *Clim. Chang. 2013 Phys. Sci. Basis. Contrib. Work. Gr. I to Fifth Assess. Rep. Intergov. Panel Clim. Chang.*, 1477–1496, doi:10.1017/CBO9781107415324.
- 5 IPCC WGII, 2014: *Climate Change 2014. Glossary.* 20 pp.

Itkonen, P., 2016: Land rights as the prerequisite for Sámi culture: Skolt Sámi's changing relation to
nature in Finland. *Indigenous Rights in Modern Landscapes*, L. Elenius, C. Allard, and C.
Sandström, Eds., Routledge, 94–105
https://www.taylorfrancis.com/books/e/9781317059684/chapters/10.4324%2F978131560755912 (Accessed May 16, 2018).

- IUCN, 2003: . Environmental degradation and impacts on livelihood: Sea intrusion a case study.
   International Union for Conservation of Nature, Pakistan. Sindh Programme Office.
   https://cmsdata.iucn.org/downloads/pk\_environmenta pp.
- Izhitskiy, A. S., and Coauthors, 2016: Present state of the Aral Sea: diverging physical and biological
   characteristics of the residual basins. *Nat. Publ. Gr.*, doi:10.1038/srep23906.
   https://www.nature.com/articles/srep23906.pdf (Accessed January 9, 2018).
- Jain, N., R. Dubey, D. S. Dubey, J. Singh, M. Khanna, H. Pathak, and A. Bhatia, 2013: Mitigation of
   greenhouse gas emission with system of rice intensification in the Indo-Gangetic Plains. *Paddy Water Environ.*, 1–9, doi:10.1007/s10333-013-0390-2.
- Jastrow, J. D., J. E. Amonette, and V. L. Bailey, 2007a: Mechanisms controlling soil carbon turnover
  and their potential application for enhancing carbon sequestration. *Clim. Change*, 80, 5–23,
  doi:10.1007/s10584-006-9178-3. http://link.springer.com/10.1007/s10584-006-9178-3 (Accessed
  May 21, 2018).
- 24 —, —, and —, 2007b: Mechanisms controlling soil carbon turnover and their potential
   25 application for enhancing carbon sequestration. *Clim. Change*, **80**, 5–23, doi:10.1007/s10584 26 006-9178-3.
- Jeffery, S., F. G. A. Verheijen, C. Kammann, and D. Abalos, 2016: Biochar effects on methane
  emissions from soils: A meta-analysis. *Soil Biol. Biochem.*, 101, 251–258,
  doi:10.1016/J.SOILBIO.2016.07.021.
- https://www.sciencedirect.com/science/article/pii/S0038071716301663 (Accessed December 1, 2017).
- Jerneck, A., 2018a: What about Gender in Climate Change? Twelve Feminist Lessons from
   Development. *Sustainability*, 10, 627, doi:10.3390/su10030627. http://www.mdpi.com/2071 1050/10/3/627 (Accessed April 16, 2018).
- 2018b: Taking gender seriously in climate change adaptation and sustainability science research:
   views from feminist debates and sub-Saharan small-scale agriculture. *Sustain. Sci.*, 13, 403–416,
   doi:10.1007/s11625-017-0464-y. http://link.springer.com/10.1007/s11625-017-0464-y (Accessed
   May 16, 2018).
- 39 —, and L. Olsson, 2013: More than trees! Understanding the agroforestry adoption gap in subsistence
   40 agriculture: Insights from narrative walks in Kenya. J. Rural Stud., 32, 114–125,
   41 doi:10.1016/J.JRURSTUD.2013.04.004.
- 42 https://www.sciencedirect.com/science/article/pii/S0743016713000302 (Accessed May 24, 2018).
- 44 \_\_\_\_\_, and \_\_\_\_\_, 2014: Food first! Theorising assets and actors in agroforestry: risk evaders, opportunity
  45 seekers and 'the food imperative' in sub-Saharan Africa. *Int. J. Agric. Sustain.*, **12**, 1–22,
  46 doi:10.1080/14735903.2012.751714.
- 47 http://www.tandfonline.com/doi/abs/10.1080/14735903.2012.751714 (Accessed May 24, 2018).
- 48 Jiang, B., Y. Bamutaze, and P. Pilesjö, 2014: Climate change and land degradation in Africa: A case

- 1 study in the Mount Elgon region, Uganda. *Geo-Spatial Inf. Sci.*, **17**, 39–53, 2 doi:10.1080/10095020.2014.889271.
- Jiang, T., J. Pan, X.-M. Pu, B. Wang, and J.-J. Pan, 2015: Current status of coastal wetlands in China:
   Degradation, restoration, and future management. *Estuar. Coast. Shelf Sci.*, 164, 265–275, doi:10.1016/J.ECSS.2015.07.046.
- https://www.sciencedirect.com/science/article/pii/S0272771415300536 (Accessed May 24, 2018).
- Jobbágy, E. G., and O. E. Sala, 2000: CONTROLS OF GRASS AND SHRUB ABOVEGROUND
   PRODUCTION IN THE PATAGONIAN STEPPE. *Ecol. Appl.*, **10**, 541–549, doi:10.1890/1051 0761(2000)010[0541:COGASA]2.0.CO;2. http://onlinelibrary.wiley.com/doi/10.1890/1051 0761(2000)010%5B0541:COGASA%5D2.0.CO;2/full (Accessed January 3, 2018).
- Johnson, D. L., and L. A. Lewis, 2007: *Land degradation : creation and destruction*. Rowman &
   Littlefield, 303 pp.
- Johnson, J. M.-F., R. R. Allmaras, and D. C. Reicosky, 2006: Estimating Source Carbon from Crop
  Residues, Roots and Rhizodeposits Using the National Grain-Yield Database. *Agron. J.*, 98, 622,
  doi:10.2134/agronj2005.0179. https://www.agronomy.org/publications/aj/abstracts/98/3/622
  (Accessed May 21, 2018).
- Johnstone, J. F., T. S. Rupp, M. Olson, and D. Verbyla, 2011: Modeling impacts of fire severity on
   successional trajectories and future fire behavior in Alaskan boreal forests. *Landsc. Ecol.*, 26, 487–
   500, doi:10.1007/s10980-011-9574-6.
- Jones, S. K., S. L. Collins, J. M. Blair, M. D. Smith, and A. K. Knapp, 2016: Altered rainfall patterns
   increase forb abundance and richness in native tallgrass prairie. *Sci. Rep.*, 6, 20120,
   doi:10.1038/srep20120. http://www.ncbi.nlm.nih.gov/pubmed/26830847 (Accessed January 3,
   2018).
- Jorgenson, M. T., and T. E. Osterkamp, 2005: Response of boreal ecosystems to varying modes of
   permafrost degradation. *Can. J. For. Res.*, **35**, 2100–2111, doi:10.1139/x05-153.
   http://www.nrcresearchpress.com/doi/10.1139/x05-153 (Accessed May 23, 2018).
- Joseph, S., and Coauthors, 2013: Shifting paradigms: development of high-efficiency biochar fertilizers
   based on nano-structures and soluble components. *Carbon Manag.*, 4, 323–343,
   doi:10.4155/cmt.13.23. http://dx.doi.org/10.4155/cmt.13.23.
- Kalhoro, N.A;, He, Z.; Xu, D.; Faiz, M.; Yafei, L.V.; . Sohoo, N. . & B. A. H., 2016: Vulnerability of
  the Indus River delta of the North Arabian sea, Pakistan. *Glob. Nest J. (gnest).* (, 18, 599–610.
- Kalhoro, N.A.; He, Z; D. Xu,; I.; Muhammad, A.F.; Sohoo, N., 2017: Seasonal variation of
   oceanographic processes in Indus river estuary. Seas. Var. Oceanogr. Process. Indus river
   estuary.MAUSAM, 68, 643–654.
- Karami, M., M. Afyuni, A. H. Khoshgoftarmanesh, A. Papritz, and R. Schulin, 2009: Grain Zinc, Iron,
   and Copper Concentrations of Wheat Grown in Central Iran and Their Relationships with Soil and
   Climate Variables. J. Agric. Food Chem., 57, 10876–10882, doi:10.1021/jf902074f.
   http://pubs.acs.org/doi/abs/10.1021/jf902074f (Accessed May 31, 2018).
- Karbassi, A., G. N. Bidhendi, A. Pejman, and M. E. Bidhendi, 2010: Environmental impacts of
  desalination on the ecology of Lake Urmia. J. Great Lakes Res., 36, 419–424,
  doi:10.1016/j.jglr.2010.06.004.
- Kassa, H., S. Dondeyne, J. Poesen, A. Frankl, and J. Nyssen, 2017: Transition from Forest-based to
  Cereal-based Agricultural Systems: A Review of the Drivers of Land use Change and Degradation
  in Southwest Ethiopia. L. Degrad. Dev., 28, 431–449, doi:10.1002/ldr.2575.
  http://doi.wiley.com/10.1002/ldr.2575 (Accessed May 16, 2018).
- Kates, R. W., B. L. Turner II, and W. C. Clark, 1990: The Great Transformation. *The Earth as Transformed by Human Action. Global and Regional Changes in the Biosphere over the Past 300*

- *Years*, B.L. Turner, W.C. Clark, R.W. Kates, J.F. Richards, J.T. Mathews, and W.B. Meyer, Eds.,
   Cambridge University Press, Cambridge, UK, 1–17.
- Kauffman, J. B., H. Hernandez Trejo, M. del Carmen Jesus Garcia, C. Heider, and W. M. Contreras,
  2016: Carbon stocks of mangroves and losses arising from their conversion to cattle pastures in
  the Pantanos de Centla, Mexico. *Wetl. Ecol. Manag.*, 24, 203–216, doi:10.1007/s11273-015-9453z.
- Kauppi, P. E., V. Sandström, and A. Lipponen, 2018: Forest resources of nations in relation to human
  well-being. *PLoS One*, **13**, e0196248, doi:10.1371/journal.pone.0196248.
  https://doi.org/10.1371/journal.pone.0196248.
- Keenan, T. F., D. Y. Hollinger, G. Bohrer, D. Dragoni, J. W. Munger, H. P. Schmid, and A. D.
  Richardson, 2013: Increase in forest water-use efficiency as atmospheric carbon dioxide
  concentrations rise. *Nature*, **499**, 324–327, doi:10.1038/nature12291.
  http://www.nature.com/articles/nature12291 (Accessed March 5, 2018).
- Keller, A. A., and R. A. Goldstein, 1998: Impact of carbon storage through restoration of drylands on
   the global carbon cycle. *Environ. Manage.*, 22, 757–766, doi:10.1007/s002679900145.
- Kelly, T. J., I. T. Lawson, K. H. Roucoux, T. R. Baker, T. D. Jones, and N. K. Sanderson, 2017: The
  vegetation history of an Amazonian domed peatland. *Palaeogeogr. Palaeoclimatol. Palaeoecol.*,
  468, 129–141, doi:10.1016/j.palaeo.2016.11.039.
- Kendon, E. J., N. M. Roberts, H. J. Fowler, M. J. Roberts, S. C. Chan, and C. A. Senior, 2014: Heavier
  summer downpours with climate change revealed by weather forecast resolution model. *Nat. Clim. Chang.*, 4, 570–576, doi:10.1038/nclimate2258.
  http://www.nature.com/doifinder/10.1038/nclimate2258 (Accessed November 14, 2017).
- Kessler, C. A., and L. Stroosnijder, 2006: Land degradation assessment by farmers in Bolivian mountain
   valleys. L. Degrad. Dev., 17, 235–248, doi:10.1002/ldr.699. http://doi.wiley.com/10.1002/ldr.699
   (Accessed April 28, 2018).
- Kiage, L. M., 2013: Perspectives on the assumed causes of land degradation in the rangelands of Sub Saharan Africa. *Prog. Phys. Geogr.*, 37, 664–684, doi:10.1177/0309133313492543.
- Kim, G., C.-H. Lim, S. Kim, J. Lee, Y. Son, and W.-K. Lee, 2017a: Effect of National-Scale
  Afforestation on Forest Water Supply and Soil Loss in South Korea, 1971–2010. *Sustainability*,
  9, 1017, doi:10.3390/su9061017. http://www.mdpi.com/2071-1050/9/6/1017 (Accessed May 21,
  2018).
- 32 Kim, K., and L. Zsuffa, 1994: Reforestation of South Korea: The history and analysis of a unique case 33 in forest tree improvement and forestry. For. Chron., 1. 58-64, 34 doi:https://doi.org/10.5558/tfc70058-1. http://pubs.cif-ifc.org/doi/pdf/10.5558/tfc70058-1 35 (Accessed May 21, 2018).
- Kim, M., W. Lee, W. Kurz, D. Kwak, S. Morken, C. Smyth, and D. Ryu, 2017b: Estimating carbon
   dynamics in forest carbon pools under IPCC standards in South Korea using CBM-CFS3. *iForest Biogeosciences* For., 10, 83–92, doi:10.3832/ifor2040-009.
   http://www.sisef.it/iforest/?doi=ifor2040-009 (Accessed May 21, 2018).
- Kirwan, M. L., A. B. Murray, J. P. Donnelly, and D. R. Corbett, 2011: Rapid wetland expansion during
  European settlement and its implication for marsh survival under modern sediment delivery rates. *Geology*, **39**, 507–510, doi:10.1130/G31789.1.
  http://pubs.geoscienceworld.org/geology/article/39/5/507/130567/Rapid-wetland-expansionduring-European-settlement (Accessed December 27, 2017).
- Knapp, A. K., and M. D. Smith, 2001: Variation Among Biomes in Temporal Dynamics of
  Aboveground Primary Production. *Science* (80-.)., 291, 481–484,
  doi:10.1126/science.291.5503.481.
- 48 http://www.sciencemag.org/cgi/doi/10.1126/science.291.5503.481 (Accessed January 3, 2018).

- Knapp, A. K., and Coauthors, 2015: Characterizing differences in precipitation regimes of extreme wet
   and dry years: implications for climate change experiments. *Glob. Chang. Biol.*, 21, 2624–2633,
   doi:10.1111/gcb.12888. http://doi.wiley.com/10.1111/gcb.12888 (Accessed January 9, 2018).
- Knutson, T. R., and Coauthors, 2010: Tropical cyclones and climate change. *Nat. Geosci.*, 3, 157–163,
   doi:10.1038/ngeo779. http://www.nature.com/articles/ngeo779 (Accessed May 23, 2018).
- J. J. Sirutis, M. Zhao, R. E. Tuleya, M. Bender, G. A. Vecchi, G. Villarini, and D. Chavas, 2015:
  Global projections of intense tropical cyclone activity for the late twenty-first century from
  dynamical downscaling of CMIP5/RCP4.5 scenarios. *J. Clim.*, 28, 7203–7224, doi:10.1175/JCLID-15-0129.1.
- Koch, B. J., and Coauthors, 2015: Suburban watershed nitrogen retention: Estimating the effectiveness
   of stormwater management structures. *Elem. Sci. Anthr.*, 3, 000063,
   doi:10.12952/journal.elementa.000063.
- Koplitz, S. N., and Coauthors, 2016: Public health impacts of the severe haze in Equatorial Asia in
  September-October 2015: Demonstration of a new framework for informing fire management
  strategies to reduce downwind smoke exposure. *Environ. Res. Lett.*, **11**, doi:10.1088/17489326/11/9/094023.
- van de Koppel, J., M. Rietkerk, and F. J. Weissing, 1997: Catastrophic vegetation shifts and soil
  degradation in terrestrial grazing systems. *Trends Ecol. Evol.*, **12**, 352–356, doi:10.1016/S01695347(97)01133-6.
- https://www.sciencedirect.com/science/article/pii/S0169534797011336?via%3Dihub (Accessed
  May 8, 2018).
- Korea Forest Service, 2017: *Statistical Yearbook of Forestry*. Deajeon, Korea,
   http://www.scb.se/en/finding-statistics/statistics-by-subject-area/agriculture-forestry-and fishery/general-statistics/statistical-yearbook-of-forestry/ (Accessed May 21, 2018).
- Kosmas, C., and Coauthors, 2014: Evaluation and Selection of Indicators for Land Degradation and
   Desertification Monitoring: Methodological Approach. *Environ. Manage.*, 54, 951–970,
   doi:10.1007/s00267-013-0109-6. https://doi.org/10.1007/s00267-013-0109-6.
- Kreamer, D. K., 2012: The Past, Present, and Future of Water Conflict and International Security. J. *Contemp. Water Res. Educ.*, 149, 87–95, doi:10.1111/j.1936-704X.2012.03130.x.
  http://doi.wiley.com/10.1111/j.1936-704X.2012.03130.x (Accessed January 9, 2018).
- Kulakowski, D., T. T. Veblen, and P. Bebi, 2003: Effects of fire and spruce beetle outbreak legacies on
  the disturbance regime of a subalpine forest in Colorado. *J. Biogeogr.*, 30, 1445–1456,
  doi:10.1046/j.1365-2699.2003.00912.x. http://doi.wiley.com/10.1046/j.1365-2699.2003.00912.x
  (Accessed May 8, 2018).
- Kurnianto, S., M. Warren, J. Talbot, B. Kauffman, D. Murdiyarso, and S. Frolking, 2015: Carbon
   accumulation of tropical peatlands over millennia: A modeling approach. *Glob. Chang. Biol.*, 21,
   431–444, doi:10.1111/gcb.12672.
- Kurz, W. A., C. C. Dymond, G. Stinson, G. J. Rampley, E. T. Neilson, A. L. Carroll, T. Ebata, and L.
  Safranyik, 2008: Mountain pine beetle and forest carbon feedback to climate change. *Nature*, 452, 987–990, doi:10.1038/nature06777. http://www.nature.com/articles/nature06777 (Accessed May 12, 2018).
- Kurz, W. A., and Coauthors, 2013: Carbon in Canada's boreal forest A synthesis. *Environ. Rev.*, 21, 260–292, doi:10.1139/er-2013-0041. http://www.nrcresearchpress.com/doi/10.1139/er-2013-0041 (Accessed October 20, 2017).
- 45 —, C. Smyth, and T. Lemprière, 2016: Climate change mitigation through forest sector activities:
   46 principles, potential and priorities. *Unasylva*, 67, 61–67.
- Labrière, N., B. Locatelli, Y. Laumonier, V. Freycon, and M. Bernoux, 2015: Soil erosion in the humid
   tropics: A systematic quantitative review. *Agric. Ecosyst. Environ.*, 203, 127–139,

1 doi:https://doi.org/10.1016/j.agee.2015.01.027.

- http://www.sciencedirect.com/science/article/pii/S0167880915000468 (Accessed October 19, 2017).
- Laderach, P., M. Lundy, A. Jarvis, J. Ramirez, E. P. Portilla, K. Schepp, and A. Eitzinger, 2011:
  Predicted Impact of Climate Change on Coffee Supply Chains. Springer, Berlin, Heidelberg, 703–
  723 http://link.springer.com/10.1007/978-3-642-14776-0\_42 (Accessed May 23, 2018).
- Lado, M., M. Ben-Hur, and I. Shainberg, 2004: Soil Wetting and Texture Effects on Aggregate Stability,
  Seal Formation, and Erosion. *Soil Sci. Soc. Am. J.*, 68, 1992, doi:10.2136/sssaj2004.1992.
  https://www.soils.org/publications/sssaj/abstracts/68/6/1992 (Accessed November 14, 2017).
- Lähteenoja, O., Y. R. Reátegui, M. Räsänen, D. D. C. Torres, M. Oinonen, and S. Page, 2012: The large
   Amazonian peatland carbon sink in the subsiding Pastaza-Marañón foreland basin, Peru. *Glob. Chang. Biol.*, 18, 164–178, doi:10.1111/j.1365-2486.2011.02504.x.
- ----, B. Flores, and B. Nelson, 2013: Tropical peat accumulation in Central Amazonia. Wetlands, 33, 495–503, doi:10.1007/s13157-013-0406-0.
- 15 Lal, R., 2001: Soil degradation by erosion. *L. Degrad. Dev.*, **12**, 519–539, doi:10.1002/ldr.472.
- 16 Lal, R., 2003: Soil erosion and the global carbon budget. *Environ. Int.*, 29, 437–450, doi:10.1016/S0160-4120(02)00192-7.
- 18 http://linkinghub.elsevier.com/retrieve/pii/S0160412002001927 (Accessed May 7, 2018).
- Lal, R., 2004: Soil carbon sequestration to mitigate climate change. *Geoderma*, 123, 1–22, doi:10.1016/j.geoderma.2004.01.032.
  http://www.sciencedirect.com/science/article/pii/S0016706104000266 (Accessed October 19, 2017).
- Lamb, D., 2014: Large-scale Forest Restoration. Routledge, London, UK,
   https://www.taylorfrancis.com/books/9780203071649 (Accessed May 21, 2018).
- Lambin, E. F., and P. Meyfroidt, 2011: Global land use change, economic globalization, and the
  looming land scarcity. *Proc. Natl. Acad. Sci. U. S. A.*, **108**, 3465–3472,
  doi:10.1073/pnas.1100480108. http://www.ncbi.nlm.nih.gov/pubmed/21321211 (Accessed May
  25, 2018).
- Lambin, E. F., and Coauthors, 2001a: The causes of land-use and land-cover change: moving beyond
  the myths. *Glob. Environ. Chang.*, **11**, 261–269, doi:10.1016/S0959-3780(01)00007-3.
  https://www.sciencedirect.com/science/article/pii/S0959378001000073 (Accessed April 16,
  2018).
- , and Coauthors, 2001b: The causes of land-use and land-cover change: moving beyond the myths.
   *Glob. Environ. Chang.*, **11**, 261–269, doi:10.1016/S0959-3780(01)00007-3.
   http://www.sciencedirect.com/science/article/pii/S0959378001000073 (Accessed January 12, 2018).
- Lau, J. A., and J. T. Lennon, 2012: Rapid responses of soil microorganisms improve plant fitness in novel environments. *Proc. Natl. Acad. Sci.*, **109**, 14058–14062, doi:10.1073/pnas.1202319109. http://www.pnas.org/cgi/doi/10.1073/pnas.1202319109 (Accessed May 2, 2018).
- Lauenroth, W. K., and O. E. Sala, 1992: Long-Term Forage Production of North American Shortgrass
  Steppe. *Ecol. Appl.*, 2, 397–403, doi:10.2307/1941874. http://doi.wiley.com/10.2307/1941874
  (Accessed January 3, 2018).
- 43 Lavoie, L., and L. Sirois, 1998: Vegetation Changes Caused by Recent Fires in the Northern Boreal
  44 Forest of Eastern Canada. J. Veg. Sci., 9, 483–492.
- Lee, D. K., P. S. Park, and Y. D. Park, 2015: Forest Restoration and Rehabilitation in the Republic of
   Korea. *Restoration of Boreal and Temperate Forests*, J.A. Stanturf, Ed., CRC Press, Boca Raton,
   Florida, 230–245
- 48 https://www.taylorfrancis.com/books/e/9781482211979/chapters/10.1201%2Fb18809-10

1

- Lee, H.-L., 2009: The impact of climate change on global food supply and demand, food prices, and
  land use. *Paddy Water Environ.*, **7**, 321–331, doi:10.1007/s10333-009-0181-y.
  http://link.springer.com/10.1007/s10333-009-0181-y (Accessed January 9, 2018).
- Lee, J., and Coauthors, 2014: Estimating the carbon dynamics of South Korean forests from 1954 to
  2012. *Biogeosciences*, 11, 4637–4650, doi:10.5194/bg-11-4637-2014.
  http://www.biogeosciences.net/11/4637/2014/ (Accessed May 21, 2018).
- 8 Lee, J., C.-H. Lim, G. S. Kim, A. Markandya, S. Chowdhury, S. J. Kim, W.-K. Lee, and Y. Son, 2018a: 9 Economic viability of the national-scale forestation program: The case of success in the Republic 10 40-46, doi:10.1016/J.ECOSER.2017.11.001. of Korea. Ecosyst. Serv., 29. https://www.sciencedirect.com/science/article/pii/S2212041617304953 (Accessed May 21, 11 12 2018).
- Lee, S., H.-A. Choi, H. Yoo, C. Song, S. Cha, S.-W. Bae, Y. Son, and W.-K. Lee, 2018b: Restoration
  Plan for Degraded Forest in The Democratic People's Republic of Korea Considering Suitable
  Tree Species and Spatial Distribution. *Sustainability*, **10**, 856, doi:10.3390/su10030856.
  http://www.mdpi.com/2071-1050/10/3/856 (Accessed May 21, 2018).
- Lemprière, T. C., and Coauthors, 2013: Canadian boreal forests and climate change mitigation. *Environ. Rev.*, 21, 293–321, doi:10.1139/er-2013-0039. http://www.nrcresearchpress.com/doi/10.1139/er-2013-0039 (Accessed May 26, 2018).
- Di Leo, N., F. J. Escobedo, and M. Dubbeling, 2016: The role of urban green infrastructure in mitigating
  land surface temperature in Bobo-Dioulasso, Burkina Faso. *Environ. Dev. Sustain.*, 18, 373–392,
  doi:10.1007/s10668-015-9653-y. http://link.springer.com/10.1007/s10668-015-9653-y (Accessed
  May 17, 2018).
- Lewis, S. L., and M. A. Maslin, 2015: Defining the Anthropocene. *Nature*, **519**, 171–180,
  doi:10.1038/nature14258. http://www.nature.com/articles/nature14258 (Accessed January 11,
  2018).
- Li, X. L., J. Gao, G. Brierley, Y. M. Qiao, J. Zhang, and Y. W. Yang, 2013: Rangeland Degradation On
  The Qinghai-Tibet Plateau: Implications For Rehabilitation. *L. Degrad. Dev.*, 24, 72–80,
  doi:10.1002/ldr.1108.
- Li, Z., and H. Fang, 2016: Impacts of climate change on water erosion: A review. *Earth-Science Rev.*,
   163, 94–117, doi:10.1016/J.EARSCIREV.2016.10.004.
   https://www.sciencedirect.com/science/article/pii/S0012825216303555 (Accessed March 9,
   2018).
- Lin, B. B., 2011: Resilience in Agriculture through Crop Diversification: Adaptive Management for
   Environmental Change. *Bioscience*, 61, 183–193, doi:10.1525/bio.2011.61.3.4.
   https://academic.oup.com/bioscience/article-lookup/doi/10.1525/bio.2011.61.3.4 (Accessed May
   14, 2018).
- Lin, M., and P. Huybers, 2012: Reckoning wheat yield trends. *Environ. Res. Lett.*, 7, 024016,
   doi:10.1088/1748-9326/7/2/024016. http://stacks.iop.org/1748-9326/7/i=2/a=024016?key=crossref.7861e7550adf3d2b7bf0eb905e7c49df (Accessed May 23, 2018).
- Lindblom, J., C. Lundström, M. Ljung, and A. Jonsson, 2017: Promoting sustainable intensification in precision agriculture: review of decision support systems development and strategies. *Precis. Agric.*, **18**, 309–331, doi:10.1007/s11119-016-9491-4. http://link.springer.com/10.1007/s11119-016-9491-4 (Accessed May 21, 2018).
- Lindner, M., and Coauthors, 2010: Climate change impacts, adaptive capacity, and vulnerability of
  European forest ecosystems. *For. Ecol. Manage.*, 259, 698–709,
  doi:10.1016/J.FORECO.2009.09.023.
- 49 https://www.sciencedirect.com/science/article/pii/S0378112709006604 (Accessed March 5,

- 1 2018).
- Liniger, H., W. Critchley, M. Gurtner, G. Schwilch, and R. Mekdaschi Studer, 2007: Where the land is
   greener: Case studies and analysis of soil and water conservation initiatives worldwide. 2007,
   Wageningen, The Netherlands, https://boris.unibe.ch/25571/ (Accessed May 16, 2018).
- Liu, S. C., C. Fu, C.-J. Shiu, J.-P. Chen, and F. Wu, 2009: Temperature dependence of global
  precipitation extremes. *Geophys. Res. Lett.*, 36, L17702, doi:10.1029/2009GL040218.
  http://doi.wiley.com/10.1029/2009GL040218 (Accessed March 14, 2018).
- Liu, T., R. Bruins, and M. Heberling, 2018: Factors Influencing Farmers' Adoption of Best
  Management Practices: A Review and Synthesis. *Sustainability*, 10, 432,
  doi:10.3390/su10020432. http://www.mdpi.com/2071-1050/10/2/432 (Accessed April 16, 2018).
- Lladó, S., R. López-Mondéjar, and P. Baldrian, 2017: Forest Soil Bacteria: Diversity, Involvement in
  Ecosystem Processes, and Response to Global Change. *Microbiol. Mol. Biol. Rev.*, 81, e00063doi:10.1128/MMBR.00063-16. http://www.ncbi.nlm.nih.gov/pubmed/28404790 (Accessed
  May 2, 2018).
- López-Carr, D., 2012: Agro-ecological drivers of rural out-migration to the Maya Biosphere Reserve,
   Guatemala. *Environ. Res. Lett.*, 7, 045603, doi:10.1088/1748-9326/7/4/045603.
   http://stacks.iop.org/1748 9326/7/i=4/a=0456032key=crossref 7030d175e5edb8d437c3072f0d22408e (Accessed May 15)
- 18 9326/7/i=4/a=045603?key=crossref.7030d175e5edb8d437c3072f9d22408e (Accessed May 15, 2018).
- Lukas, M. C., 2014: Eroding battlefields: Land degradation in Java reconsidered. *Geoforum*, 56, 87–
   100, doi:10.1016/J.GEOFORUM.2014.06.010.
   https://www.sciencedirect.com/science/article/pii/S0016718514001444#b0100 (Accessed May
   12, 2018).
- Luke, D., K. McLaren, and B. Wilson, 2016: Modeling Hurricane Exposure in a Caribbean Lower
  Montane Tropical Wet Forest: The Effects of Frequent, Intermediate Disturbances and
  Topography on Forest Structural Dynamics and Composition. *Ecosystems*, 19, 1178–1195,
  doi:10.1007/s10021-016-9993-y. http://link.springer.com/10.1007/s10021-016-9993-y (Accessed
  May 24, 2018).
- Lüscher, A., I. Mueller-Harvey, J. F. Soussana, R. M. Rees, and J. L. Peyraud, 2014a: Potential of
  legume-based grassland-livestock systems in Europe: a review. *Grass Forage Sci.*, 69, 206–228,
  doi:10.1111/gfs.12124. http://doi.wiley.com/10.1111/gfs.12124 (Accessed May 21, 2018).
- 32 , \_\_\_\_, \_\_\_\_, and \_\_\_\_\_, 2014b: Potential of legume-based grassland-livestock systems in
   33 Europe: a review. *Grass Forage Sci.*, **69**, 206–228, doi:10.1111/gfs.12124.
- Lychuk, T. E., R. L. Hill, R. C. Izaurralde, B. Momen, and A. M. Thomson, 2017: Evaluation of climate
   change impacts and effectiveness of adaptation options on crop yield in the Southeastern United
   States. *F. Crop. Res.*, 214, 228–238, doi:10.1016/j.fcr.2017.09.020.
- MA (Millennium Ecosystem Assessment), 2005: *Millennium ecosystem assessment synthesis report*.
   155 pp.
- Madhu, S., T. V. L. Kumar, H. Barbosa, K. K. Rao, and V. V. Bhaskar, 2015: Trend analysis of
  evapotranspiration and its response to droughts over India. *Theor. Appl. Climatol.*, 121, 41–51,
  doi:10.1007/s00704-014-1210-3.
- Maestre, F. T., and Coauthors, 2009: Shrub encroachment can reverse desertification in semi-arid
  Mediterranean grasslands. *Ecol. Lett.*, **12**, 930–941, doi:10.1111/j.1461-0248.2009.01352.x.
  http://doi.wiley.com/10.1111/j.1461-0248.2009.01352.x (Accessed May 8, 2018).
- Magnan, A. K., and Coauthors, 2016: Addressing the risk of maladaptation to climate change. *Wiley Interdiscip. Rev. Clim. Chang.*, 7, 646–665, doi:10.1002/wcc.409.
- Mander, S., K. Anderson, A. Larkin, C. Gough, and N. Vaughan, 2017: The Role of Bio-energy with
   Carbon Capture and Storage in Meeting the Climate Mitigation Challenge: A Whole System

- Perspective. *Energy Procedia*, **114**, 6036–6043, doi:10.1016/J.EGYPRO.2017.03.1739.
   https://www.sciencedirect.com/science/article/pii/S1876610217319410 (Accessed March 16, 2018).
- Marino, E., and H. Lazrus, 2015: Migration or Forced Displacement?: The Complex Choices of Climate
   Change and Disaster Migrants in Shishmaref, Alaska and Nanumea, Tuvalu. *Hum. Organ.*, 74, 341–350, doi:10.17730/0018-7259-74.4.341.
- Marjani, A., and M. Jamali, 2014: Role of exchange flow in salt water balance of Urmia Lake. *Dyn. Atmos. Ocean.*, 65, 1–16, doi:10.1016/j.dynatmoce.2013.10.001.
- Mataix-Solera, J., A. Cerdà, V. Arcenegui, A. Jordán, and L. M. Zavala, 2011: Fire effects on soil
  aggregation: A review. *Earth-Science Rev.*, **109**, 44–60, doi:10.1016/j.earscirev.2011.08.002.
  http://dx.doi.org/10.1016/j.earscirev.2011.08.002.
- Matthews, S., A. L. Sullivan, P. Watson, and R. J. Williams, 2012: Climate change, fuel and fire
  behaviour in a eucalypt forest. *Glob. Chang. Biol.*, 18, 3212–3223, doi:10.1111/j.13652486.2012.02768.x.
- Mbow, C., R. Fensholt, K. Rasmussen, and D. Diop, 2013: Can vegetation productivity be derived from
  greenness in a semi-arid environment? Evidence from ground-based measurements. J. Arid *Environ.*, 97, 56–65, doi:10.1016/J.JARIDENV.2013.05.011.
  https://www.sciencedirect.com/science/article/pii/S0140196313001079 (Accessed May 31, 2018).
- 20 —, P. Smith, D. Skole, L. Duguma, and M. Bustamante, 2014: Achieving mitigation and adaptation 21 to climate change through sustainable agroforestry practices in Africa. Curr. Opin. Environ. 22 8-14. doi:10.1016/j.cosust.2013.09.002. https://ac.els-Sustain.. 6. 23 cdn.com/\$1877343513001255/1-s2.0-\$1877343513001255-main.pdf? tid=b0e864fc-80a1-24 4ab5-961c-221febf979d7&acdnat=1526905319\_b044d19c7f429b8b02d3220135c860ab 25 (Accessed May 21, 2018).
- McDonald, T., G. Gann, J. Jonson, and K. Dixon, 2016: International standards for the practice of
   *ecological restoration including principles and key concepts*. Washington DC, USA, 48 pp.
   http://www.seraustralasia.com/wheel/image/SER\_International\_Standards.pdf.
- McDowell, N. G., D. J. Beerling, D. D. Breshears, R. A. Fisher, K. F. Raffa, and M. Stitt, 2011: The
  interdependence of mechanisms underlying climate-driven vegetation mortality. *Trends Ecol. Evol.*, 26, 523–532, doi:10.1016/J.TREE.2011.06.003.
  https://www.sciencedirect.com/science/article/pii/S0169534711001698 (Accessed March 5, 2018).
- McGuire, K. L., and K. K. Treseder, 2010: Microbial communities and their relevance for ecosystem
   models: Decomposition as a case study. *Soil Biol. Biochem.*, 42, 529–535,
   doi:10.1016/J.SOILBIO.2009.11.016.
- 37 https://www.sciencedirect.com/science/article/pii/S0038071709004313 (Accessed May 2, 2018).
- McInnes, K. L., T. A. Erwin, and J. M. Bathols, 2011: Global Climate Model projected changes in 10
  m wind speed and direction due to anthropogenic climate change. *Atmos. Sci. Lett.*, 12, 325–333,
  doi:10.1002/asl.341. http://doi.wiley.com/10.1002/asl.341 (Accessed March 6, 2018).
- McKersie, B., 2015: Planning for food security in a changing climate. J. Exp. Bot., 66, 3435–3450,
  doi:10.1093/jxb/eru547. https://academic.oup.com/jxb/article-lookup/doi/10.1093/jxb/eru547
  (Accessed May 21, 2018).
- McLauchlan, K., 2006: The Nature and Longevity of Agricultural Impacts on Soil Carbon and
  Nutrients: A Review. *Ecosystems*, 9, 1364–1382, doi:10.1007/s10021-005-0135-1.
  http://link.springer.com/10.1007/s10021-005-0135-1 (Accessed May 21, 2018).

## McLeman, R., 2017: *Migration and land degradation: Recent experience and future trends. Working paper for the Global Land Outlook, 1st edition.* UNCCD, Bonn, 45 pp.

- McNicol, G., and W. L. Silver, 2014: Separate effects of flooding and anaerobiosis on soil greenhouse
   gas emissions and redox sensitive biogeochemistry. J. Geophys. Res. Biogeosciences, 119, 557–
   566, doi:10.1002/2013JG002433.
- https://agupubs.onlinelibrary.wiley.com/doi/pdf/10.1002/2013JG002433 (Accessed May 8, 2018).
- Meeder, J. F., and R. W. Parkinson, 2018: SE Saline Everglades Transgressive Sedimentation in
  Response to Historic Acceleration in Sea-Level Rise: A Viable Marker for the Base of the
  Anthropocene? J. Coast. Res., 342, 490–497, doi:10.2112/JCOASTRES-D-17-00031.1.
  http://www.bioone.org/doi/10.2112/JCOASTRES-D-17-00031.1 (Accessed May 31, 2018).
- Michaletz, S. T., D. Cheng, A. J. Kerkhoff, and B. J. Enquist, 2014: Convergence of terrestrial plant
   production across global climate gradients. *Nature*, **512**, 39–43, doi:10.1038/nature13470.
   http://www.nature.com/articles/nature13470 (Accessed January 3, 2018).
- Micklin, P., 2010: The past, present, and future Aral Sea. *Lakes Reserv. Res. Manag.*, 15, 193–213,
   doi:10.1111/j.1440-1770.2010.00437.x. http://doi.wiley.com/10.1111/j.1440-1770.2010.00437.x
   (Accessed December 27, 2017).
- Middleton, N. J., and D. S. Thomas, 1997: World Atlas of Desertification.
   http://www.ncbi.nlm.nih.gov/pubmed/12345678 (Accessed May 25, 2018).
- Miettinen, J., C. Shi, and S. C. Liew, 2016: Land cover distribution in the peatlands of Peninsular
   Malaysia, Sumatra and Borneo in 2015 with changes since 1990. *Glob. Ecol. Conserv.*, 6, 67–78,
   doi:10.1016/j.gecco.2016.02.004.
- Millennium Assessment, 2005: *Ecosystems and Human Well-being, Synthesis*. Island Press,
   Washington DC, USA, 155 pp.
- Mirzabaev, A., E. Nkonya, J. Goedecke, T. Johnson, and W. Anderson, 2016: Global Drivers of Land
   Degradation and Improvement. *Economics of Land Degradation and Improvement A Global Assessment for Sustainable Development*, Springer International Publishing, Cham, 167–195
   http://link.springer.com/10.1007/978-3-319-19168-3\_7 (Accessed January 12, 2018).
- Mittler, R., 2006: Abiotic stress, the field environment and stress combination. *Trends Plant Sci.*, 11, doi:10.1016/J.TPLANTS.2005.11.002.
   https://www.sciencedirect.com/science/article/pii/S1360138505002918 (Accessed May 23, 2018).
- Moate, P. J., and Coauthors, 2016: Reducing the carbon footprint of Australian milk production by
   mitigation of enteric methane emissions. *Anim. Prod. Sci.*, 56, 1017–1034, doi:10.1071/AN15222.
- Mondal, A., D. Khare, and S. Kundu, 2016a: Change in rainfall erosivity in the past and future due to
   climate change in the central part of India. *Int. Soil Water Conserv. Res.*, 4, 186–194,
   doi:10.1016/J.ISWCR.2016.08.004.
- http://www.sciencedirect.com/science/article/pii/S2095633916300053 (Accessed December 5, 2017).
- 38 —, —, and —, 2016b: Impact assessment of climate change on future soil erosion and SOC
   39 loss. *Nat. Hazards*, 82, 1515–1539, doi:10.1007/s11069-016-2255-7.
- Mondal, P., and M. Basu, 2009: Adoption of precision agriculture technologies in India and in some
  developing countries: Scope, present status and strategies. *Prog. Nat. Sci.*, 19, 659–666,
  doi:10.1016/J.PNSC.2008.07.020.
- https://www.sciencedirect.com/science/article/pii/S1002007109000173 (Accessed May 21, 2018).
- Montgomery, D. R., 2007a: Soil erosion and agricultural sustainability. 104, 13268–13272.
   http://www.pnas.org/content/pnas/104/33/13268.full.pdf (Accessed April 2, 2018).
- 47 Montgomery, D. R., 2007b: Dirt: the Erosion of Civilizations. University of California Press, 285 pp.
- 48 Morgan, R. P. C., and M. A. Nearing, 2011: Handbook of erosion modelling. Wiley, Chichester, West

1 Sussex, UK,.

- Morgan, R. P. C. (Royston P. C., 1995: *Soil erosion and conservation*. 2nd ed. Addison Wesley
   Longman, Harlow, Essex, UK, 198 pp.
- Mori, N., T. Yasuda, H. Mase, T. Tom, and Y. Oku, 2010: Projection of Extreme Wave Climate Change
  under Global Warming. *Hydrol. Res. Lett.*, 4, 15–19, doi:10.3178/hrl.4.15.
  https://www.jstage.jst.go.jp/article/hrl/4/0/4\_0\_15/\_article (Accessed March 5, 2018).
- Morrissey, J. W., 2013: Understanding the relationship between environmental change and migration:
  The development of an effects framework based on the case of northern Ethiopia. *Glob. Environ. Chang.*, 23, 1501–1510, doi:10.1016/J.GLOENVCHA.2013.07.021.
  https://www.sciencedirect.com/science/article/pii/S0959378013001271 (Accessed May 15, 2018).
- Morse, J. L., and E. S. Bernhardt, 2013: Using15N tracers to estimate N2O and N2emissions from
   nitrification and denitrification in coastal plain wetlands under contrasting land-uses. *Soil Biol. Biochem.*, doi:10.1016/j.soilbio.2012.07.025.
- Morton, J. F., 2007: The impact of climate change on smallholder and subsistence agriculture. *Proc. Natl. Acad. Sci. U. S. A.*, **104**, 19680–19685, doi:10.1073/pnas.0701855104.
  http://www.ncbi.nlm.nih.gov/pubmed/18077400 (Accessed January 9, 2018).
- Motavalli, P., K. Nelson, R. Udawatta, S. Jose, and S. Bardhan, 2013: Global achievements in
  sustainable land management. *Int. Soil Water Conserv. Res.*, 1, 1–10, doi:10.1016/S20956339(15)30044-7.
- Muir, D., J. A. G. Cooper, and G. Pétursdóttir, 2014: Challenges and opportunities in climate change
   adaptation for communities in Europe's northern periphery. *Ocean Coast. Manag.*, 94, 1–8,
   doi:10.1016/j.ocecoaman.2014.03.017.
- Mullan, D., 2013: Soil erosion under the impacts of future climate change: Assessing the statistical
   significance of future changes and the potential on-site and off-site problems. *CATENA*, 109, 234–
   246,
   246,
   246,
   246,
   246,
   246,
   246,
   246,
   246,
   246,
   246,
   246,
   246,
   246,
   246,
   246,
   246,
   246,
   246,
   246,
   246,
   246,
   246,
   246,
   246,
   246,
   246,
   246,
   246,
   246,
   246,
   246,
   246,
   246,
   246,
   246,
   246,
   246,
   246,
   246,
   246,
   246,
   246,
   246,
   246,
   246,
   246,
   246,
   246,
   246,
   246,
   246,
   246,
   246,
   246,
   246,
   246,
   246,
   246,
   246,
   246,
   246,
   246,
   246,
   246,
   246,
   246,
   246,
   246,
   246,
   246,
   246,
   246,
   246,
   246,
   246,
   246,
   246,
   246,
   246,
   246,
   246,
   246,
   246,
   246,
   246,
   246,
   246,
   246,
   246,
   246,
   246,
   246,
   246,
   246,
   246,
   246,
   246,
   246,
   246,
   246,</
- https://www.sciencedirect.com/science/article/pii/S0341816213000696 (Accessed March 15, 2018).
- D. Favis-Mortlock, and R. Fealy, 2012: Addressing key limitations associated with modelling
   soil erosion under the impacts of future climate change. *Agric. For. Meteorol.*, 156, 18–30,
   doi:10.1016/j.agrformet.2011.12.004.
- http://www.sciencedirect.com/science/article/pii/S0168192311003418 (Accessed November 15, 2017).
- Munang, R., I. Thiaw, K. Alverson, and Z. Han, 2013: The role of ecosystem services in climate change
   adaptation and disaster risk reduction. *Curr. Opin. Environ. Sustain.*, 5, 47–52,
   doi:10.1016/J.COSUST.2013.02.002.
- https://www.sciencedirect.com/science/article/pii/S1877343513000080 (Accessed May 17, 2018).
- Murphy, J. M., D. M. H. Sexton, D. N. Barnett, G. S. Jones, M. J. Webb, M. Collins, and D. A.
  Stainforth, 2004: Quantification of modelling uncertainties in a large ensemble of climate change
  simulations. *Nature*, 430, 768–772, doi:10.1038/nature02771.
  http://www.nature.com/doifinder/10.1038/nature02771 (Accessed May 21, 2018).
- Mycoo, M., and A. Chadwick, 2012: Adaptation to climate change: the coastal zone of Barbados. *Proc. Inst. Civ. Eng. Marit. Eng.*, 165, 159–168, doi:10.1680/maen.2011.19.
- Nabuurs, G. J., O. Masera, K. Andrasko, P. Benitez-Ponce, R. Boer, M. Dutschke, and X. Zhang, 2007:
  Chapter 9: Forestry AR4 WGIII. *Climate Change 2007: Working Group III: Mitigation of Climate Change*, B. Metz, O.R. Davidson, P.R. Bosch, R. Dave, and L.A. Meyer, Eds., Cambridge
  University Press, Cambridge, UK, 542–584
  http://www.ipcc.ch/publications\_and\_data/ar4/wg3/en/ch9.html (Accessed May 26, 2018).

Nam, V. N., S. D. Sasmito, D. Murdiyarso, J. Purbopuspito, and R. A. MacKenzie, 2016: Carbon stocks 1 2 in artificially and naturally regenerated mangrove ecosystems in the Mekong Delta. Wetl. Ecol. 3 Manag., 24, 231–244, doi:10.1007/s11273-015-9479-2. 4 Nath, T. K., M. Jashimuddin, M. Kamrul Hasan, M. Shahjahan, and J. Pretty, 2016: The sustainable 5 intensification of agroforestry in shifting cultivation areas of Bangladesh. Agrofor. Syst., 90, 405– doi:10.1007/s10457-015-9863-1. http://link.springer.com/10.1007/s10457-015-9863-1 6 416. 7 (Accessed May 21, 2018). 8 Nearing, M. A., F. F. Pruski, and M. R. O'Neal, 2004a: Expected climate chnage impacts on soil erosion 9 rates: А review. J. Soil Water Conserv., 59, 43-50. 10 http://www.jswconline.org/content/59/1/43.short (Accessed December 5, 2017). 11 -, and -----, 2004b: Expected climate chnage impacts on soil erosion rates: A review. J. Soil Water Conserv., 59, 43-50. 12 Nearing, M. A., F. F. Pruski, and M. R. O' Neal, 2004c: Expected climate change impacts on soil 13 14 erosion rates: A review. 59, 43–50. https://www.scopus.com/record/display.uri?eid=2-s2.0-15 0742319939&origin=resultslist&sort=cp-16 f&src=s&st1=%22climate+change%22+and+soil+erosion+and+%28water+or+hydric%29&nlo =&nlr=&nls=&sid=f321ece3d740bda383b499527e324fdb&sot=b&sdt=b&sl=70&s=TITLE-17 18 ABS-KEY%28 (Accessed February 14, 2018). 19 Nearing, M. A., and Coauthors, 2005: Modeling response of soil erosion and runoff to changes in 20 precipitation and cover. CATENA, 61, 131–154, doi:10.1016/j.catena.2005.03.007. 21 http://www.sciencedirect.com/science/article/pii/S0341816205000512 (Accessed November 14, 22 2017). 23 Neupane, R. P., and S. Kumar, 2015: Estimating the effects of potential climate and land use changes 24 on hydrologic processes of a large agriculture dominated watershed. J. Hydrol., 529, 418-429, 25 doi:10.1016/J.JHYDROL.2015.07.050. 26 https://www.sciencedirect.com/science/article/pii/S0022169415005569 (Accessed March 14, 27 2018). 28 Newton, P., J. A Oldekop, G. Brodnig, B. K. Karna, and A. Agrawal, 2016: Carbon, biodiversity, and 29 livelihoods in forest commons: synergies, trade-offs, and implications for REDD+. Environ. Res. 30 doi:10.1088/1748-9326/11/4/044017. Lett., 11, 044017, http://stacks.iop.org/1748-31 9326/11/i=4/a=044017?key=crossref.e432d29d21198b79ca24de2b3805cbde (Accessed May 27, 32 2018). 33 Nicholls, R. J., N. Marinova, J. A. Lowe, S. Brown, P. Vellinga, D. de Gusmão, J. Hinkel, and R. S. J. 34 Tol, 2011: Sea-level rise and its possible impacts given a "beyond 4°C world" in the twenty-first 35 century. Philos. Trans. A. Math. Phys. Eng. Sci., 369, 161-181, doi:10.1098/rsta.2010.0291. 36 http://www.ncbi.nlm.nih.gov/pubmed/21115518 (Accessed May 31, 2018). 37 Niedertscheider, M., T. Kastner, T. Fetzel, H. Haberl, C. Kroisleitner, C. Plutzar, and K.-H. Erb, 2016: 38 Mapping and analysing cropland use intensity from a NPP perspective. Environ. Res. Lett., 11, 39 doi:10.1088/1748-9326/11/1/014008. 014008, http://stacks.iop.org/1748-40 9326/11/i=1/a=014008?key=crossref.d5afd2fdaa12ac43b37c6c621dd3291a (Accessed May 24, 41 2018). 42 Norton, J. B., L. J. Jungst, U. Norton, H. R. Olsen, K. W. Tate, and W. R. Horwath, 2011: Soil Carbon 43 and Nitrogen Storage in Upper Montane Riparian Meadows. Ecosystems, 14, 1217-1231, 44 doi:10.1007/s10021-011-9477-z. http://link.springer.com/10.1007/s10021-011-9477-z (Accessed 45 February 14, 2018). 46 Nunes, J. P., and M. A. Nearing, 2011: Modelling Impacts of Climate Change: Case studies using the 47 new generation of erosion models. Handbook of Erosion Modelling, R.P.C. Morgan and M.A. 48 Nearing, Eds., Wiley, Chichester, West Sussex, UK, p. 400. 49 Nurse, L. A., R. F. McLean, J. Agard, L. Briguglio, V. Duvat-Magnan, N. Pelesikoti, E. L. Tompkins,

1 2 3	and A. P. Webb, 2014: Small islands. <i>Climate Change 2014: Impacts, Adaptation, and Vulnerability</i> , V.R. Barros et al., Eds., Cambridge University Press, Cambridge; New York, 1613–1654.
4	Nyland, R. D., 1992: Exploitation and Greed in Eastern Hardwood Forests. J. For., <b>90</b> , 33–37,
5	doi:10.1093/jof/90.1.33.
6	(Accessed May 31, 2018).
7 8 9 10 11	O'Brien, K., and Coauthors, 2004: Mapping vulnerability to multiple stressors: climate change and globalization in India. <i>Glob. Environ. Chang.</i> , <b>14</b> , 303–313, doi:10.1016/J.GLOENVCHA.2004.01.001. https://www.sciencedirect.com/science/article/pii/S095937800400010X (Accessed May 14, 2018).
12 13 14 15	O'Connell, D., B. Walker, N. Abel, and N. Grigg, 2015: <i>The resilience, adaptation and transformation assessment framework: from theory to application.</i> http://www.stapgef.org/sites/default/files/documents/CSIRO-STAP-Resilience-Adaptation-Transformation-Assessment-Framework-Report.pdf.
16	O'Connell, D., and Coauthors, 2016: Designing projects in a rapidly changing world: guidelines for
17	embedding resilience, adaptation and transformation into sustainable development projects. <i>Glob.</i>
18	<i>Environ. Facil. Washingt.</i> ,. http://www.stapgef.org/rapta-guidelines.
19	<ul> <li>O'Connor, D., T. Peng, J. Zhang, D. C. W. Tsang, D. S. Alessi, Z. Shen, N. S. Bolan, and D. Hou, 2018:</li></ul>
20	Biochar application for the remediation of heavy metal polluted land: A review of in situ field
21	trials. <i>Sci. Total Environ.</i> , 619–620, 815–826, doi:10.1016/j.scitotenv.2017.11.132.
22	http://linkinghub.elsevier.com/retrieve/pii/S004896971733190X (Accessed December 2, 2017).
23 24 25 26 27	<ul> <li>O'Neal, M. R., M. A. Nearing, R. C. Vining, J. Southworth, and R. A. Pfeifer, 2005: Climate change impacts on soil erosion in Midwest United States with changes in crop management. <i>CATENA</i>, 61, 165–184, doi:10.1016/J.CATENA.2005.03.003. https://www.sciencedirect.com/science/article/pii/S0341816205000421 (Accessed May 23, 2018).</li> </ul>
28 29 30 31 32	<ul> <li>Oertel, C., J. Matschullat, K. Zurba, F. Zimmermann, and S. Erasmi, 2016: Greenhouse gas emissions from soils—A review. <i>Chemie der Erde - Geochemistry</i>, <b>76</b>, 327–352, doi:10.1016/J.CHEMER.2016.04.002.</li> <li>https://www.sciencedirect.com/science/article/pii/S0009281916300551#bib0460 (Accessed May 12, 2018).</li> </ul>
33	Ogle, S. M., B. A. McCarl, J. Baker, S. J. Del Grosso, P. R. Adler, K. Paustian, and W. J. Parton, 2016:
34	Managing the nitrogen cycle to reduce greenhouse gas emissions from crop production and biofuel
35	expansion. <i>Mitig. Adapt. Strateg. Glob. Chang.</i> , <b>21</b> , 1197–1212, doi:10.1007/s11027-015-9645-
36	0.
37	Okpara, U. T., L. C. Stringer, and A. J. Dougill, 2016a: Lake drying and livelihood dynamics in Lake
38	Chad: Unravelling the mechanisms, contexts and responses. <i>Ambio</i> , <b>45</b> , 781–795,
39	doi:10.1007/s13280-016-0805-6. http://link.springer.com/10.1007/s13280-016-0805-6 (Accessed
40	January 9, 2018).
41	Okpara, U. T., L. C. Stringer, and A. J. Dougill, 2016b: Perspectives on contextual vulnerability in
42	discourses of climate conflict. <i>Earth Syst. Dyn.</i> , <b>7</b> , 89–102, doi:10.5194/esd-7-89-2016.
43	https://www.earth-syst-dynam.net/7/89/2016/ (Accessed January 9, 2018).
44	Oktarita, S., K. Hergoualc 'h, S. Anwar, and L. V Verchot, 2017: Environmental Research Letters
45	Substantial N 2 O emissions from peat decomposition and N fertilization in an oil palm plantation
46	exacerbated by hotspots Substantial N 2 O emissions from peat decomposition and N fertilization
47	in an oil palm plantation exac. <i>Environ. Res. Lett</i> , <b>12</b> .
48 49	Oldeman, L. R., and G. W. J. van Lynden, 1998: Revisiting the Glasod Methodology. <i>Methods for Assessment of Soil Degradation</i> , R. Lal, W.H. Blum, C. Valentine, and B.A. Stewart, Eds., CRC

1 Press, Boca Raton, London, New York, Washington D.C., 423-440. 2 de Oliveira, G., N. A. Brunsell, C. E. Sutherlin, T. E. Crews, and L. R. DeHaan, 2018: Energy, water 3 and carbon exchange over a perennial Kernza wheatgrass crop. Agric. For. Meteorol., 249, 120-4 doi:10.1016/J.AGRFORMET.2017.11.022. 137. https://www.sciencedirect.com/science/article/pii/S0168192317303957 (Accessed May 17, 5 2018). 6 7 Olsson, L., M. Opondo, P. Tschakert, A. Agrawal, S. Eriksen, S. Ma, L. Perch, and S. Zakieldeen, 2014: 8 Livelihoods and Poverty. Climate change 2014: impacts, adaptation, and vulnerability: Working 9 Group II contribution to the fifth assessment report of the Intergovernmental Panel on Climate 10 Change, C.B. Field, V.R. Barros, and Et al, Eds., Cambridge University Press, Cambridge, UK, and New York, USA, 793-832 https://brage.bibsys.no/xmlui/handle/11250/2387830 (Accessed 11 December 9, 2017). 12 13 Olsson, L., A. Jerneck, H. Thoren, J. Persson, and D. O'Byrne, 2015: Why resilience is unappealing to 14 social science: Theoretical and empirical investigations of the scientific use of resilience. Sci. Adv., 15 1, e1400217-e1400217, doi:10.1126/sciadv.1400217. http://advances.sciencemag.org/cgi/doi/10.1126/sciadv.1400217 (Accessed May 25, 2018). 16 Omondi, M. O., X. Xia, A. Nahayo, X. Liu, P. K. Korai, and G. Pan, 2016: Quantification of biochar 17 18 effects on soil hydrological properties using meta-analysis of literature data. Geoderma, 274, 28– 19 34, doi:10.1016/J.GEODERMA.2016.03.029. https://www.sciencedirect.com/science/article/pii/S0016706116301471 (Accessed December 2, 20 21 2017). 22 Ovalle-Rivera, O., P. Läderach, C. Bunn, M. Obersteiner, and G. Schroth, 2015: Projected Shifts in 23 Coffea arabica Suitability among Major Global Producing Regions Due to Climate Change. PLoS 24 One. 10. e0124155. doi:10.1371/journal.pone.0124155. 25 http://dx.plos.org/10.1371/journal.pone.0124155 (Accessed May 22, 2018). Owour, B., W. Mauta, and S. Eriksen, 2011: Sustainable adaptation and human security: Interactions 26 27 between pastoral and agropastoral groups in dryland Kenya. Clim. Dev., 3, 42-58, 28 doi:10.3763/cdev.2010.0063. http://www.tandfonline.com/doi/abs/10.3763/cdev.2010.0063 29 (Accessed May 16, 2018). 30 Page, S. E., J. O. Rieley, and C. J. Banks, 2011: Global and regional importance of the tropical peatland 31 carbon pool. Glob. Chang. Biol., 17, 798–818, doi:10.1111/j.1365-2486.2010.02279.x. 32 Parajuli, P. B., P. Jayakody, G. F. Sassenrath, and Y. Ouyang, 2016: Assessing the impacts of climate 33 change and tillage practices on stream flow, crop and sediment yields from the Mississippi River 34 Basin. Agric. Water Manag., 168, 112–124, doi:10.1016/J.AGWAT.2016.02.005. 35 https://www.sciencedirect.com/science/article/pii/S0378377416300427 (Accessed May 23, 36 2018). 37 Pataki, D. E., and Coauthors, 2011: Coupling biogeochemical cycles in urban environments: ecosystem 38 services, green solutions, and misconceptions. Front. Ecol. Environ., 9, 27-36, 39 doi:10.1890/090220. http://doi.wiley.com/10.1890/090220 (Accessed May 17, 2018). 40 Paustian, K., J. Lehmann, S. Ogle, D. Reay, G. P. Robertson, and P. Smith, 2016: Climate-smart soils. 41 Nature, 532. 49-57. doi:10.1038/nature17174. 42 http://www.nature.com/doifinder/10.1038/nature17174 (Accessed May 21, 2018). 43 Pearson, T. R. H., S. Brown, L. Murray, and G. Sidman, 2017: Greenhouse gas emissions from tropical 44 forest degradation: an underestimated source. Carbon Balance Manag., **12**. 3. 45 doi:10.1186/s13021-017-0072-2. http://cbmjournal.springeropen.com/articles/10.1186/s13021-017-0072-2 (Accessed May 26, 2018). 46 47 Pendleton, L., and Coauthors, 2012: Estimating Global "Blue Carbon" Emissions from Conversion and 48 Degradation Vegetated Coastal Ecosystems. One, 7, e43542, of PLoS 49 doi:10.1371/journal.pone.0043542. http://www.ncbi.nlm.nih.gov/pubmed/22962585 (Accessed

- 1 May 12, 2018).
- Peng X; Deng, Y; Peng, Y; Yue, K., 2018: Effects of biochar addition on toxic element concentrations
   in plants: A meta-analysis. *Sci. Total Environ.*,.
- Penman, J., and Coauthors, 2003: Good practice guidance for land use, land-use change and forestry.
  Institute for Global Environmental Strategies,
- 6 https://www.cabdirect.org/cabdirect/abstract/20083162304 (Accessed May 26, 2018).
- Percival, V., and T. Homer-Dixon, 1995: Environmental scarcity and violent conflict: the case of
   Rwanda. https://www.popline.org/node/296916 (Accessed May 15, 2018).
- 9 Pérez-Valera, E., M. Goberna, and M. Verdú, 2015: Phylogenetic structure of soil bacterial predicts 10 communities ecosystem functioning. FEMS Microbiol. Ecol. 91. 11 doi:10.1093/femsec/fiv031. https://academic.oup.com/femsec/article/545842/Phylogenetic 12 (Accessed May 2, 2018).
- Pergola, M., A. Persiani, A. M. Palese, V. Di Meo, V. Pastore, C. D'Adamo, and G. C., 2017:
   Composting: The way for a sustainable agriculture. *Appl. Soil Ecol*,.
- Peters, P. E., 2004: Inequality and Social Conflict Over Land in Africa. J. Agrar. Chang., 4, 269–314,
   doi:10.1111/j.1471-0366.2004.00080.x. http://doi.wiley.com/10.1111/j.1471-0366.2004.00080.x
   (Accessed April 16, 2018).
- Petschel-Held, G.; Lüdeke, M.K.B.; Reusswig, F., 1999: Actors, structures and environment: a
  comparative and transdisciplinary view on regional case studies of global environmental change.
  In: Lohnert, B., Geist, H. (Eds.). Coping with changing environments: social dimensions of
  endangered ecosystems in the developing world. Ashgate, London, 255–291.
- Petzold, J., 2016: Limitations and opportunities of social capital for adaptation to climate change: a case
   study on the Isles of Scilly. *Geogr. J.*, 182, 123–134, doi:10.1111/geoj.12154.
- Piguet, E., R. Kaenzig, and J. Guélat, 2018: The uneven geography of research on "environmental migration." *Popul. Environ.*, 1–27, doi:10.1007/s11111-018-0296-4.
   http://link.springer.com/10.1007/s11111-018-0296-4 (Accessed May 25, 2018).
- Poeplau, C., and A. Don, 2015: Carbon sequestration in agricultural soils via cultivation of cover crops
  A meta-analysis. *Agric. Ecosyst. Environ.*, 200, 33–41, doi:10.1016/J.AGEE.2014.10.024.
  https://www.sciencedirect.com/science/article/pii/S0167880914004873 (Accessed May 11, 2018).
- Poesen, J. W. A., and J. M. Hooke, 1997: Erosion, flooding and channel management in Mediterranean
  environments of southern Europe. *Prog. Phys. Geogr.*, 21, 157–199,
  doi:10.1177/030913339702100201.
- 34 http://journals.sagepub.com/doi/10.1177/030913339702100201 (Accessed May 21, 2018).
- Poff, N. L., 2002: Ecological response to and management of increased flooding caused by climate
  change. *Philos. Trans. R. Soc. A Math. Phys. Eng. Sci.*, 360, 1497–1510,
  doi:10.1098/rsta.2002.1012.
- http://rsta.royalsocietypublishing.org/cgi/doi/10.1098/rsta.2002.1012 (Accessed December 27, 2017).
- Polidoro, B. A., and Coauthors, 2010: The Loss of Species: Mangrove Extinction Risk and Geographic
  Areas of Global Concern. *PLoS One*, **5**, e10095, doi:10.1371/journal.pone.0010095.
  http://dx.plos.org/10.1371/journal.pone.0010095 (Accessed May 11, 2018).
- Polley, H. W., D. D. Briske, J. A. Morgan, K. Wolter, D. W. Bailey, and J. R. Brown, 2013: Climate
  Change and North American Rangelands: Trends, Projections, and Implications. *Rangel. Ecol. Manag.*, 66, 493–511, doi:10.2111/REM-D-12-00068.1.
  http://linkinghub.elsevier.com/retrieve/pii/S1550742413500595 (Accessed March 6, 2018).
- 47 Ponce Campos, G. E., and Coauthors, 2013: Ecosystem resilience despite large-scale altered 48 hydroclimatic conditions. *Nature*, **494**, 349–352, doi:10.1038/nature11836.

- 1 http://www.nature.com/doifinder/10.1038/nature11836 (Accessed January 3, 2018).
- Porter, J., and Coauthors, 2014: Climate change 2014 : impacts, adaptation, and vulnerability : Working
  Group II contribution to the fifth assessment report of the Intergovernmental Panel on Climate
  Change. *Climate change 2014: impacts, adaptation, and vulnerability. Part A: global and sectoral aspects*, Christopher B. Field et al., Eds., Cambridge University Press, New York, United
  States, 485–533 https://espace.library.uq.edu.au/view/UQ:353459 (Accessed March 15, 2018).
- Post, W. M., and K. C. Kwon, 2000: Soil carbon sequestration and land-use change: processes and
   potential. *Glob. Chang. Biol.*, 6, 317–327, doi:10.1046/j.1365-2486.2000.00308.x.
   http://doi.wiley.com/10.1046/j.1365-2486.2000.00308.x (Accessed May 21, 2018).
- Potapov, P., and Coauthors, 2008: Mapping the World's Intact Forest Landscapes by Remote Sensing.
   *Ecol.* Soc., **13**, art51, doi:10.5751/ES-02670-130251.
   http://www.ecologyandsociety.org/vol13/iss2/art51/ (Accessed May 26, 2018).
- Potschin, M., R. H. (Roy H. . Haines-Young, R. Fish, and R. K. Turner, 2016: *Routledge handbook of ecosystem services*. 629 pp.
- Prein, A. F., C. Liu, K. Ikeda, S. B. Trier, R. M. Rasmussen, G. J. Holland, and M. P. Clark, 2017:
  Increased rainfall volume from future convective storms in the US. *Nat. Clim. Chang.*, 7, 880–
  884, doi:10.1038/s41558-017-0007-7. https://www.nature.com/articles/s41558-017-0007-7.pdf
  (Accessed March 16, 2018).
- Pretty, J., and Z. P. Bharucha, 2014: Sustainable intensification in agricultural systems. *Ann. Bot.*, **114**,
   1571–1596, doi:10.1093/aob/mcu205. https://academic.oup.com/aob/article lookup/doi/10.1093/aob/mcu205 (Accessed May 21, 2018).
- Price, D. T., and Coauthors, 2013: Anticipating the consequences of climate change for Canada's boreal
   forest ecosystems. *Environ. Rev.*, 21, 322–365, doi:10.1139/er-2013-0042.
- Price, O. F., and R. A. Bradstock, 2012: The efficacy of fuel treatment in mitigating property loss during
  wildfires: Insights from analysis of the severity of the catastrophic fires in 2009 in Victoria,
  Australia. J. Environ. Manage., 113, 146–157, doi:10.1016/j.jenvman.2012.08.041.
  http://dx.doi.org/10.1016/j.jenvman.2012.08.041.
- Prince, S. D., 2016: Where Does Desertification Occur? Mapping Dryland Degradation at Regional to
  Global Scales. *The End of Desertification*, R. Behnke and M. Mortimore, Eds., Springer, Berlin,
  Heidelberg, 225–263 http://link.springer.com/10.1007/978-3-642-16014-1\_9 (Accessed May 25,
  2018).
- Pryor, S. C., and R. J. Barthelmie, 2010: Climate change impacts on wind energy: A review. *Renew. Sustain. Energy Rev.*, **14**, 430–437, doi:10.1016/J.RSER.2009.07.028.
   https://www.sciencedirect.com/science/article/pii/S1364032109001713 (Accessed March 14, 2018).
- Quinton, J. N., G. Govers, K. van Oost, and R. D. Bardgett, 2010: The impact of agricultural soil erosion
   on biogeochemical cycling. *Nat. Geosci.*, 3, 311–314.
   https://www.cabdirect.org/cabdirect/abstract/20103162956 (Accessed May 7, 2018).
- Quisthoudt, K., J. Adams, A. Rajkaran, F. Dahdouh-Guebas, N. Koedam, and C. F. Randin, 2013:
  Disentangling the effects of global climate and regional land-use change on the current and future
  distribution of mangroves in South Africa. *Biodivers. Conserv.*, 22, 1369–1390,
  doi:10.1007/s10531-013-0478-4.
- Rahmstorf, S., 2010: A new view on sea level rise. *Nat. Reports Clim. Chang.*, 44–45,
  doi:10.1038/climate.2010.29. http://www.nature.com/doifinder/10.1038/climate.2010.29
  (Accessed May 31, 2018).
- Raleigh, C., and H. Urdal, 2007: Climate change, environmental degradation and armed conflict. *Polit. Geogr.*, 26, 674–694, doi:10.1016/J.POLGEO.2007.06.005.
   https://www.sciencedirect.com/science/article/pii/S096262980700087X (Accessed May 16,

1	2019)
L	2018)

- Ramankutty, N., J. A. Foley, J. Norman, and K. McSweeney, 2002: The global distribution of cultivable
  lands: current patterns and sensitivity to possible climate change. *Glob. Ecol. Biogeogr.*, 11, 377–
  392, doi:10.1046/j.1466-822x.2002.00294.x. http://doi.wiley.com/10.1046/j.1466822x.2002.00294.x (Accessed May 22, 2018).
- Rasul, G., a Mahmood, a Sadiq, and S. I. Khan, 2012: Vulnerability of the Indus Delta to Climate
   Change in Pakistan *J. Meteorol.*, 8, 89–107.
- Ratter, B. M. W., J. Petzold, and K. Sinane, 2016: Considering the locals: coastal construction and destruction in times of climate change on Anjouan, Comoros. *Nat. Resour. Forum*, 40, 112–126, doi:10.1111/1477-8947.12102.
- Ravi, S., D. D. Breshears, T. E. Huxman, and P. D'Odorico, 2010: Land degradation in drylands: Interactions among hydrologic–aeolian erosion and vegetation dynamics. *Geomorphology*, **116**, 236–245, doi:10.1016/j.geomorph.2009.11.023.
   http://linkinghub.elsevier.com/retrieve/pii/S0169555X09005108 (Accessed December 27, 2017).
- Reed, M.S.; Stringer, L. ., 2016: Land degradation, desertification and climate change: anticipating,
   assessing and adapting to future change. New York, NY: Routledge.
- Reed, M. S., 2005: *Participatory rangeland monitoring and management in the Kalahari, Botswana*.
   University of Leeds, http://etheses.whiterose.ac.uk/376/ (Accessed May 16, 2018).
- 19 —, and L. C. Stringer, 2016: *Land Degradation, Desertification and Climate Change*. Taylor and
   20 Francis, Milton Park, Abingdon, UK, 178 pp.
- Reed, M. S., A. J. Dougill, and M. J. Taylor, 2007: Integrating local and scientific knowledge for
   adaptation to land degradation: Kalahari rangeland management options. *L. Degrad. Dev.*, 18,
   249–268, doi:10.1002/ldr.777. http://doi.wiley.com/10.1002/ldr.777 (Accessed April 16, 2018).
- Reenberg, A., T. Birch-Thomsen, O. Mertz, B. Fog, and S. Christiansen, 2008: Adaptation of Human
  Coping Strategies in a Small Island Society in the SW Pacific—50 Years of Change in the Coupled
  Human–Environment System on Bellona, Solomon Islands. *Hum. Ecol.*, 36, 807–819,
  doi:10.1007/s10745-008-9199-9. http://link.springer.com/10.1007/s10745-008-9199-9 (Accessed
  May 14, 2018).
- Reid, P., and C. Vogel, 2006: Living and responding to multiple stressors in South Africa—Glimpses
   from KwaZulu-Natal. *Glob. Environ. Chang.*, 16, 195–206,
   doi:10.1016/J.GLOENVCHA.2006.01.003.
- https://www.sciencedirect.com/science/article/pii/S095937800600015X (Accessed May 14, 2018).
- Reyer, C. P. O., and Coauthors, 2015: Forest resilience and tipping points at different spatio-temporal
  scales: approaches and challenges. *J. Ecol.*, **103**, 5–15, doi:10.1111/1365-2745.12337.
  http://dx.doi.org/10.1111/1365-2745.12337.
- Reynolds, J. F., and Coauthors, 2007: Ecology: Global desertification: Building a science for dryland
   development. *Science (80-. ).*, **316**, 847–851, doi:10.1126/science.1131634.
- Reynolds, J. F., and Coauthors, 2011: Scientific concepts for an integrated analysis of desertification.
   *L. Degrad. Dev.*, 22, 166–183, doi:10.1002/ldr.1104. http://doi.wiley.com/10.1002/ldr.1104
   (Accessed May 22, 2018).
- Ritzema, H., S. Limin, K. Kusin, J. Jauhiainen, and H. Wösten, 2014: Canal blocking strategies for
  hydrological restoration of degraded tropical peatlands in Central Kalimantan, Indonesia. *Catena*,
  114, 11–20, doi:10.1016/j.catena.2013.10.009.
- Rizwan, M., S. Ali, M. F. Qayyum, M. Ibrahim, M. Zia-ur-Rehman, T. Abbas, and Y. S. Ok, 2016:
  Mechanisms of biochar-mediated alleviation of toxicity of trace elements in plants: a critical
  review. *Environ. Sci. Pollut. Res.*, 23, 2230–2248, doi:10.1007/s11356-015-5697-7.
  https://doi.org/10.1007/s11356-015-5697-7.

- Roberts, D., 2010: Prioritizing climate change adaptation and local level resilience in Durban, South
   Africa. *Environ.* Urban., 22, 397–413, doi:10.1177/0956247810379948.
   http://journals.sagepub.com/doi/10.1177/0956247810379948 (Accessed May 17, 2018).
- 4 —, and S. O'Donoghue, 2013: Urban environmental challenges and climate change action in Durban,
  5 South Africa. *Environ. Urban.*, 25, 299–319, doi:10.1177/0956247813500904.
  6 http://journals.sagepub.com/doi/10.1177/0956247813500904 (Accessed May 17, 2018).
- Rockstrom, J., and Coauthors, 2009: A safe operating space for humanity. *Nature*, 461, 472–475, doi:10.1038/461472a.
- Rogelj, J., G. Luderer, R. C. Pietzcker, E. Kriegler, M. Schaeffer, V. Krey, and K. Riahi, 2015: Energy
  system transformations for limiting end-of-century warming to below 1.5 °C. *Nat. Clim. Chang.*,
  5, 519–527, doi:10.1038/nclimate2572. http://www.nature.com/articles/nclimate2572 (Accessed
  March 16, 2018).
- Romero-sanchez, M. E., A. Gonzalez-hernandez, and F. Moreno-sanchez, 2016: The Assessment of
   Land Degradation and Desertification in Mexico: Mapping Regional Trend Indicators with
   Satellite Data. *Land Degradation and Desertification a Global Crisis*, 4–27.
- Romo-Leon, J. R., W. J. D. van Leeuwen, and A. Castellanos-Villegas, 2014: Using remote sensing
   tools to assess land use transitions in unsustainable arid agro-ecosystems. *J. Arid Environ.*, 106,
   27–35, doi:10.1016/j.jaridenv.2014.03.002.
- Rosenzweig, C., and D. Hillel, 1998: Climate change and the global harvest: potential impacts of the
   greenhouse effect on agriculture. Oxford University Press, Oxford, UK, 324 pp.
   https://www.cabdirect.org/cabdirect/abstract/19990707862 (Accessed May 15, 2018).
- Rosenzweig, C., and Coauthors, 2014: Assessing agricultural risks of climate change in the 21st century
  in a global gridded crop model intercomparison. *Proc. Natl. Acad. Sci. U. S. A.*, **111**, 3268–3273,
  doi:10.1073/pnas.1222463110. http://www.ncbi.nlm.nih.gov/pubmed/24344314 (Accessed May
  31, 2018).
- Routschek, A., J. Schmidt, and F. Kreienkamp, 2014: Impact of climate change on soil erosion A
   high-resolution projection on catchment scale until 2100 in Saxony/Germany. *CATENA*, 121, 99–
   109, doi:10.1016/J.CATENA.2014.04.019.
   https://www.sciencedirect.com/science/article/pii/S0341816214001283 (Accessed May 23,
- 30 2018).
- Ruan, L., A. K. Bhardwaj, S. K. Hamilton, and G. P. Robertson, 2016: Nitrogen fertilization challenges
   the climate benefit of cellulosic biofuels. *Environ. Res. Lett.*, **11**, doi:10.1088/1748 9326/11/6/064007.
- Ruddiman, W. F., 2003: The Anthropogenic Greenhouse Era Began Thousands of Years Ago. *Clim. Change*, **61**, 261–293, doi:10.1023/B:CLIM.0000004577.17928.fa.
   http://link.springer.com/10.1023/B:CLIM.0000004577.17928.fa (Accessed May 11, 2018).
- Ruggiero, P., 2013: Is the Intensifying Wave Climate of the U.S. Pacific Northwest Increasing Flooding
  and Erosion Risk Faster Than Sea-Level Rise? J. Waterw. Port, Coastal, Ocean Eng., 139, 88–
  97, doi:10.1061/(ASCE)WW.1943-5460.0000172.
  http://ascelibrary.org/doi/10.1061/%28ASCE%29WW.1943-5460.0000172 (Accessed May 31, 2018).
- Rulli, M. C., S. Bozzi, M. Spada, D. Bocchiola, and R. Rosso, 2006: Rainfall simulations on a fire disturbed mediterranean area. *J. Hydrol.*, 327, 323–338, doi:10.1016/j.jhydrol.2005.11.037.
- Ruppert, J. C., A. Holm, S. Miehe, E. Muldavin, H. A. Snyman, K. Wesche, and A. Linstädter, 2012:
  Meta-analysis of ANPP and rain-use efficiency confirms indicative value for degradation and
  supports non-linear response along precipitation gradients in drylands. *J. Veg. Sci.*, 23, 1035–
  1050, doi:10.1111/j.1654-1103.2012.01420.x. http://doi.wiley.com/10.1111/j.16541103.2012.01420.x (Accessed January 3, 2018).

- Sá, J. C. de M., R. Lal, C. C. Cerri, K. Lorenz, M. Hungria, and P. C. de Faccio Carvalho, 2017: Lowcarbon agriculture in South America to mitigate global climate change and advance food security.
   *Environ.* Int., 98, 102–112, doi:10.1016/J.ENVINT.2016.10.020.
   https://www.sciencedirect.com/science/article/pii/S0160412016306341 (Accessed April 29, 2018).
- Sachs, J. D., 2007: Poverty and environmental stress fuel Darfur crisis. *Nature*, 449, 24–24,
  doi:10.1038/449024a. http://www.nature.com/doifinder/10.1038/449024a (Accessed May 15, 2018).
- Safirel, U.N; Adeel, Z., 2005: Dryland systems. In Hassan R, Scholes R, Ash N (eds). *Ecosystems and Human Well-Being: Current State and Trends, Vol. 1, Washing ton DC, Island Press*, 623–629.
- Sala, O. E., and J. W. Karl, 2013: Land degradation and climate change: A sin of omission? *Frontiers in Ecology and the Environment*.
- Salehyan, I., 2008: From Climate Change to Conflict? No Consensus Yet. J. Peace Res., 45, 315–326,
   doi:10.1177/0022343308088812. http://journals.sagepub.com/doi/10.1177/0022343308088812
   (Accessed May 16, 2018).
- Sanderman, J., and J. A. Baldock, 2010: Accounting for soil carbon sequestration in national
   inventories: A soil scientist's perspective. *Environ. Res. Lett.*, 5, doi:10.1088/1748 9326/5/3/034003.
- Sanderson, M. A., G. Brink, R. Stout, and L. Ruth, 2013: Grass–Legume Proportions in Forage Seed
  Mixtures and Effects on Herbage Yield and Weed Abundance. *Agron. J.*, 105, 1289,
  doi:10.2134/agronj2013.0131. https://www.agronomy.org/publications/aj/abstracts/105/5/1289
  (Accessed May 21, 2018).
- Santibañez, Q.F;Santibáñez, V., 2007: rends in Land Degradation in Latin America and the Caribbean,
   the role of climate change: *Climate and Land Degradation World Meteorological Organization*.
   *Ginebra. Springer Verlag*, 65–81.
- Sasaki, T., T. Okayasu, U. Jamsran, and K. Takeuchi, 2007: Threshold changes in vegetation along a
  grazing gradient in Mongolian rangelands. *J. Ecol.*, **0**, 071106211313003–???,
  doi:10.1111/j.1365-2745.2007.01315.x. http://doi.wiley.com/10.1111/j.1365-2745.2007.01315.x
  (Accessed December 28, 2017).
- Saugier, B., 2001: Estimations of Global Terrestrial Productivity: Converging Toward a Single
   Number? *Terrestrial Global Productivity*, J. Roy, Ed., Academic Press, San Diego, CA, 543–556.
- Savard, J.-P., P. Bernatchez, F. Morneau, and F. Saucier, 2009: Vulnérabilité des communautés côtières
  de l'est du Québec aux impacts des changements climatiques. *La Houille Blanche*, 59–66,
  doi:10.1051/lhb/2009015. http://www.shf-lhb.org/10.1051/lhb/2009015 (Accessed May 31,
  2018).
- Scheffran, J., M. Brzoska, J. Kominek, P. M. Link, and J. Schilling, 2012: Disentangling the climate conflict nexus: empirical and theoretical assessment of vulnerabilities and pathways. *Rev. Eur. Stud.*, 4, 1. http://www.ccsenet.org/journal/index.php/res/article/view/19277/13740 (Accessed
   May 15, 2018).
- Scherr, S. J., 2000: A downward spiral? Research evidence on the relationship between poverty and
  natural resource degradation. *Food Policy*, 25, 479–498, doi:10.1016/S0306-9192(00)00022-1.
  https://www.sciencedirect.com/science/article/pii/S0306919200000221 (Accessed May 15, 2018).
- Schlautman, B., S. Barriball, C. Ciotir, S. Herron, and A. Miller, 2018: Perennial Grain Legume
  Domestication Phase I: Criteria for Candidate Species Selection. *Sustainability*, 10, 730, doi:10.3390/su10030730. http://www.mdpi.com/2071-1050/10/3/730 (Accessed May 21, 2018).
- Schlesinger, W. H., 2009: On the fate of anthropogenic nitrogen. *Proc. Natl. Acad. Sci.*, 106, 203 LP 208. http://www.pnas.org/content/106/1/203.abstract.

- Schlesinger, W. H., and S. Jasechko, 2014: Transpiration in the global water cycle. *Agric. For. Meteorol.*, **189–190**, 115–117, doi:10.1016/J.AGRFORMET.2014.01.011.
   https://www.sciencedirect.com/science/article/pii/S0168192314000203#bib0060 (Accessed
   March 5, 2018).
- Schleussner, C.-F., and Coauthors, 2016: Science and policy characteristics of the Paris Agreement
   temperature goal. *Nat. Clim. Chang.*, 6, 827–835, doi:10.1038/nclimate3096.
   http://www.nature.com/articles/nclimate3096 (Accessed March 15, 2018).
- Schmidt, M. W. I., and Coauthors, 2011: Persistence of soil organic matter as an ecosystem property.
   *Nature*, **478**, 49–56, doi:10.1038/nature10386.
   http://www.nature.com/doifinder/10.1038/nature10386.
- Schnitzer, S. A., and Coauthors, 2011: Soil microbes drive the classic plant diversity-productivity
   pattern. *Ecology*, 92, 296–303.
- Schofield, R. V., and M. J. Kirkby, 2003: Application of salinization indicators and initial development
   of potential global soil salinization scenario under climatic change. *Global Biogeochem. Cycles*,
   **17**, n/a-n/a, doi:10.1029/2002GB001935. http://doi.wiley.com/10.1029/2002GB001935
   (Accessed December 27, 2017).
- Schulte, R. P. O., R. E. Creamer, T. Donnellan, N. Farrelly, R. Fealy, C. O'Donoghue, and D.
  O'hUallachain, 2014: Functional land management: A framework for managing soil-based
  ecosystem services for the sustainable intensification of agriculture. *Environ. Sci. Policy*, 38, 45–
  58, doi:10.1016/j.envsci.2013.10.002.
- Seager, R., Y. Kushnir, C. Kelley, S. Mohtadi, and M. Cane, 2017: Commentary on the Syria case:
   Climate as a contributing factor. doi:10.1016/j.polgeo.2017.06.013.
   https://www.researchgate.net/publication/318257278 (Accessed May 15, 2018).
- Sealey, N. E., 2006: The cycle of casuarina-induced beach erosion A case study from Andros,
   Bahamas. 12th Symp. Geol. Bahamas other Carbonate Reg. San Salvador. Bahamas, 196–204.
- Sedano, F., and Coauthors, 2016: The impact of charcoal production on forest degradation: a case study
   in Tete, Mozambique. *Environ. Res. Lett.*, **11**, 094020, doi:10.1088/1748-9326/11/9/094020.
   http://stacks.iop.org/1748-
- 29 9326/11/i=9/a=094020?key=crossref.a3ab07e751e2b171e389c7728e1c82fc (Accessed May 23, 2018).
- Selby, J., O. Dahi, C. Fröhlich, and M. Hulme, 2017a: Climate change and the Syrian civil war revisited:
   A rejoinder. *Polit. Geogr.*, 60, 253–255, doi:10.1016/J.POLGEO.2017.08.001.
   https://www.sciencedirect.com/science/article/pii/S0962629817302585 (Accessed May 15, 2018).
- Markovski and Strain Strain C. Fröhlich, and M. Hulme, 2017b: Climate change and the Syrian civil war revisited.
   *Polit. Geogr.*, **60**, 232–244, doi:10.1016/J.POLGEO.2017.05.007.
   https://www.sciencedirect.com/science/article/pii/S0962629816301822 (Accessed May 15, 2018).
- Serpa, D., and Coauthors, 2015: Impacts of climate and land use changes on the hydrological and
   erosion processes of two contrasting Mediterranean catchments. *Sci. Total Environ.*, 538, 64–77,
   doi:10.1016/J.SCITOTENV.2015.08.033.
- https://www.sciencedirect.com/science/article/pii/S0048969715305386?via%3Dihub (Accessed
   March 14, 2018).
- Seto, K. C., B. Güneralp, and L. R. Hutyra, 2012: Global forecasts of urban expansion to 2030 and
  direct impacts on biodiversity and carbon pools. *Proc. Natl. Acad. Sci. U. S. A.*, 109, 16083–
  16088, doi:10.1073/pnas.1211658109. http://www.ncbi.nlm.nih.gov/pubmed/22988086
  (Accessed May 17, 2018).
- 48 Settele, J., and Coauthors, 2015: Terrestrial and Inland Water Systems. *Climate Change 2014 Impacts,* 49 *Adaptation, and Vulnerability*, C.B. Field, V.R. Barros, D.J. Dokken, K.J. Mach, and M.D.

- 1 Mastrandrea, Eds., Cambridge University Press, Cambridge, 271–360 2 http://ebooks.cambridge.org/ref/id/CBO9781107415379A025 (Accessed January 2, 2018).
- Shadkam, S., F. Ludwig, P. van Oel, �ağla Kirmit, and P. Kabat, 2016: Impacts of climate change
   and water resources development on the declining inflow into Iran's Urmia Lake. *J. Great Lakes Res.*, 42, 942–952, doi:10.1016/j.jglr.2016.07.033.
- Shakesby, R. A., P. J. Wallbrink, S. H. Doerr, P. M. English, C. J. Chafer, G. S. Humphreys, W. H.
  Blake, and K. M. Tomkins, 2007: Distinctiveness of wildfire effects on soil erosion in south-east
  Australian eucalypt forests assessed in a global context. *For. Ecol. Manage.*, 238, 347–364,
  doi:10.1016/J.FORECO.2006.10.029.
- https://www.sciencedirect.com/science/article/pii/S037811270601084X?via%3Dihub (Accessed
   May 14, 2018).
- 12 Shao, Y., 2008: *Physics and modelling of wind erosion*. Springer, 452 pp.
- Sharma, P., V. Abrol, K. R. Sharma, N. Sharma, V. K. Phogat, and V. Vikas, 2016: Impact of
   Conservation Tillage on Soil Organic Carbon and Physical Properties –a Review. *Int. J. Bio- resource Stress Manag.*, 7, 151–161, doi:10.5958/0976-4038.2016.00024.5.
- Shearman, P., J. Bryan, and J. P. Walsh, 2013: Trends in Deltaic Change over Three Decades in the
  Asia-Pacific Region. *J. Coast. Res.*, 290, 1169–1183, doi:10.2112/JCOASTRES-D-12-00120.1.
  http://www.bioone.org/doi/abs/10.2112/JCOASTRES-D-12-00120.1 (Accessed May 31, 2018).
- Showers, K. B., 2005: *Imperial gullies : soil erosion and conservation in Lesotho*. Ohio University
   Press, 346 pp.
- Simon, J., A. Diego, P. Marija, B. Ana Catarina, G. Jan Willem van, A. H. Bruce, and V. Frank, 2017:
   Biochar boosts tropical but not temperate crop yields. *Environ. Res. Lett.*, 12, 53001.
   http://stacks.iop.org/1748-9326/12/i=5/a=053001.
- Simonsen, S. H., and Coauthors, 2014: Applying resilience thinking: seven principles for building
   *resilience* in social-ecological systems.
   http://stockholmresilience.org/download/18.10119fc11455d3c557d6928/1459560241272/SRC+
   Applying+Resilience+final.pdf.
- Singh, B. K., R. D. Bardgett, P. Smith, and D. S. Reay, 2010a: Microorganisms and climate change:
   terrestrial feedbacks and mitigation options. *Nat. Rev. Microbiol.*, 8, 779–790,
   doi:10.1038/nrmicro2439. http://www.nature.com/articles/nrmicro2439 (Accessed May 2, 2018).
- 31 Singh, B. P., and A. L. Cowie, 2014: Long-term influence of biochar on native organic carbon 32 mineralisation in low-carbon clayey soil. Sci. a Rep., 4. 3687. 33 doi:10.1038/srep03687https://www.nature.com/articles/srep03687#supplementary-information. 34 http://dx.doi.org/10.1038/srep03687.
- Singh, B. P., B. J. Hatton, S. Balwant, and a L. Cowie, 2010b: The role of biochar in reducing nitrous
  oxide emissions and nitrogen leaching from soil. *Proc. 19th World Congr. Soil Sci. Soil Solut. a Chang. world, Brisbane, Aust. 1-6 August 2010. Congr. Symp. 4 Greenh. gases from soils*, 257–
  259, doi:10.2134/jeq2009.0138.
- Singh, B. P., A. L. Cowie, and R. J. Smernik, 2012: Biochar Carbon Stability in a Clayey Soil As a
  Function of Feedstock and Pyrolysis Temperature. *Environ. Sci. Technol.*,
  doi:10.1021/es302545b. http://pubs.acs.org/doi/abs/10.1021/es302545b.
- 42 —, Y. Fang, M. Boersma, D. Collins, L. Van Zwieten, and L. M. Macdonald, 2015: In Situ
  43 Persistence and Migration of Biochar Carbon and Its Impact on Native Carbon Emission in
  44 Contrasting Soils under Managed Temperate Pastures. *PLoS One*, **10**, e0141560,
  45 doi:10.1371/journal.pone.0141560. http://dx.plos.org/10.1371/journal.pone.0141560 (Accessed
  46 December 1, 2017).
- Slobbe, E., H. J. Vriend, S. Aarninkhof, K. Lulofs, M. Vries, and P. Dircke, 2013: Building with Nature:
   in search of resilient storm surge protection strategies. *Nat. Hazards*, 65, 947–966,

1

doi:10.1007/s11069-012-0342-y.

- Smith, P., 2016: Soil carbon sequestration and biochar as negative emission technologies. *Glob. Chang. Biol.*, 22, 1315–1324, doi:10.1111/gcb.13178. http://doi.wiley.com/10.1111/gcb.13178
   (Accessed December 1, 2017).
- Smith, P., and Coauthors, 2014: Agriculture, Forestry and Other Land Use (AFOLU). *Climate Change*2014: Mitigation of Climate Change. Contribution of Working Group III to the Fifth Assessment *Report of the Intergovernmental Panel on Climate Change*, O. Edenhofer et al., Eds., Cambridge
  University Press, Cambridge, United Kingdom and New York, NY, USA.
- Smith, P., and Coauthors, 2016a: Biophysical and economic limits to negative CO2 emissions. *Nat. Clim. Chang.*, 6, 42–50, doi:10.1038/nclimate2870. http://www.nature.com/articles/nclimate2870
   (Accessed March 16, 2018).
- , and Coauthors, 2016b: Global change pressures on soils from land use and management. *Glob. Chang. Biol.*, 22, 1008–1028, doi:10.1111/gcb.13068. http://doi.wiley.com/10.1111/gcb.13068
   (Accessed May 21, 2018).
- Smyth, C. E., G. Stinson, E. Neilson, T. C. Lemprière, M. Hafer, G. J. Rampley, and W. A. Kurz, 2014:
  Quantifying the biophysical climate change mitigation potential of Canada's forest sector. *Biogeosciences*, 11, 3515–3529, doi:10.5194/bg-11-3515-2014.
  www.biogeosciences.net/11/3515/2014/ (Accessed May 26, 2018).
- Solomon, N., E. Birhane, C. Gordon, M. Haile, F. Taheri, H. Azadi, and J. Scheffran, 2018:
  Environmental impacts and causes of conflict in the Horn of Africa: A review. *Earth-Science Rev.*, **177**, 284–290, doi:10.1016/J.EARSCIREV.2017.11.016.
  https://www.sciencedirect.com/science/article/pii/S0012825217301356 (Accessed May 16, 2018).
- Sonneveld, B. G. J. S., and D. L. Dent, 2009: How good is GLASOD? J. Environ. Manage., 90, 274– 25 283, doi:10.1016/J.JENVMAN.2007.09.008.
- https://www.sciencedirect.com/science/article/pii/S0301479707003441 (Accessed May 11, 2018).
- Sousa, F. F. de, C. Vieira-da-Silva, and F. B. Barros, 2018: The (in)visible market of miriti (Mauritia flexuosa L.f.) fruits, the "winter acai", in Amazonian riverine communities of Abaetetuba, Northern Brazil. *Glob. Ecol. Conserv.*, 14, e00393, doi:10.1016/j.gecco.2018.e00393.
- Sovacool, B. K., 2012: Perceptions of climate change risks and resilient island planning in the Maldives.
   *Mitig. Adapt. Strateg. Glob. Chang.*, **17**, 731–752, doi:10.1007/s11027-011-9341-7.
- Sow, S. . N. E. . M. S. . K. E., 2016: Cost, Drivers and Action Against Land Degradation in Senegal.
   In: Nkonya E., Mirzabaev A., von Braun J. (eds) Economics of Land Degradation and Improvem.
   *ent A Global Assessment for Sustainable Development. Springer, Cham.*, 577–608.
- Spence, J. R., 2001: The new boreal forestry: adjusting timber management to accommodate
   biodiversity. *Trends Ecol. Evol.*, 16, 591–593, doi:10.1016/S0169-5347(01)02335-7.
   https://www.sciencedirect.com/science/article/pii/S0169534701023357 (Accessed May 26, 2018).
- St.Clair, S. B., and J. P. Lynch, 2010: The opening of Pandora's Box: climate change impacts on soil fertility and crop nutrition in developing countries. *Plant Soil*, **335**, 101–115, doi:10.1007/s11104-010-0328-z. http://link.springer.com/10.1007/s11104-010-0328-z (Accessed May 15, 2018).
- 43 Stafford Smith, D. M., B. H. Walker, N. O. Abel, and F. S., and I. Chapin, 2009: Drylands: Coping
  44 with Uncertainty, Thresholds, and Changes in State. *in F. S. Chapin, III, G. P. Kofinas, and C.*45 *Folke, Editors. Principles of Ecosystem Stewardship: ResilienceBased World., Natural Resource*46 *Management in a Changing*, 1–5.
- Stafford Smith, D. M., N. Abel, B. Walker, and F. S. Chapin, 2009: Drylands: Coping with Uncertainty,
   Thresholds, and Changes in State. *Principles of Ecosystem Stewardship*, Springer New York, New

1 2	York, NY, 171–195 http://link.springer.com/10.1007/978-0-387-73033-2_8 (Accessed May 25, 2018).
3 4	Stavi, I., and R. Lal, 2015: Achieving Zero Net Land Degradation: Challenges and opportunities. J. Arid Environ., <b>112</b> , 44–51, doi:10.1016/j.jaridenv.2014.01.016.
5 6 7 8 9 10	<ul> <li>Steward, P. R., A. J. Dougill, C. Thierfelder, C. M. Pittelkow, L. C. Stringer, M. Kudzala, and G. E. Shackelford, 2018: The adaptive capacity of maize-based conservation agriculture systems to climate stress in tropical and subtropical environments: A meta-regression of yields. <i>Agric. Ecosyst. Environ.</i>, 251, 194–202, doi:10.1016/J.AGEE.2017.09.019. https://www.sciencedirect.com/science/article/pii/S016788091730419X (Accessed May 14, 2018).</li> </ul>
11 12	Stocking, M. A., and N. Murnaghan, 2001: A Handbook for the Field Assessment of Land Degradation. Routledge, https://www.taylorfrancis.com/books/9781849776219 (Accessed April 28, 2018).
13 14	Stockmann, U., and Coauthors, 2013: The knowns, known unknowns and unknowns of sequestration of soil organic carbon. <i>Agric. Ecosyst. Environ.</i> , <b>164</b> , 80–99, doi:10.1016/j.agee.2012.10.001.
15 16 17	van Straaten, O., M. D. Corre, K. Wolf, M. Tchienkoua, E. Cuellar, R. B. Matthews, and E. Veldkamp, 2015: Conversion of lowland tropical forests to tree cash crop plantations loses up to one-half of stored soil organic carbon. <i>Proc. Natl. Acad. Sci.</i> , <b>112</b> , 9956–9960, doi:10.1073/pnas.1504628112.
18 19 20 21	Stringer, L. C., 2009: Testing the orthodoxies of land degradation policy in Swaziland. <i>Land use policy</i> , <b>26</b> , 157–168, doi:10.1016/J.LANDUSEPOL.2008.01.008. https://www.sciencedirect.com/science/article/pii/S026483770800029X (Accessed May 16, 2018).
22 23 24	Stringer, L. C., and M. S. Reed, 2007: Land degradation assessment in Southern Africa: integrating local and scientific knowledge bases. L. Degrad. Dev., 18, 99–116, doi:10.1002/ldr.760. http://doi.wiley.com/10.1002/ldr.760 (Accessed April 28, 2018).
25 26 27 28	Stringer, L. C., M. Akhtar-Schuster, M. J. Marques, F. Amiraslani, S. Quatrini, and E. M. Abraham, 2011: Combating land degradation and desertification and enhancing food security: Towards integrated solutions. <i>Ann. Arid Zone</i> , <b>50</b> , 1–23. https://www.researchgate.net/publication/259459727 (Accessed May 15, 2018).
29 30	Stroosnijder, L., 2007: Rainfall and land degradation. In Sivakumar, M.V.K., Ndiang'ui, N. (eds.), Climate and Land Degradation. Springer, 167–195.
31 32 33 34	Sturrock, R. N., S. J. Frankel, A. V. Brown, P. E. Hennon, J. T. Kliejunas, K. J. Lewis, J. J. Worrall, and A. J. Woods, 2011: Climate change and forest diseases. <i>Plant Pathol.</i> , <b>60</b> , 133–149, doi:10.1111/j.1365-3059.2010.02406.x. http://doi.wiley.com/10.1111/j.1365-3059.2010.02406.x (Accessed March 5, 2018).
35 36 37	Sullivan, A. L., 2010: Chapter 5 - Grassland Fire Management in Future Climate. <i>Advances in Agronomy v106</i> , D.L.B.TA. in A. Sparks, Ed., Vol. 106 of, Academic Press, 173–208 http://www.sciencedirect.com/science/article/pii/S0065211310060050.
38 39 40 41	Sundström, J. F., and Coauthors, 2014: Future threats to agricultural food production posed by environmental degradation, climate change, and animal and plant diseases – a risk analysis in three economic and climate settings. <i>Food Secur.</i> , 6, 201–215, doi:10.1007/s12571-014-0331-y. http://link.springer.com/10.1007/s12571-014-0331-y (Accessed May 14, 2018).
42 43 44 45 46	Sussams, L. W., W. R. Sheate, and R. P. Eales, 2015: Green infrastructure as a climate change adaptation policy intervention: Muddying the waters or clearing a path to a more secure future? J. Environ. Manage., 147, 184–193, doi:10.1016/J.JENVMAN.2014.09.003. https://www.sciencedirect.com/science/article/pii/S0301479714004411 (Accessed May 17, 2018).
47	Swanson, F. J., 1981: Fire and geomorphic process. Fire Regime and Ecosystem Properties, H

48 Mooney, T.M. Bonnicksen, N.L. Christiansen, J.E. Lotan, and ReinersW.A., Eds., United States

- 1 Government Planning Office, Washington, DC, 401–421.
- Tadesse, G., 2001: Land Degradation: A Challenge to Ethiopia. *Environ. Manage.*, 27, 815–824, doi:10.1007/s002670010190.
- 4 https://link.springer.com/content/pdf/10.1007%2Fs002670010190.pdf (Accessed March 15, 2018).
- Tamarin-Brodsky, T., and Y. Kaspi, 2017: Enhanced poleward propagation of storms under climate
  change. *Nat. Geosci.*, **10**, 908–913, doi:10.1038/s41561-017-0001-8.
  http://www.nature.com/articles/s41561-017-0001-8 (Accessed March 16, 2018).
- Tarfasa, S., B. B. Balana, T. Tefera, T. Woldeamanuel, A. Moges, M. Dinato, and H. Black, 2018:
  Modeling Smallholder Farmers' Preferences for Soil Management Measures: A Case Study From
  South Ethiopia. *Ecol. Econ.*, 145, 410–419, doi:10.1016/j.ecolecon.2017.11.027.
  http://linkinghub.elsevier.com/retrieve/pii/S092180091631583X (Accessed April 16, 2018).
- Van Tassel, D. L., and Coauthors, 2017: Accelerating silphium domestication: An opportunity to develop new crop ideotypes and breeding strategies informed by multiple disciplines. *Crop Sci.*, 57, 1274–1284, doi:10.2135/cropsci2016.10.0834.
- Teng, J., and Coauthors, 2012: Estimating the Relative Uncertainties Sourced from GCMs and
  Hydrological Models in Modeling Climate Change Impact on Runoff. *J. Hydrometeorol.*, 13, 122–
  139, doi:10.1175/JHM-D-11-058.1. http://journals.ametsoc.org/doi/abs/10.1175/JHM-D-11058.1 (Accessed March 5, 2018).
- The Royal Society, 2014: *Resilience to extreme weather*. The Royal Society Science Policy Centre,
   London, UK, 124 pp. https://royalsociety.org/~/media/policy/projects/resilience-climate change/resilience-full-report.pdf (Accessed May 17, 2018).
- Thomas, R. J., 2008: 10th Anniversary Review: Addressing land degradation and climate change in
   dryland agroecosystems through sustainable land management. *J. Environ. Monit.*, 10, 595,
   doi:10.1039/b801649f. http://xlink.rsc.org/?DOI=b801649f (Accessed May 27, 2018).
- Thompson-Hall, M., E. R. Carr, and U. Pascual, 2016: Enhancing and expanding intersectional research
  for climate change adaptation in agrarian settings. *Ambio*, 45, 373–382, doi:10.1007/s13280-0160827-0. http://link.springer.com/10.1007/s13280-016-0827-0 (Accessed May 16, 2018).
- Thompson, I., B. Mackey, S. McNulty, and A. Mosseler, 2009: Forest resilience, biodiversity, and
   climate change. A synthesis of the biodiversity/resilience/stability relationship in forest
   ecosystems. Secretariat of the Convention on Biological Diversity, Montreal. Technical Series,
   Vol. 43 of, 67.
- Thomson, L. J., S. Macfadyen, and A. A. Hoffmann, 2010: Predicting the effects of climate change on
   natural enemies of agricultural pests. *Biol. Control*, **52**, 296–306,
   doi:10.1016/J.BIOCONTROL.2009.01.022.
- https://www.sciencedirect.com/science/article/pii/S1049964409000413 (Accessed May 14, 2018).
- Tighe, M., C. Muñoz-Robles, N. Reid, B. Wilson, and S. V Briggs, 2012: Hydrological thresholds of
   soil surface properties identified using conditional inference tree analysis. *Earth Surf. Process. Landforms*, 37, 620–632, doi:10.1002/esp.3191. http://dx.doi.org/10.1002/esp.3191.
- Tilman, D., C. Balzer, J. Hill, and B. L. Befort, 2011: Global food demand and the sustainable
  intensification of agriculture. *Proc. Natl. Acad. Sci. U. S. A.*, **108**, 20260–20264,
  doi:10.1073/pnas.1116437108. http://www.ncbi.nlm.nih.gov/pubmed/22106295 (Accessed
  March 15, 2018).
- 45 Tomich, T. P., and Coauthors, 2010: Conceptual Frameworkds for Ecosystem Assessment: Their development, ownership, and use. Human Well-Being A Manual for Assessment Practitioners, N. 46 47 Ash et al., Eds., Island Press. Washington DC. USA. p. 285 https://portals.iucn.org/library/efiles/documents/2010-029.pdf#page=90 (Accessed January 3, 48 49 2018).

- Toulmin, C., 2009: Securing land and property rights in sub-Saharan Africa: The role of local institutions. *Land use policy*, 26, 10–19, doi:10.1016/J.LANDUSEPOL.2008.07.006.
   https://www.sciencedirect.com/science/article/pii/S0264837708000811 (Accessed April 16, 2018).
- 5 —, and K. Brock, 2016: Desertification in the Sahel: Local Practice Meets Global Narrative.
  6 Springer, Berlin, Heidelberg, 37–63 http://link.springer.com/10.1007/978-3-642-16014-1\_2
  7 (Accessed May 12, 2018).
- 8 Trenberth, K. E., 1999: Conceptual Framework for Changes of Extremes of the Hydrological Cycle
  9 With Climate Change. *Weather and Climate Extremes*, Springer Netherlands, Dordrecht, 327–339
  10 http://link.springer.com/10.1007/978-94-015-9265-9\_18 (Accessed November 14, 2017).
- 11 —, 2011: Changes in precipitation with climate change. *Clim. Res.*, 47, 123–138,
   12 doi:10.2307/24872346. http://www.jstor.org/stable/24872346 (Accessed March 9, 2018).
- Turner, W., 2014: Conservation. Sensing biodiversity. Science, 346, 301–302,
  doi:10.1126/science.1256014. http://www.ncbi.nlm.nih.gov/pubmed/25324372 (Accessed May
  23, 2018).
- Tzoulas, K., K. Korpela, S. Venn, V. Yli-Pelkonen, A. Kaźmierczak, J. Niemela, and P. James, 2007:
  Promoting ecosystem and human health in urban areas using Green Infrastructure: A literature
  review. *Landsc. Urban Plan.*, 81, 167–178, doi:10.1016/J.LANDURBPLAN.2007.02.001.
  https://www.sciencedirect.com/science/article/pii/S0169204607000503 (Accessed May 17, 2018).
- UNCCD/Science-Policy-Interface, 2016: Land in Balance The Scientific Conceptual Framework for
   Land Degradation Neutrality The principles of LDN. *Sci. Br.*, **02**, 6.
- 23 UNCCD, 1994: United Nations Convention to Combat Desertification.
- 24 —, 2016a: Report of the Conference of the Parties on its twelfth session, held in Ankara from 12 to
   25 23 October 2015. Bon, Germany,
   26 https://www2.unccd.int/sites/default/files/sessions/documents/ICCD\_COP12\_20\_Add.1/20add1
   27 eng.pdf.
- 28 —, 2016b: Land Degradation Neutrality Target Setting A Technical Guide. Land degradation
   29 neutrality target setting programme. Bonn, Germany,
   30 https://www.unccd.int/sites/default/files/inline-files/LDN TS Technical
   31 Guide\_Draft\_English.pdf.
- 32 —, 2017: *The Global Land Outloook*. 1st ed. United Nations Convention to Combat Desertification,
   33 Bonn, Germany, 340 pp.
- UNEP, 2007: Sudan Post-Conflict Environmental Assessment. United Nations Environment
   Programme, Nairobi, Kenya, 358 pp. http://www.unep.org (Accessed May 15, 2018).
- 36 —, 2016: Unlocking the Sustainable Potential of Land Resources: Evaluation Systems, Strategies
   37 and Tools. A Report of the Working Group on Land and Soils of the International Resource Panel.
   38 Nairobi, Kenya,.
- 39 United Nations, 2015: World Urbanization Prospects: The 2014 Revision. Department of Economic 40 and Social Affairs of the UN, New York, USA. 517 pp. 41 https://esa.un.org/unpd/wup/publications/files/wup2014-report.pdf (Accessed May 21, 2018).
- 42 USDA, 2007: Precision Agriculture: NRCS Support for Emerging Technologies.
   43 http://www.nrcs.usda.gov/Internet/FSE\_DOCUMENTS/stelprdb1043474.pdf.,.
- Vaast, P., J.-M. Harmand, B. Rapidel, P. Jagoret, and O. Deheuvels, 2016: Coffee and Cocoa Production
  in Agroforestry—A Climate-Smart Agriculture Model. *Climate Change and Agriculture Worldwide*, Springer Netherlands, Dordrecht, 209–224 http://link.springer.com/10.1007/978-94017-7462-8\_16 (Accessed May 21, 2018).

- Vanbergen, A. J., and the I. P. Initiative, 2013: Threats to an ecosystem service: pressures on
   pollinators. *Front. Ecol. Environ.*, **11**, 251–259, doi:10.1890/120126.
   http://doi.wiley.com/10.1890/120126 (Accessed May 14, 2018).
- VandenBygaart, A. J., 2016: The myth that no-till can mitigate global climate change. *Agric. Ecosyst. Environ.*, 216, 98–99, doi:10.1016/J.AGEE.2015.09.013.
   https://www.sciencedirect.com/science/article/pii/S0167880915300797 (Accessed May 8, 2018).
- Vaughan, D. G., and Coauthors, 2013: Observations: Cryosphere. *Climate Change 2013: The Physical Science Basis. Contribution of Working Group I to the Fifth Assessment Report of the Intergovernmental Panel on Climate Change*, T.F. Stocker et al., Eds., Cambrdige, UK and New
  York, USA, p. 317-.
- Vecchi, G. A., K. L. Swanson, B. J. Soden, J. J. Sirutis, G. A. Vecchi, S. T. Garner, and I. M. Held,
  2008: Climate change. Whither hurricane activity? *Science*, **322**, 687–689,
  doi:10.1126/science.1164396. http://www.ncbi.nlm.nih.gov/pubmed/18974337 (Accessed May
  24, 2018).
- Verstraete, M. M., R. J. Scholes, and M. S. Smith, 2009: Climate and desertification: looking at an old
  problem through new lenses. *Front. Ecol. Environ.*, 7, 421–428, doi:10.1890/080119.
  http://doi.wiley.com/10.1890/080119 (Accessed May 23, 2018).
- Vico, G., and N. A. Brunsell, 2018: Tradeoffs between water requirements and yield stability in annual
   vs. perennial crops. *Adv. Water Resour.*, **112**, 189–202, doi:10.1016/j.advwatres.2017.12.014.
- Vincent, K., and T. Cull, 2014: Using Indicators to Assess Climate Change Vulnerabilities: Are There
   Lessons to Learn for Emerging Loss and Damage Debates? *Geogr. Compass*, 8, 1–12,
   doi:10.1111/gec3.12105. http://doi.wiley.com/10.1111/gec3.12105 (Accessed January 9, 2018).
- Virapongse, A., B. A. Endress, M. P. Gilmore, C. Horn, and C. Romulo, 2017: Ecology, livelihoods,
  and management of the Mauritia flexuosa palm in South America. *Glob. Ecol. Conserv.*, 10, 70–
  92, doi:10.1016/j.gecco.2016.12.005.
- Vohland, K., and B. Barry, 2009: A review of in situ rainwater harvesting (RWH) practices modifying
  landscape functions in African drylands. *Agric. Ecosyst. Environ.*, **131**, 119–127,
  doi:10.1016/j.agee.2009.01.010.
- Wagner, C. E. Van, 1978: Age-class distribution and the forest fire cycle. *Can. J. For. Res.*, 8, 220–
  227, doi:10.1139/x78-034. http://www.nrcresearchpress.com/doi/10.1139/x78-034 (Accessed
  May 26, 2018).
- Wairiu, M., 2017: Land degradation and sustainable land management practices in Pacific Island
   Countries. *Reg. Environ. Chang.*, 17, 1053–1064, doi:10.1007/s10113-016-1041-0.
- Wala, K., A. Y. Woegan, W. Borozi, M. Dourma, A. Atato, K. Batawila, and K. Akpagana, 2012:
  Assessment of vegetation structure and human impacts in the protected area of Aledjo (Togo). *Afr. J. Ecol.*, **50**, 355–366, doi:10.1111/j.1365-2028.2012.01334.x.
- Waldron, A., D. Garrity, Y. Malhi, C. Girardin, D. C. Miller, and N. Seddon, 2017: Agroforestry Can
  Enhance Food Security While Meeting Other Sustainable Development Goals. *Trop. Conserv. Sci.*, 10, 194008291772066, doi:10.1177/1940082917720667.
  http://journals.sagepub.com/doi/10.1177/1940082917720667 (Accessed May 21, 2018).
- Walker, B. H., S. R. Carpenter, J. Rockstrom, A.-S. Crépin, and G. D. Peterson, 2012: Drivers,
  "Slow" Variables, "Fast" Variables, Shocks, and Resilience. *Ecol. Soc.*,
  17, art30, doi:10.5751/ES-05063-170330. http://www.ecologyandsociety.org/vol17/iss3/art30/
  (Accessed May 22, 2018).
- Wandelli, E. V., and P. M. Fearnside, 2015: Secondary vegetation in central Amazonia: Land-use
  history effects on aboveground biomass. *For. Ecol. Manage.*, 347, 140–148,
  doi:10.1016/j.foreco.2015.03.020.
- 48 Wang, J., Z. Xiong, and Y. Kuzyakov, 2016: Biochar stability in soil: meta-analysis of decomposition

1 and priming effects. GCB Bioenergy, 8. 512–523, doi:10.1111/gcbb.12266. 2 http://doi.wiley.com/10.1111/gcbb.12266 (Accessed December 1, 2017). 3 Ward, D., 2005: Do we understand the causes of bush encroachment in African savannas? African J. 4 Range Forage Sci., 22, 101–105, doi:10.2989/10220110509485867. 5 http://www.tandfonline.com/doi/abs/10.2989/10220110509485867 (Accessed May 24, 2018). 6 Warren, A., 2002: Land degradation is contextual. L. Degrad. Dev., 13, 449–459, doi:10.1002/ldr.532. 7 http://doi.wiley.com/10.1002/ldr.532 (Accessed May 16, 2018). 8 Warren, A., and L. Olsson, 2003: Desertification: Loss of Credibility Despite The Evidence. Ann. Arid 9 281-287. Zone. **43**. 10 https://www.researchgate.net/profile/Lennart\_Olsson3/publication/279706824 Desertification 11 Loss\_of\_credibility\_despite\_the\_evidence/links/579f1d3508ae6a2882f5575a/Desertification-Loss-of-credibility-despite-the-evidence.pdf (Accessed April 28, 2018). 12 13 Watkins, A. B., 2005: The Australian drought of 2005. Bull. Aust. Meteorol. Oceanogr. Soc., 18(4), 80-14 87. 15 Watson, R. T., I. R. Noble, B. Bolin, N. H. Ravindranath, D. J. Verardo, and D. J. Dokken, 2000: Land use, land-use change, and forestry. R.T. Watson, I.R. Noble, B. Bolin, N.H. Ravindranath, D.J. 16 17 Verardo, and D.J. Dokken, Eds. Cambridge University Press, Cambridge, UK, 370 pp. 18 http://98.131.92.124/sites/default/files/2000 Watson IPCC.pdf (Accessed May 16, 2018). 19 Webb, N. P., N. A. Marshall, L. C. Stringer, M. S. Reed, A. Chappell, and J. E. Herrick, 2017: Land 20 degradation and climate change: building climate resilience in agriculture. Front. Ecol. Environ., 21 15, 450–459, doi:10.1002/fee.1530. http://doi.wiley.com/10.1002/fee.1530 (Accessed December 22 20, 2017). 23 Weinzierl, T., J. Wehberg, J. Böhner, and O. Conrad, 2016: Spatial Assessment of Land Degradation 24 Risk for the Okavango River Catchment, Southern Africa. L. Degrad. Dev., 27, 281-294, 25 doi:10.1002/ldr.2426. 26 Weng, Z., and Coauthors, 2017: Biochar built soil carbon over a decade by stabilizing rhizodeposits. 27 371-376. Nat. Clim. Chang.. 7. 28 doi:10.1038/nclimate3276.http://www.nature.com/nclimate/journal/v7/n5/abs/nclimate3276.html 29 #supplementary-information. http://dx.doi.org/10.1038/nclimate3276. 30 Weng, Z. (Han), L. Van Zwieten, B. P. Singh, E. Tavakkoli, S. Kimber, S. Morris, L. M. Macdonald, 31 and A. Cowie, 2018: The accumulation of rhizodeposits in organo-mineral fractions promoted 32 biochar-induced negative priming of native soil organic carbon in Ferralsol. Soil Biol. Biochem., 33 118, 91–96, doi:10.1016/j.soilbio.2017.12.008. 34 Weng, Z. H., L. Van Zwieten, B. P. Singh, S. Kimber, S. Morris, A. Cowie, and L. M. Macdonald, 35 2015: Plant-biochar interactions drive the negative priming of soil organic carbon in an annual 36 ryegrass field system. Soil Biol. Biochem., 90, 111-121, doi:10.1016/j.soilbio.2015.08.005. 37 Wentworth, J., 2017: Urban Green Infrastructure and Ecosystem Services. London, UK, 24 pp. 38 https://researchbriefings.parliament.uk/ResearchBriefing/Summary/POST-PB-0026. 39 van der Werf, G. R., and Coauthors, 2017: Global fire emissions estimates during 1997-2016. Earth Syst. Sci. Data, 9, 697–720, doi:10.5194/essd-9-697-2017. 40 41 Werner, F., R. Taverna, P. Hofer, E. Thürig, and E. Kaufmann, 2010: National and global greenhouse 42 gas dynamics of different forest management and wood use scenarios: a model-based assessment. 43 Environ. Sci. Policy. 13. 72-85, doi:10.1016/J.ENVSCI.2009.10.004. 44 https://www.sciencedirect.com/science/article/pii/S1462901109001622 (Accessed May 26, 45 2018). 46 Wessels, K., S. Prince, P. Frost, and D. van Zyl, 2004: Assessing the effects of human-induced land 47 degradation in the former homelands of northern South Africa with a 1 km AVHRR NDVI time-48 series. Remote Sens. Environ., 91. 47-67, doi:10.1016/J.RSE.2004.02.005.

https://www.sciencedirect.com/science/article/pii/S0034425704000653 (Accessed May 25, 1 2 2018). 3 Wessels, K. J., S. D. Prince, J. Malherbe, J. Small, P. E. Frost, and D. VanZyl, 2007: Can human-4 induced land degradation be distinguished from the effects of rainfall variability? A case study in 5 South Africa. J. Arid Environ., 68, 271–297, doi:10.1016/j.jaridenv.2006.05.015. http://www.sciencedirect.com/science/article/pii/S014019630600190X (Accessed October 19, 6 7 2017). 8 Whish-Wilson, P., 2002: The Aral Sea environmental health crisis. J. Rural Remote Environ. Heal., 1, 9 29-34. http://jrtph.jcu.edu.au/vol/v01whish.pdf (Accessed January 9, 2018). 10 White, J. W., G. Hoogenboom, B. A. Kimball, and G. W. Wall, 2011: Methodologies for simulating impacts of climate change on crop production. F. Crop. Res., 124, 357-368, 11 12 doi:10.1016/J.FCR.2011.07.001. 13 https://www.sciencedirect.com/science/article/pii/S0378429011002395 (Accessed May 31, 2018). 14 Wicke, B., E. Smeets, V. Dornburg, B. Vashev, T. Gaiser, W. Turkenburg, and A. Faaij, 2011: The 15 global technical and economic potential of bioenergy from salt-affected soils. *Energy Environ*. 16 *Sci.*, **4**, 2669, doi:10.1039/c1ee01029h. 17 18 Van Wilgen, B. W., N. Govender, H. C. Biggs, D. Ntsala, and X. N. Funda, 2004: Response of Savanna Fire Regimes to Changing Fire-Management Policies in a Large African National Park. Conserv. 19 20 Biol.. 18. 1533-1540. doi:10.1111/j.1523-1739.2004.00362.x. http://doi.wiley.com/10.1111/j.1523-1739.2004.00362.x (Accessed May 8, 2018). 21 22 WOCAT, WOCAT (World overview of conservation approaches and technologies). Glossary,. 23 Wong, P. P., I. J. Losada, J. P. Gattuso, J. Hinkel, A. Khattabi, K. L. McInnes, Y. Saito, and A. 24 Sallenger, 2014: Coastal systems and low-lying areas. Climate Change 2014: Impacts, 25 Adaptation, and Vulnerability, C.B. Field et al., Eds., Cambridge University Press, Cambridge 26 and New York, 361-409. 27 Woolf, D., J. E. Amonette, F. A. Street-Perrott, J. Lehmann, and S. Joseph, 2010: Sustainable biochar 28 to mitigate global climate change. Nat. Commun., 1, 56. 29 World Bank, 2016: The Role of Green Infrastructure Solutions in Urban Flood Risk Management. 30 Washington DC. USA. 18 pp. http://documents.worldbank.org/curated/en/841391474028584058/text/108291-WP-P156654-31 32 PUBLIC-ABSTRACT-SENT-WBUFCOPKnowledgeNoteGreenInfrastructureSolutions.txt. 33 Wu, H., and Coauthors, 2017: The interactions of composting and biochar and their implications for 34 soil amendment and pollution remediation: a review. Crit. Rev. Biotechnol., 37, 754-764, 35 doi:10.1080/07388551.2016.1232696. https://doi.org/10.1080/07388551.2016.1232696. Wu, J., J. Xiong, C. Hu, Y. Shi, K. Wang, and D. Zhang, 2015: Temperature sensitivity of soil bacterial 36 37 community along contrasting warming gradient. Appl. Soil Ecol., 94, 40-48, doi:10.1016/J.APSOIL.2015.04.018. 38 39 https://www.sciencedirect.com/science/article/pii/S0929139315300044 (Accessed May 2, 2018). 40 Wu, Z., P. Dijkstra, G. W. Koch, J. Peñuelas, and B. A. Hungate, 2011: Responses of terrestrial 41 ecosystems to temperature and precipitation change: a meta-analysis of experimental manipulation. Glob. Chang. Biol., 17, 927-942, doi:10.1111/j.1365-2486.2010.02302.x. 42 43 http://doi.wiley.com/10.1111/j.1365-2486.2010.02302.x (Accessed May 23, 2018). 44 Xinying, Z., L. Xiaoqiang, J. Dodson, Z. Keliang, P. Atahan, S. Nan, and Y. Qing, 2012: Land degradation during the Bronze Age in Hexi Corridor (Gansu, China). Quat. Int., 254, 42-48, 45 46 doi:10.1016/J.QUAINT.2011.06.046. https://www.sciencedirect.com/science/article/pii/S1040618211003740 (Accessed May 24, 47 2018). 48

- 1 Xu, Z., C. E. Smyth, T. C. Lemprière, G. J. Rampley, and W. A. Kurz, 2018: Climate change mitigation 2 strategies in the forest sector: biophysical impacts and economic implications in British Columbia, 3 Canada. Mitig. Adapt. Strateg. Glob. Chang., 23, 257-290, doi:10.1007/s11027-016-9735-7. http://link.springer.com/10.1007/s11027-016-9735-7 (Accessed May 26, 2018). 4
- 5 Yang, M., F. E. Nelson, N. I. Shiklomanov, D. Guo, and G. Wan, 2010: Permafrost degradation and its 6 environmental effects on the Tibetan Plateau: A review of recent research. Earth-Science Rev., 7 103. 31-44. doi:10.1016/J.EARSCIREV.2010.07.002. 8 https://www.sciencedirect.com/science/article/pii/S0012825210000826 (Accessed May 23, 9 2018).
- 10 Yates, M. L., G. Le Cozannet, M. Garcin, E. Salaï, and P. Walker, 2013: Multidecadal Atoll Shoreline Change on Manihi and Manuae, French Polynesia. J. Coast. Res., 289, 870-882, 11 12 doi:10.2112/JCOASTRES-D-12-00129.1. 13

http://www.bioone.org/doi/abs/10.2112/JCOASTRES-D-12-00129.1 (Accessed May 31, 2018).

- 14 Yengoh, G. T., D. Dent, L. Olsson, A. Tengberg, and C. J. Tucker, 2015: Use of the normalized 15 difference vegetation index (NDVI) to assess land degradation at multiple scales : current status, future trends, and practical considerations. Springer, Heidelberg, New York, Dordrecht, London, 16 17 110 pp.
- 18 Yigini, Y., and P. Panagos, 2016: Assessment of soil organic carbon stocks under future climate and 19 land cover changes in Europe. Sci. Total Environ., 557-558, 838-850, 20 doi:10.1016/j.scitotenv.2016.03.085.
- 21 Young, E., D. Muir, A. Dawson, and S. Dawson, 2014: Community driven coastal management: An example of the implementation of a coastal defence bund on South Uist, Scottish Outer Hebrides. 22 23 Ocean Coast. Manag., 94, 30–37, doi:10.1016/j.ocecoaman.2014.01.001.
- 24 Yu, Z., J. Loisel, D. P. Brosseau, D. W. Beilman, and S. J. Hunt, 2010: Global peatland dynamics since 25 the Last Glacial Maximum. Geophys. Res. Lett., 37, 1-5, doi:10.1029/2010GL043584.
- 26 Yu, Z. C., 2012: Northern peatland carbon stocks and dynamics: A review. Biogeosciences, 9, 4071-27 4085, doi:10.5194/bg-9-4071-2012.
- 28 Zabel, F., B. Putzenlechner, and W. Mauser, 2014: Global Agricultural Land Resources - A High 29 Resolution Suitability Evaluation and Its Perspectives until 2100 under Climate Change 30 PLoS Conditions. One. 9. e107522, doi:10.1371/journal.pone.0107522. 31 http://dx.plos.org/10.1371/journal.pone.0107522 (Accessed May 22, 2018).
- 32 Zedler, J. B., 2000: Progress in wetland restoration ecology. Trends Ecol. Evol., 15, 402-407, 33 doi:10.1016/S0169-5347(00)01959-5. 34 https://www.sciencedirect.com/science/article/pii/S0169534700019595 (Accessed May 24, 35 2018).
- 36 Zemp, D. C., C.-F. Schleussner, H. M. J. Barbosa, and A. Rammig, 2017: Deforestation effects on 37 Amazon forest resilience. Geophys. Res. Lett., 44, 6182-6190, doi:10.1002/2017GL072955. 38 http://doi.wiley.com/10.1002/2017GL072955 (Accessed October 20, 2017).
- 39 Zhang, L., and Coauthors, 2017a: Quantifying the impacts of agricultural management and climate 40 change on soil organic carbon changes in the uplands of Eastern China. Soil Tillage Res., 174, 81-41 doi:10.1016/J.STILL.2017.06.005. 91.
- 42 https://www.sciencedirect.com/science/article/pii/S0167198717301241 (Accessed May 27, 2018). 43
- 44 -, and Coauthors, 2017b: Soil & Tillage Research Quantifying the impacts of agricultural 45 management and climate change on soil organic carbon changes in the uplands of Eastern China. Soil Tillage Res., 174, 81–91, doi:10.1016/j.still.2017.06.005. 46
- 47 Zhang, X. C., and M. A. Nearing, 2005: Impact of climate change on soil erosion, runoff, and wheat productivity in central Oklahoma. CATENA, 61, 185–195, doi:10.1016/J.CATENA.2005.03.009. 48 49 https://www.sciencedirect.com/science/article/pii/S0341816205000494 (Accessed May 23,

1	2018).
1	2010).

- Zimmerer, K. S., 1993: Soil Erosion and Social (Dis)Courses in Cochabamba, Bolivia: Perceiving the
   Nature of Environmental Degradation. *Econ. Geogr.*, 69, 312, doi:10.2307/143453.
   https://www.jstor.org/stable/143453?origin=crossref (Accessed April 28, 2018).
- Zölch, T., J. Maderspacher, C. Wamsler, and S. Pauleit, 2016: Using green infrastructure for urban
   climate-proofing: An evaluation of heat mitigation measures at the micro-scale. *Urban For. Urban Green.*, 20, 305–316, doi:10.1016/J.UFUG.2016.09.011.
- 8 https://www.sciencedirect.com/science/article/pii/S1618866716301686 (Accessed May 17,
- 9 2018).